



TRANSITION TABLE – Alexandrina Council



	_	_			
Current Development Plan Zone	Current Development Plan Policy Area	Current Development Plan Precinct	Consultation November 2019 Code Proposal	2020 Code Proposal	Planning & Design Code Subzone
Airport	Commercial Airpark Policy Area 1		Infrastructure (Airfield)	Infrastructure (Airfield)	
Airport	Residential Airpark Policy Area 2		Infrastructure (Airfield)	Infrastructure (Airfield)	Residential Aviation Estate
Airport			Infrastructure (Airfield)	Infrastructure (Airfield)	
Caravan and Tourist Park			Caravan and Tourist Park	Caravan and Tourist Park	
Coastal Conservation			Conservation	Conservation	
Coastal Settlement			Rural Shack Settlement	Rural Shack Settlement	
Conservation			Conservation	Conservation	
Deferred Urban			Deferred Urban	Deferred Urban	
District Centre	Goolwa Centre Policy Area	Bulky Goods	Suburban Employment	Employment	
District Centre	Goolwa Centre Policy Area	Civic Focus	Community Facilities	Recreation	
District Centre	Goolwa Centre Policy Area	Goolwa Village	Township Activity Centre	Township Activity Centre	
District Centre	Goolwa Centre Policy Area	Main Street	Township Main Street	Township Main Street	
District Centre	Strathalbyn Centre Policy Area	Angas River and Soldiers Memorial Garden	Community Facilities	Open Space	
District Centre	Strathalbyn Centre Policy Area	Dawson Street	Township Main Street	Township Main Street	
District Centre	Strathalbyn Centre Policy Area	High Street	Township Main Street	Township Main Street	
District Centre	Strathalbyn Centre Policy Area	High Street South	Township Main Street	Township Main Street	
District Centre	Strathalbyn Centre Policy Area	South Terrace	Township Activity Centre	Township Activity Centre	
Industry	Strathalbyn Enterprise Policy Area 5	30dtil Tellace	Suburban Employment	Employment	
Industry	Strathalbyli Effer prise Policy Area 5		Employment	Strategic Employment	
Light Industry			Suburban Employment	Employment	
Light maustry	Goolwa Wharf and Surrounds Policy		Infrastructure (Ferry and Marina	Infrastructure (Ferry and Marina	
Open Space	Area 30		Facilities)	Facilities)	
Open Space	Strathalbyn Recreation and Community		Community Facilities	Recreation	
	Stratilalby in Recreation and Community		•		
Open Space	Flood	Langharna Craak	Open Space Rural	Open Space	
Primary Production	Flood	Langhorne Creek		Rural Horticulture	
Primary Production	Flood	Wind Farms	Rural	Rural	
Primary Production	Hindmarsh Island Rural	Hindmarsh Island North	Rural	Rural	
Primary Production	Hindmarsh Island Rural	Hindmarsh Island South	Rural	Rural	
Primary Production	Mount Lofty Ranges	Currency Creek	Rural	Rural	
Primary Production	Mount Lofty Ranges	Horticulture	Rural Horticulture	Rural Horticulture	
Primary Production	Mount Lofty Ranges	Landscape	Peri-Urban	Adelaide Country	
Primary Production	Mount Lofty Ranges	Wind Farms	Rural	Rural	
Primary Production	Mount Lofty Ranges		Rural	Rural	
Primary Production	Port Elliot West Community		Community Facilities	Community Facilities	
Primary Production	Port Elliot West Rural		RuralLiving	Rural Living	
Residential	Goolwa Central		General Neighbourhood	Neighbourhood	
Residential	Goolwa Historic		Housing Diversity Neighbourhood	Established Neighbourhood	
Residential	Goolwa North		General Neighbourhood	Neighbourhood	
Residential	Hindmarsh Island North		Residential Neighbourhood	Rural Neighbourhood	
Residential	Hindmarsh Island West	<u> </u>	Suburban Neighbourhood	Neighbourhood	



TRANSITION TABLE – Alexandrina Council



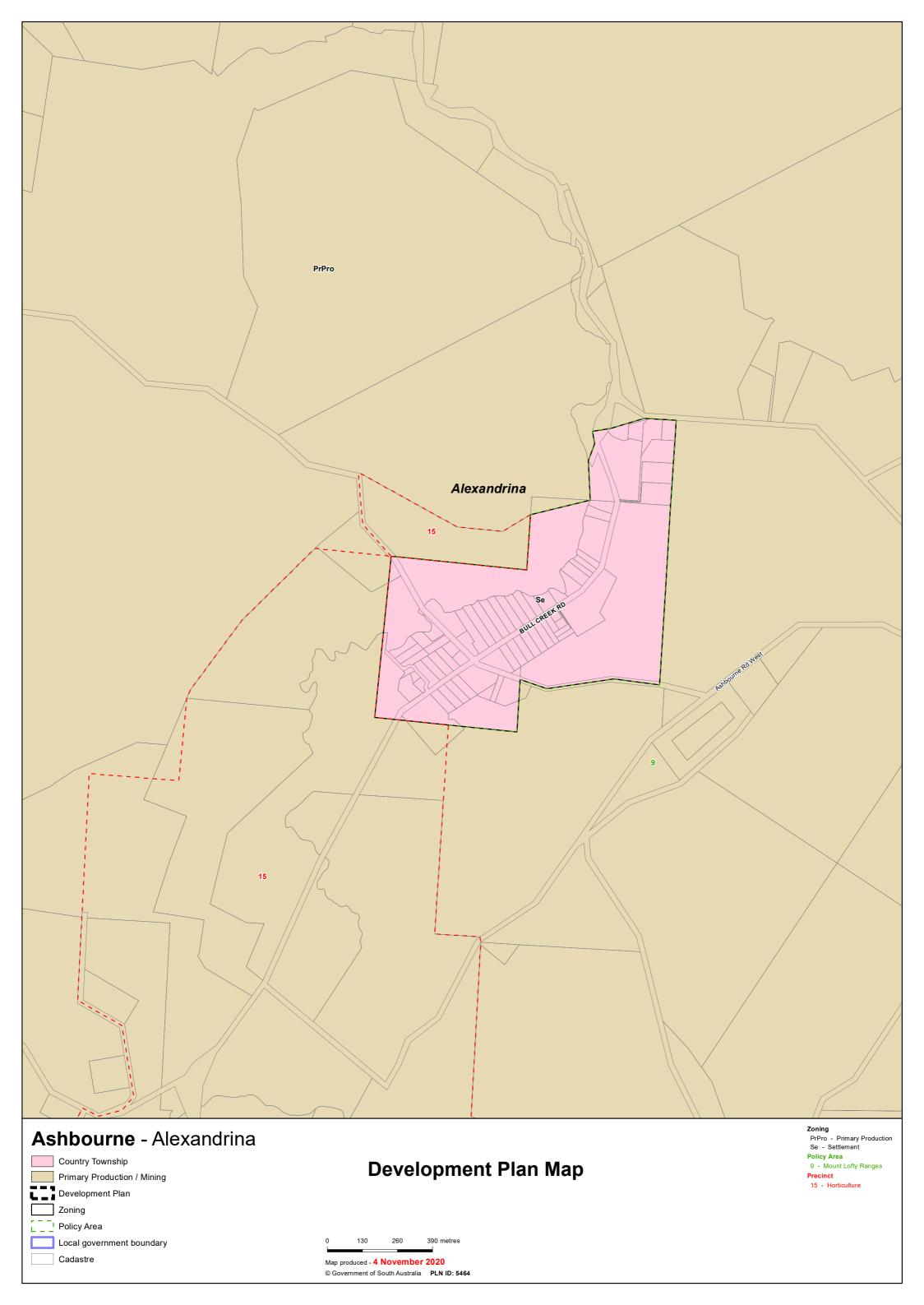
					COT II IIISSICIA						
Current Development Plan Zone	Current Development Plan Policy Area	Current Development Plan Precinct	Consultation November 2019 Code Proposal	Consultation November 2020 Code Proposal	Planning & Design Code Subzone						
						Residential	Home Industry		Home Industry	Home Industry	
						Residential	Marina		General Neighbourhood	Waterfront Neighbourhood	
Residential	Milang		Suburban Neighbourhood	Neighbourhood							
Residential	Mount Compass		Suburban Neighbourhood	Neighbourhood							
Residential	Mount Compass Golf Course		Suburban Neighbourhood	Recreation							
Residential	Port Elliot Drive In		General Neighbourhood	Neighbourhood							
Residential	Port Elliot Historic		Suburban Neighbourhood	Established Neighbourhood							
Residential	Port Elliot West		Suburban Neighbourhood	Neighbourhood							
Residential	Southern	Boomer Beach	General Neighbourhood	Neighbourhood							
Residential	Southern	Chiton Rocks	General Neighbourhood	Neighbourhood							
Residential	Southern	Goolwa Beach	General Neighbourhood	Neighbourhood							
Residential	Southern	Middleton	General Neighbourhood	Neighbourhood							
Residential	Southern	Port Elliot Residential	General Neighbourhood	Neighbourhood							
Residential	Southern	South Lakes	General Neighbourhood	Neighbourhood							
Residential	Southern	Surfer's Beach	General Neighbourhood	Neighbourhood							
Residential	Strathalbyn North		Suburban Neighbourhood	Hills Neighbourhood							
Residential	Strathalbyn Residential	Historic Strathalbyn Central	Suburban Neighbourhood	Established Neighbourhood							
Residential	Strathalbyn Residential	Historic Strathalbyn Northern	Suburban Neighbourhood	Established Neighbourhood							
Residential	Strathalbyn Residential	Historic Strathalbyn Western	Suburban Neighbourhood	Established Neighbourhood							
Residential	Strathalbyn Residential	·	General Neighbourhood	General Neighbourhood							
Residential	Strathalbyn Southwest		Suburban Neighbourhood	Master Planned Neighbourhood							
Residential			General Neighbourhood	General Neighbourhood							
Residential Park			Residential Park	Residential Park							
Rural Living	Currency Creek Rural Living		Rural Living	Rural Living							
Rural Living	Hindmarsh Island Central		Rural Living	Rural Living							
Rural Living	Hindmarsh Island West		Rural Living	Rural Living							
Rural Living		Agistment	Rural Living	Rural Living	Intensive Horse Establishments						
Rural Living		Burnside North	Rural Living	Rural Living							
Rural Living		Burnside South	Rural Living	Rural Living							
Rural Living		Clayton	Rural Living	Rural Living							
Rural Living		Finniss	Rural Living	Rural Living							
		Goolwa East, Middleton and		Rural Living							
Rural Living		Mount Compass	Rural Living								
Rural Living		Highland Valley	Rural Living	Rural Living							
Rural Living		Milang Rural Living	Rural Living	Rural Living							
		Port Elliot North and Goolwa		Rural Living							
RuralLiving		Central	Rural Living								
Rural Living		Port Elliot South	Rural Living	Rural Living							
Rural Living		Strathalbyn	Rural Living	Rural Living	1						

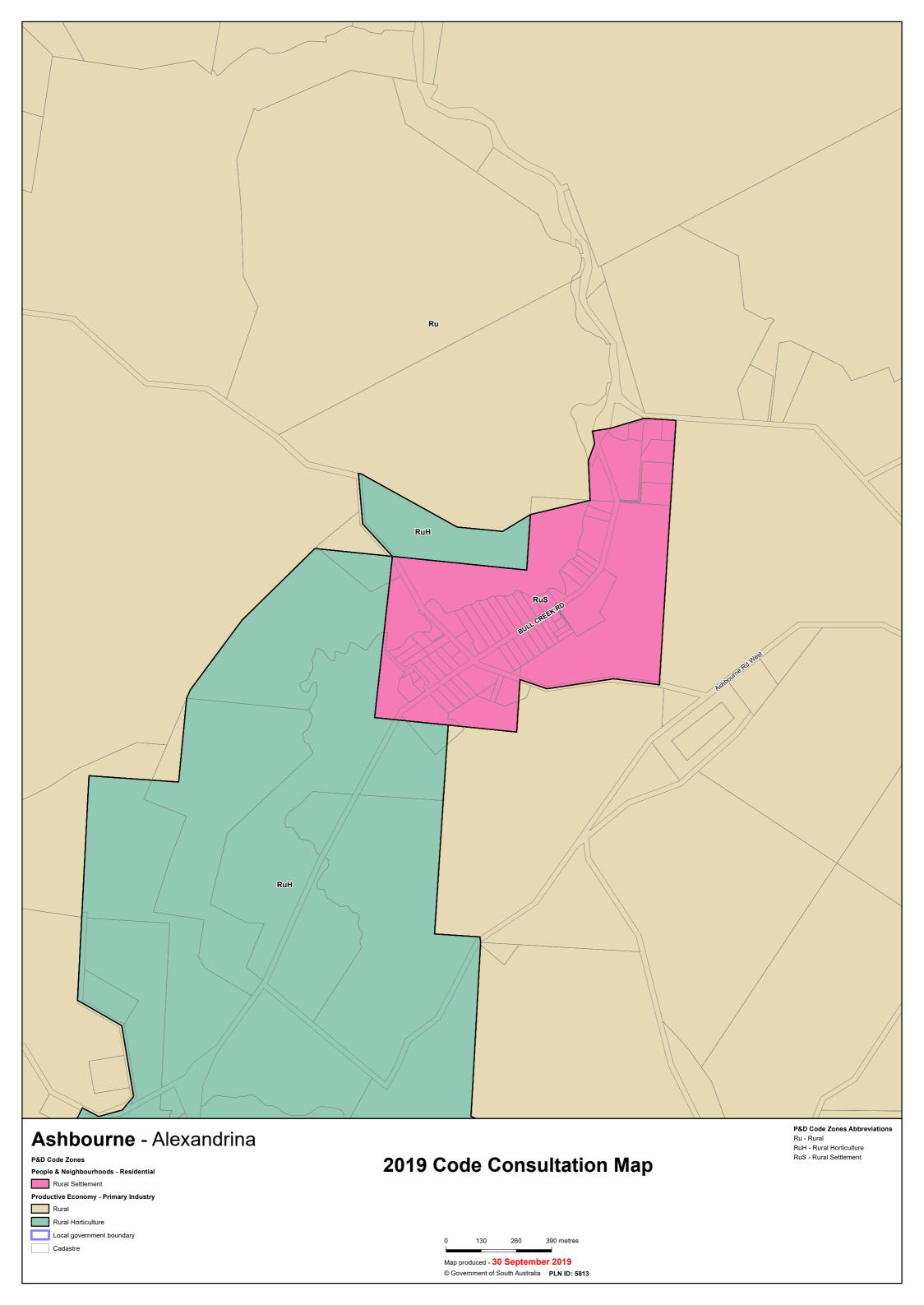


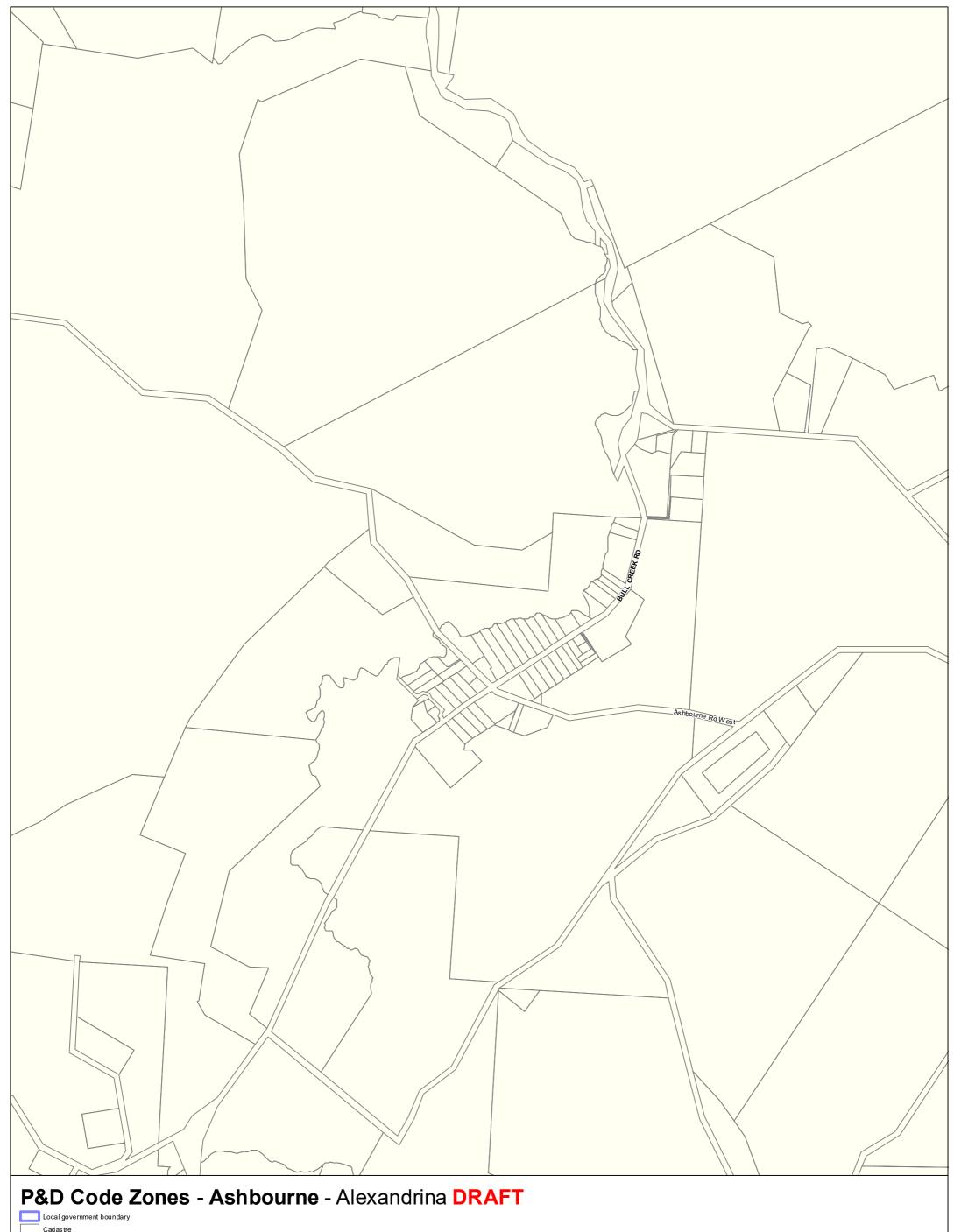
TRANSITION TABLE – Alexandrina Council



Current Development Plan Zone	Current Development Plan Policy Area	Current Development Plan Precinct	Consultation November 2019 Code Proposal	Consultation November 2020 Code Proposal	Planning & Design Code Subzone
Rural Living		Willyaroo North	Rural Living	Rural Living	
Rural Living		Willyaroo South	Rural Living	Rural Living	
Rural Living			Rural Living	Rural Living	
Settlement			Rural Settlement	Rural Settlement	
Tourist Accommodation	Goolwa Little Scotland Policy Area 30		Tourism Development	Tourism Development	
Tourist Accommodation		Goolwa South Precinct 39	Tourism Development	Tourism Development	
Tourist Accommodation		Port Elliot Tourist Accommodation Precinct 40	Tourism Development	Tourism Development	
Tourist Accommodation			General Neighbourhood	Tourism Development	
Town Centre		Milang	Township Activity Centre	Township Activity Centre	
Town Centre		Mount Compass	Township Main Street	Township Main Street	
Town Centre		Port Elliot Main Street	Township Main Street	Township Main Street	
Town Centre			Township Activity Centre	Township Activity Centre	
Water Protection			Rural	Rural	
Watershed Protection (Mount Lofty				Adelaide Country	
Ranges)		Watershed Area 1	Peri-Urban		
Watershed Protection (Mount Lofty				Adelaide Country	
Ranges)			Peri-Urban		







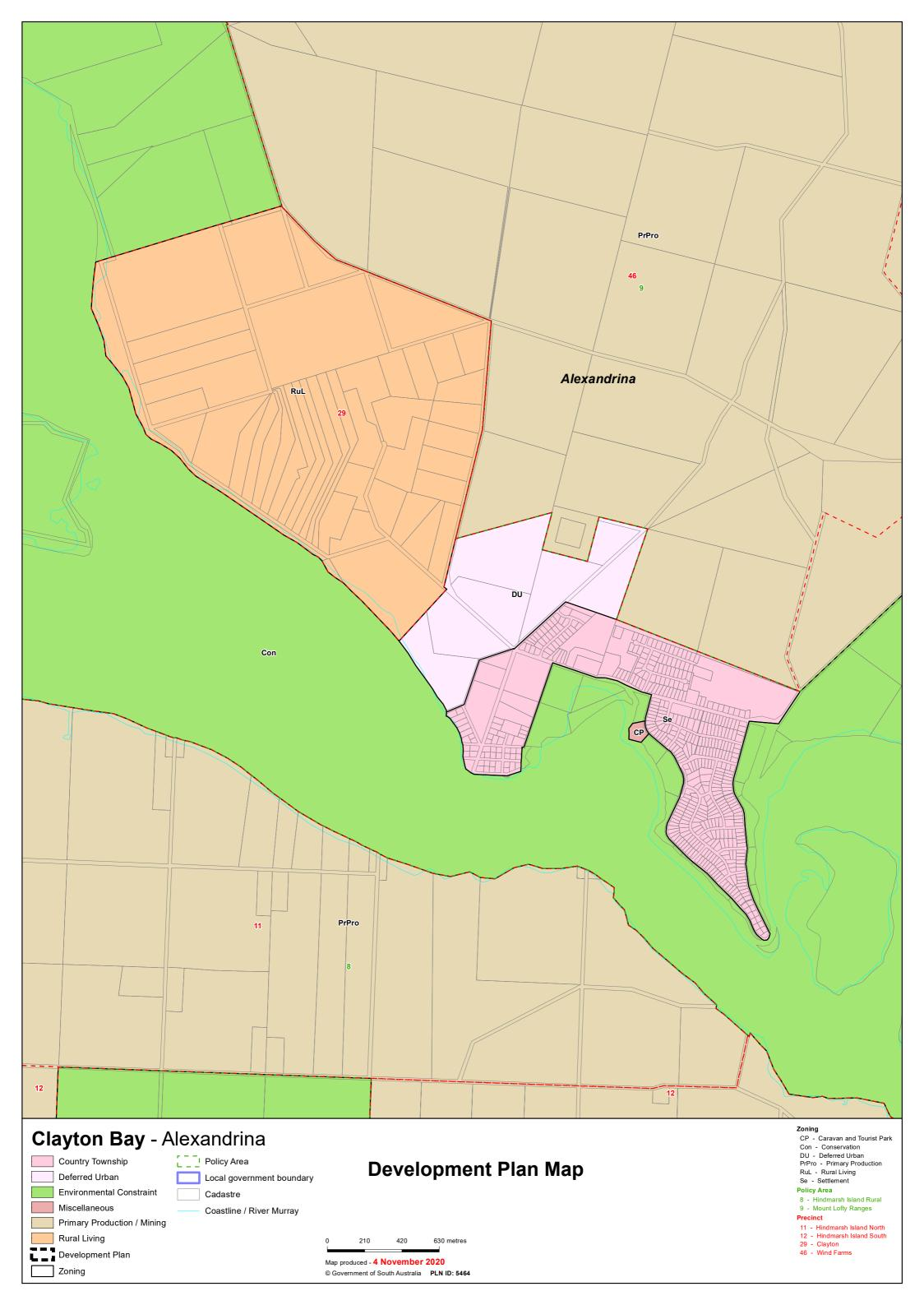
Cadastre

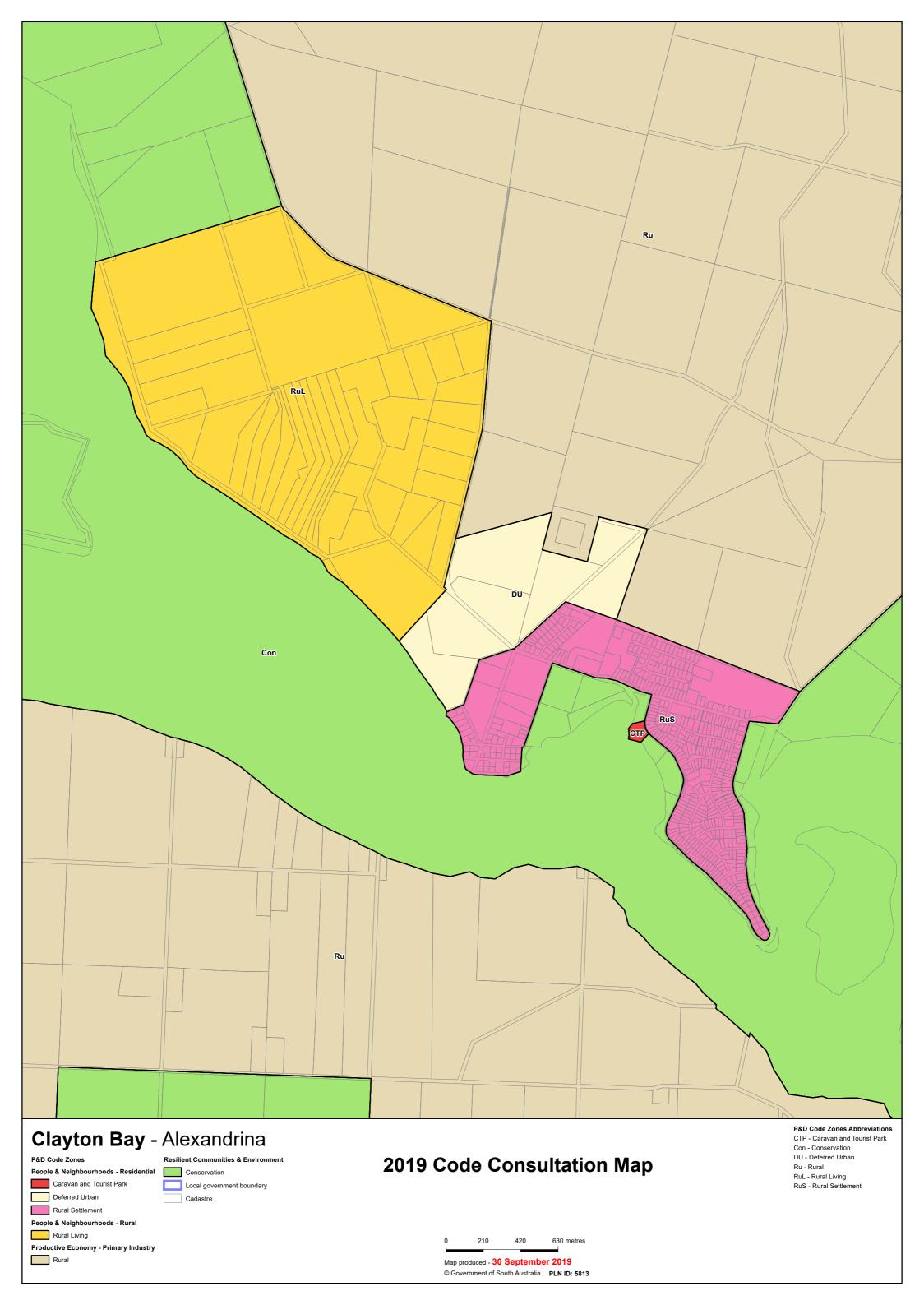
2020 Updated Code Consultation Map

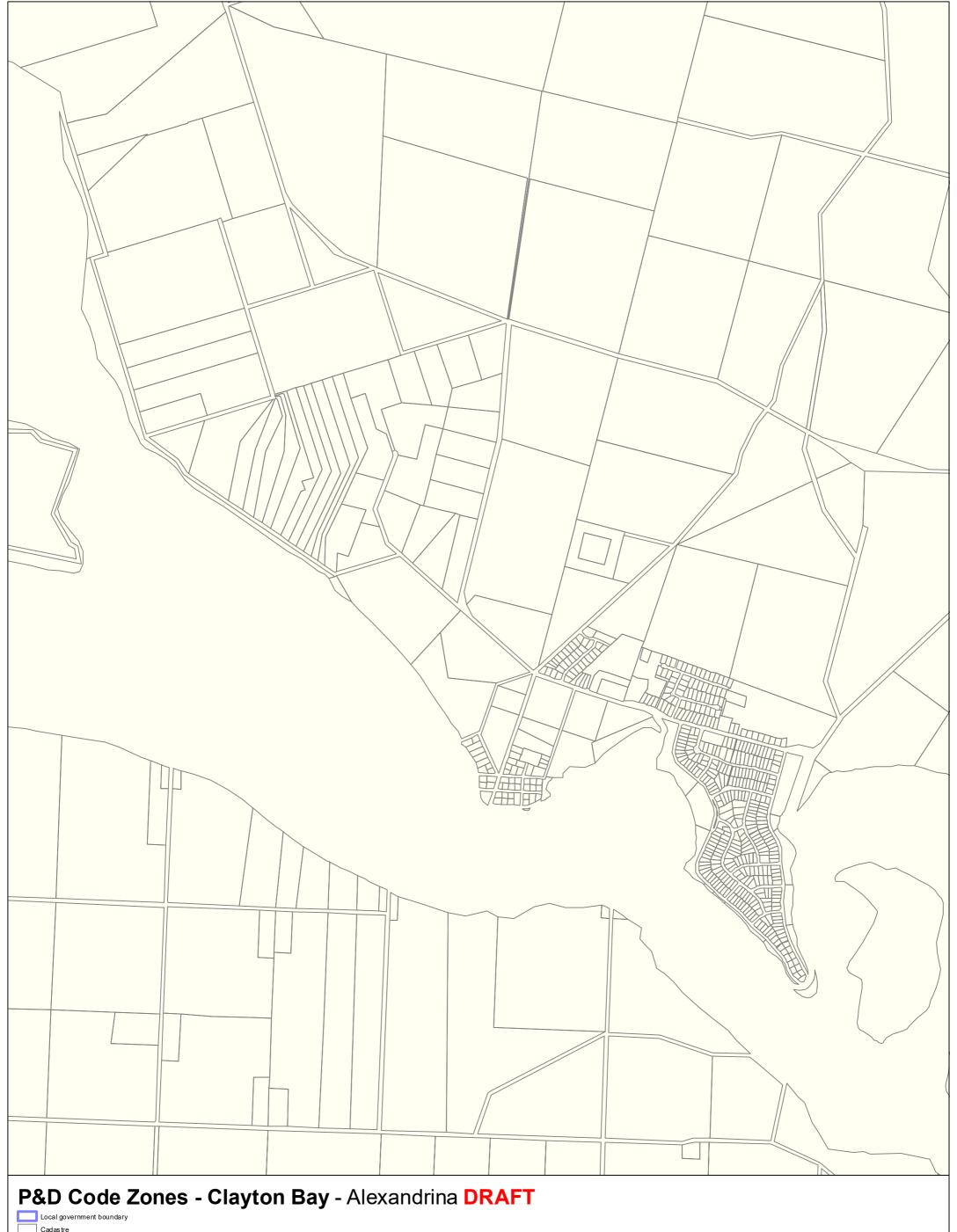
0 130 260 390 metres

Map produced by AGD Planning and
Land Use Services. Compiled 4 November 2020

© Government of South Australia PLN ID: 5813







Cadastre

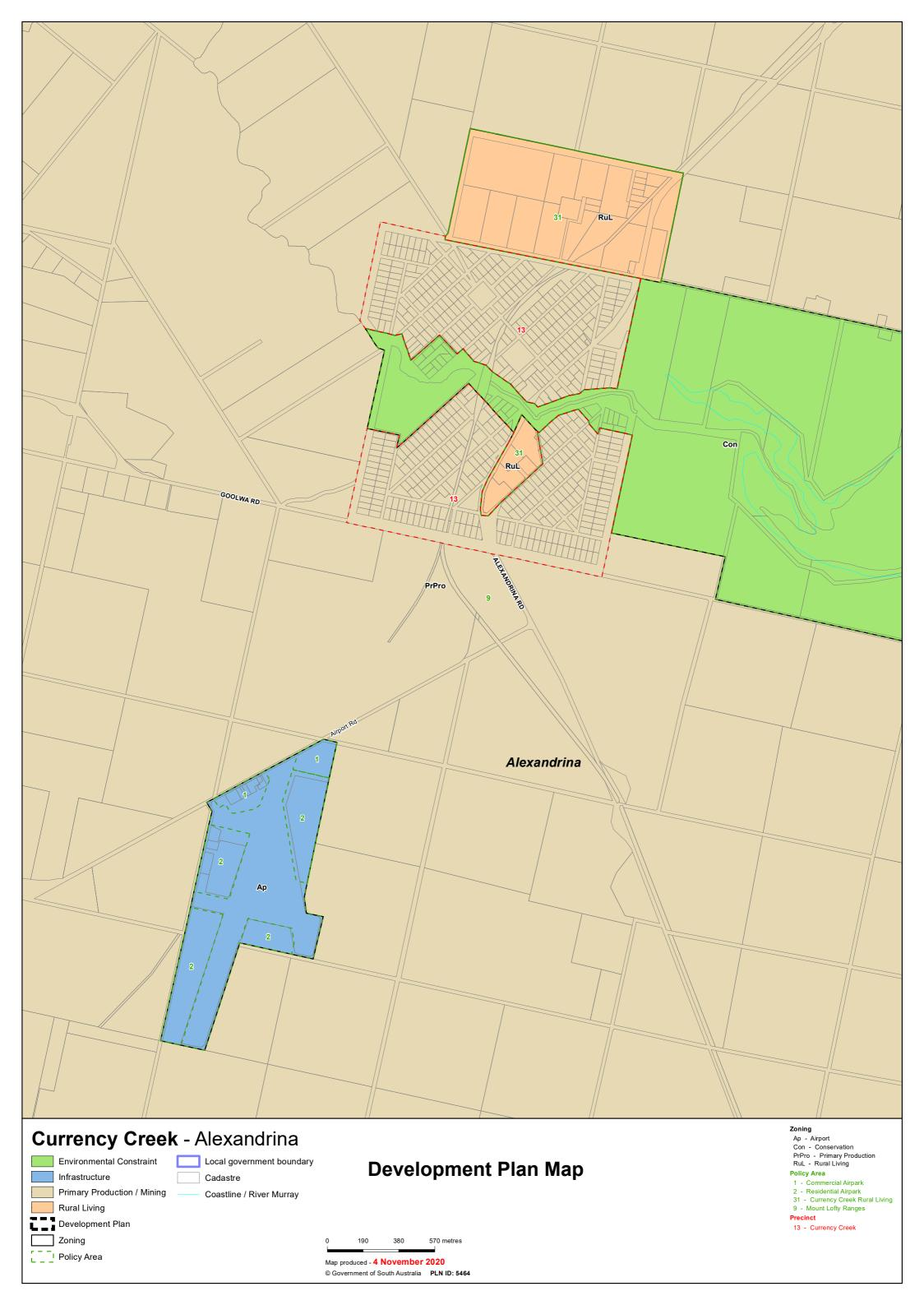
Cadastre

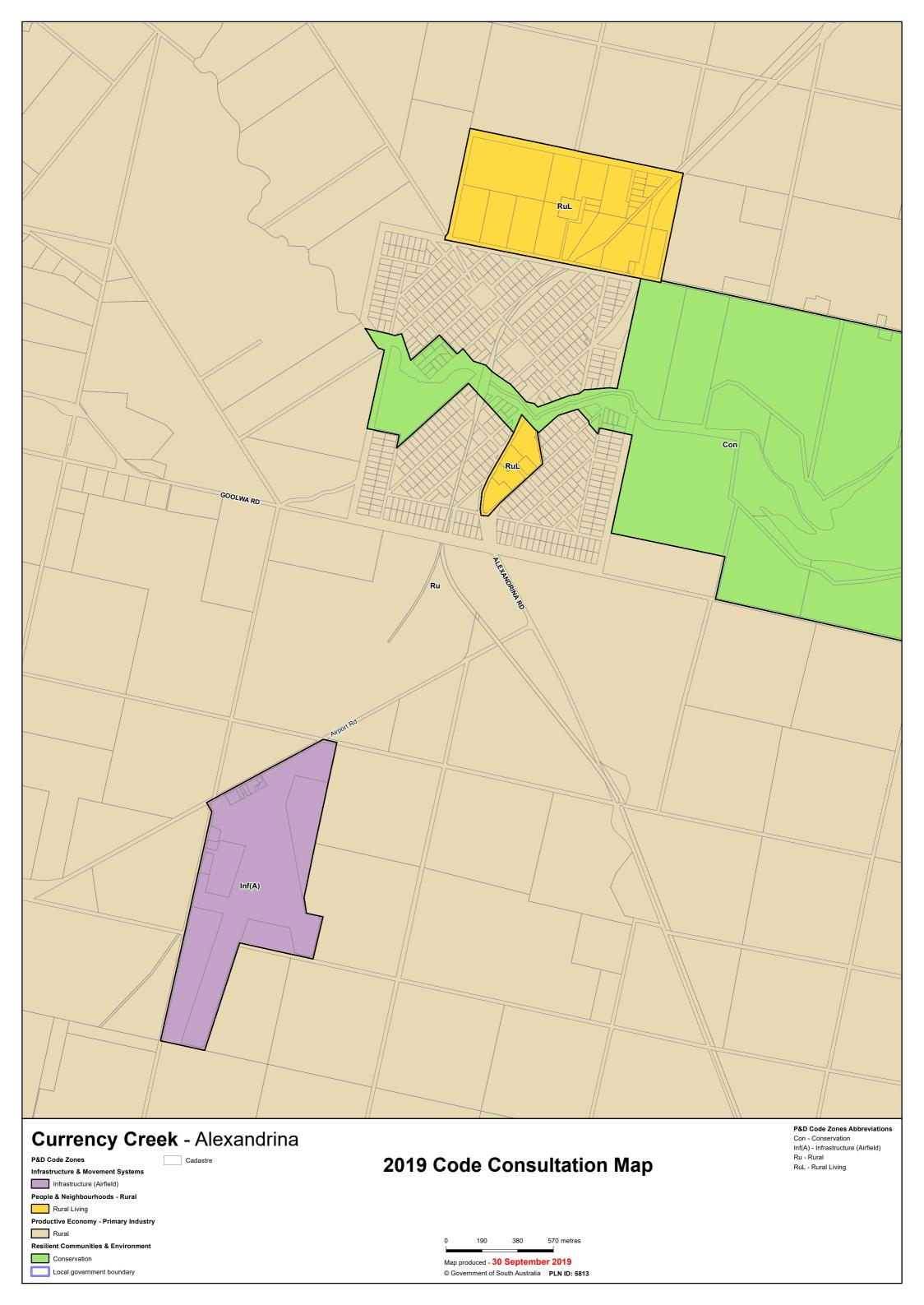
2020 Updated Code Consultation Map

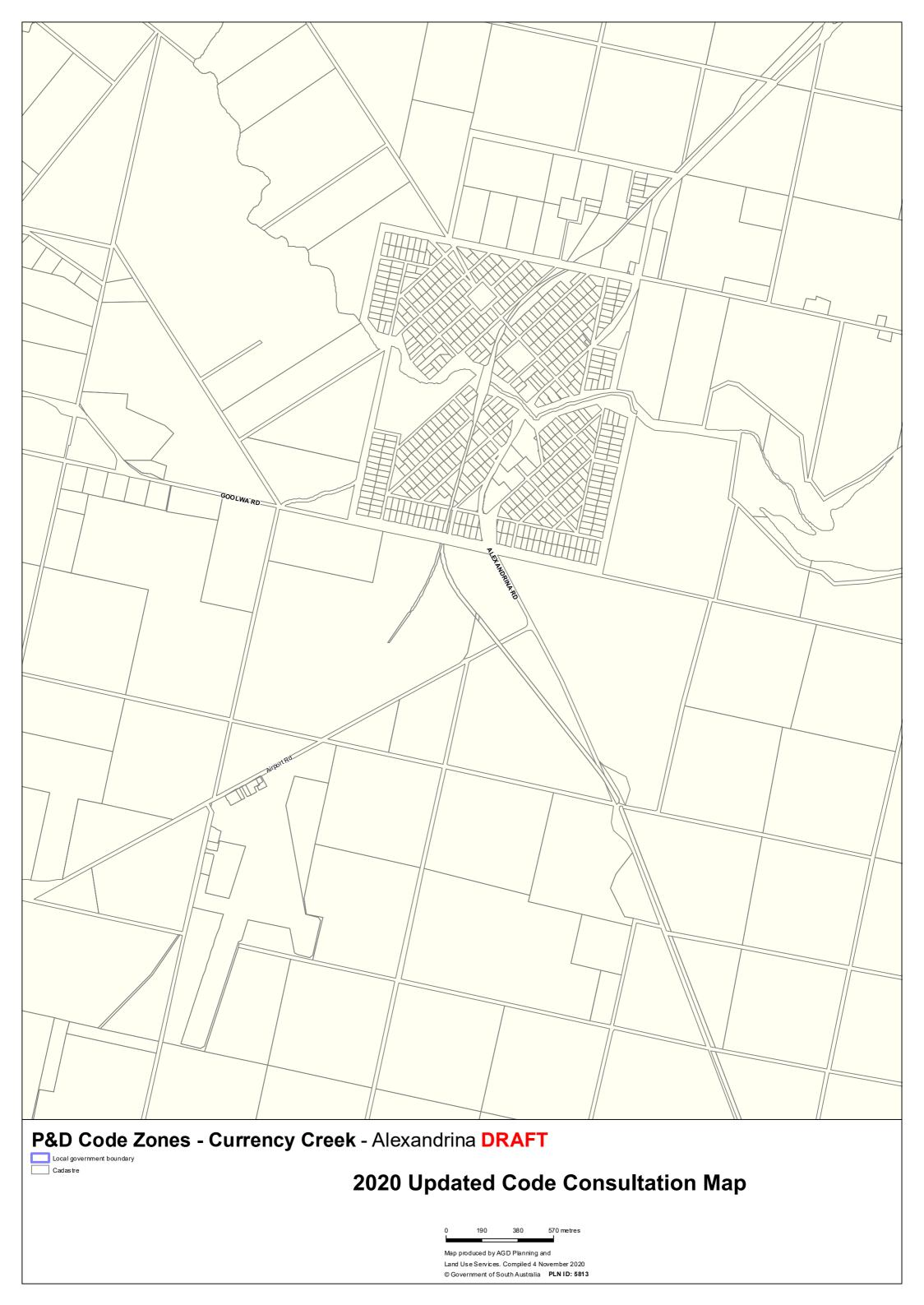
0 200 400 600 metres

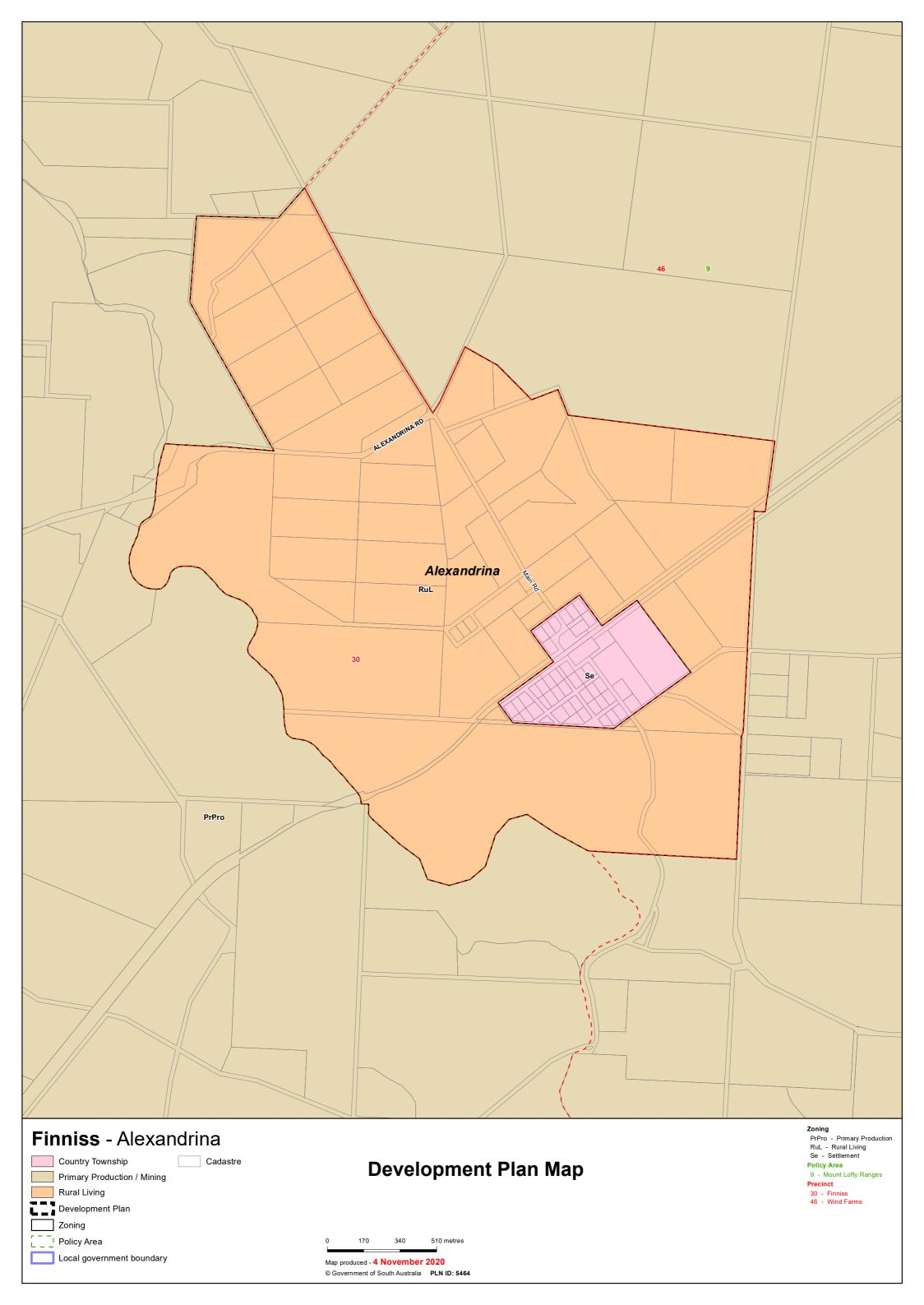
Map produced by AGD Planning and
Land Use Services. Compiled 4 November 2020

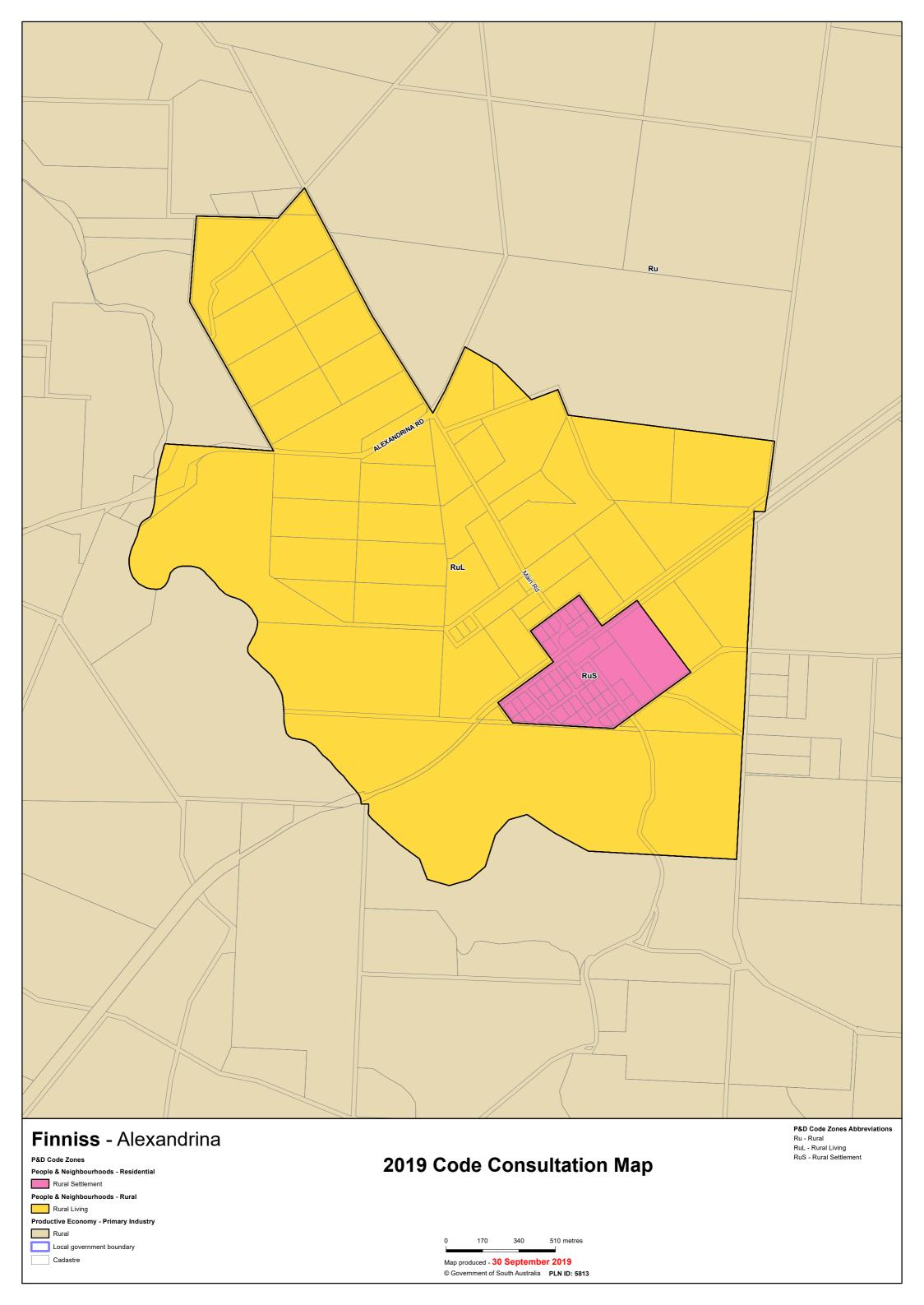
© Government of South Australia PLN ID: 5813

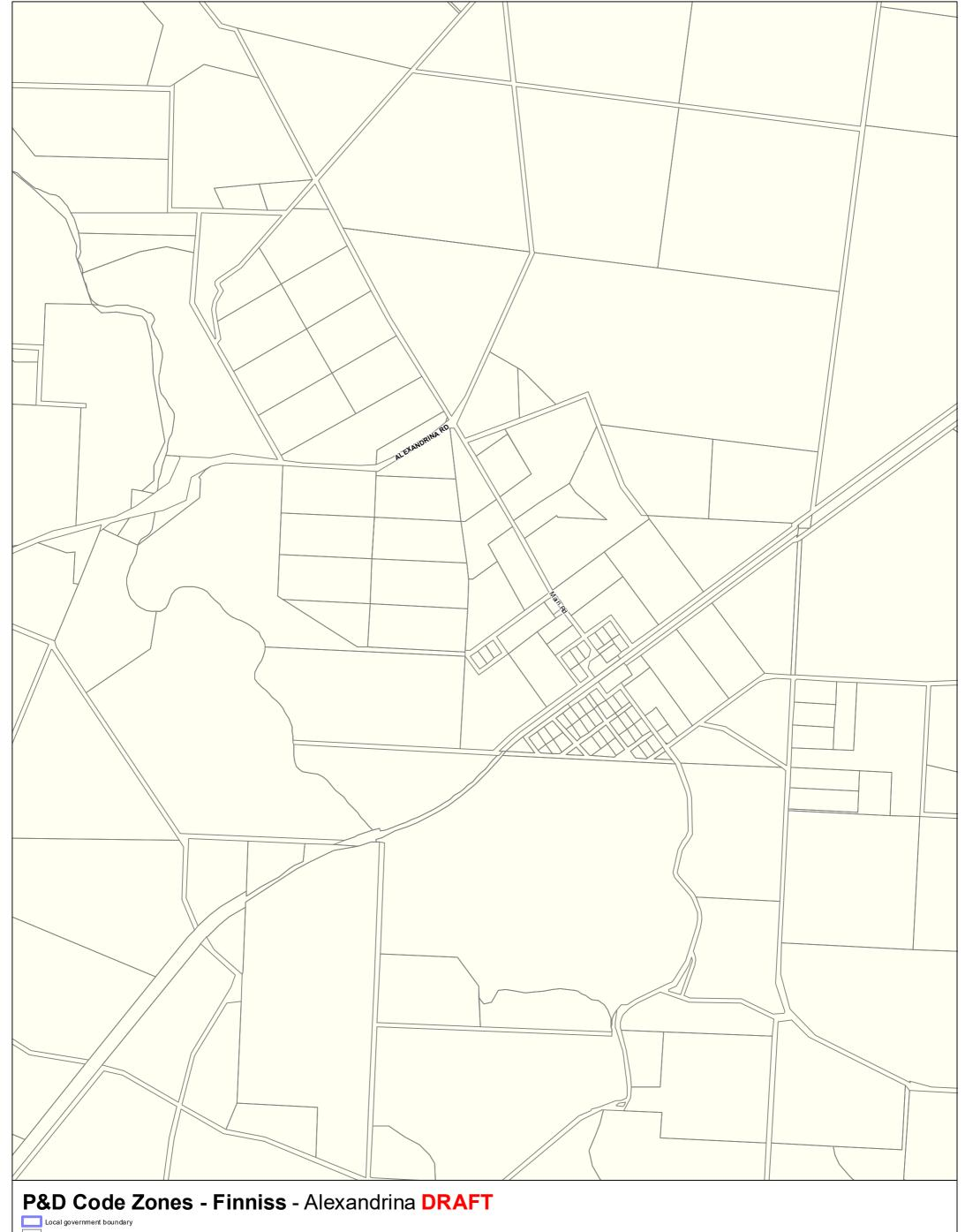










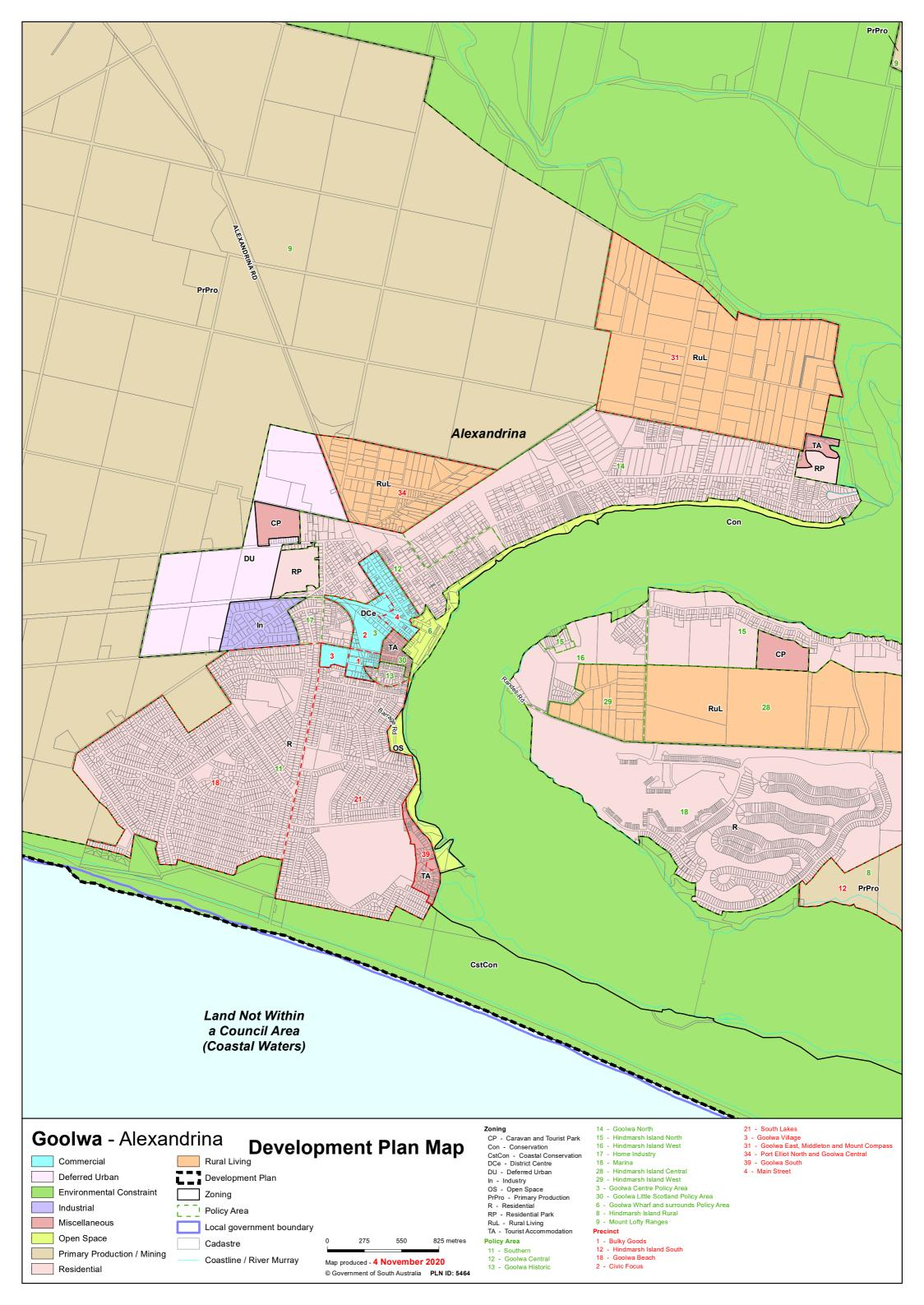


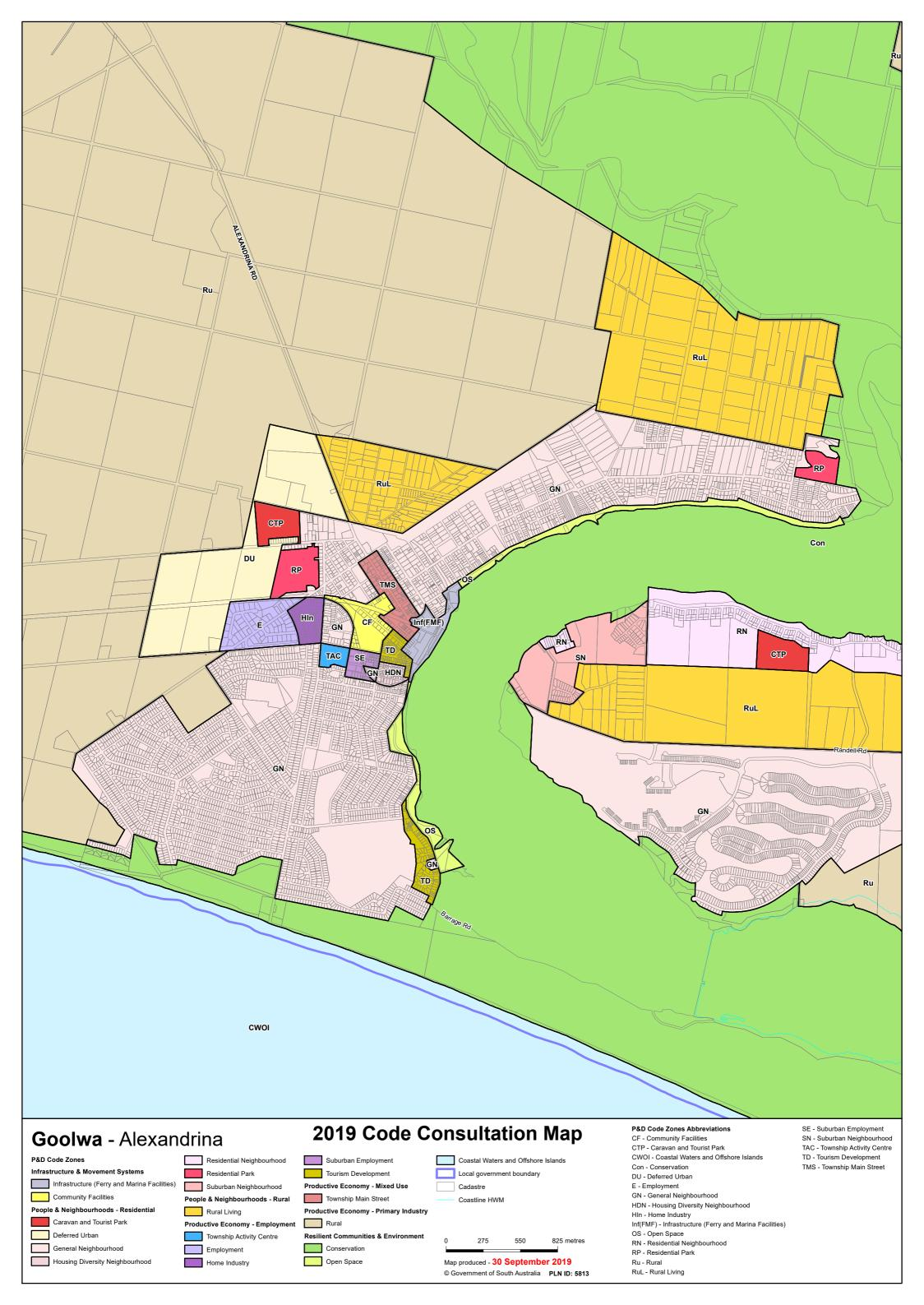
2020 Updated Code Consultation Map

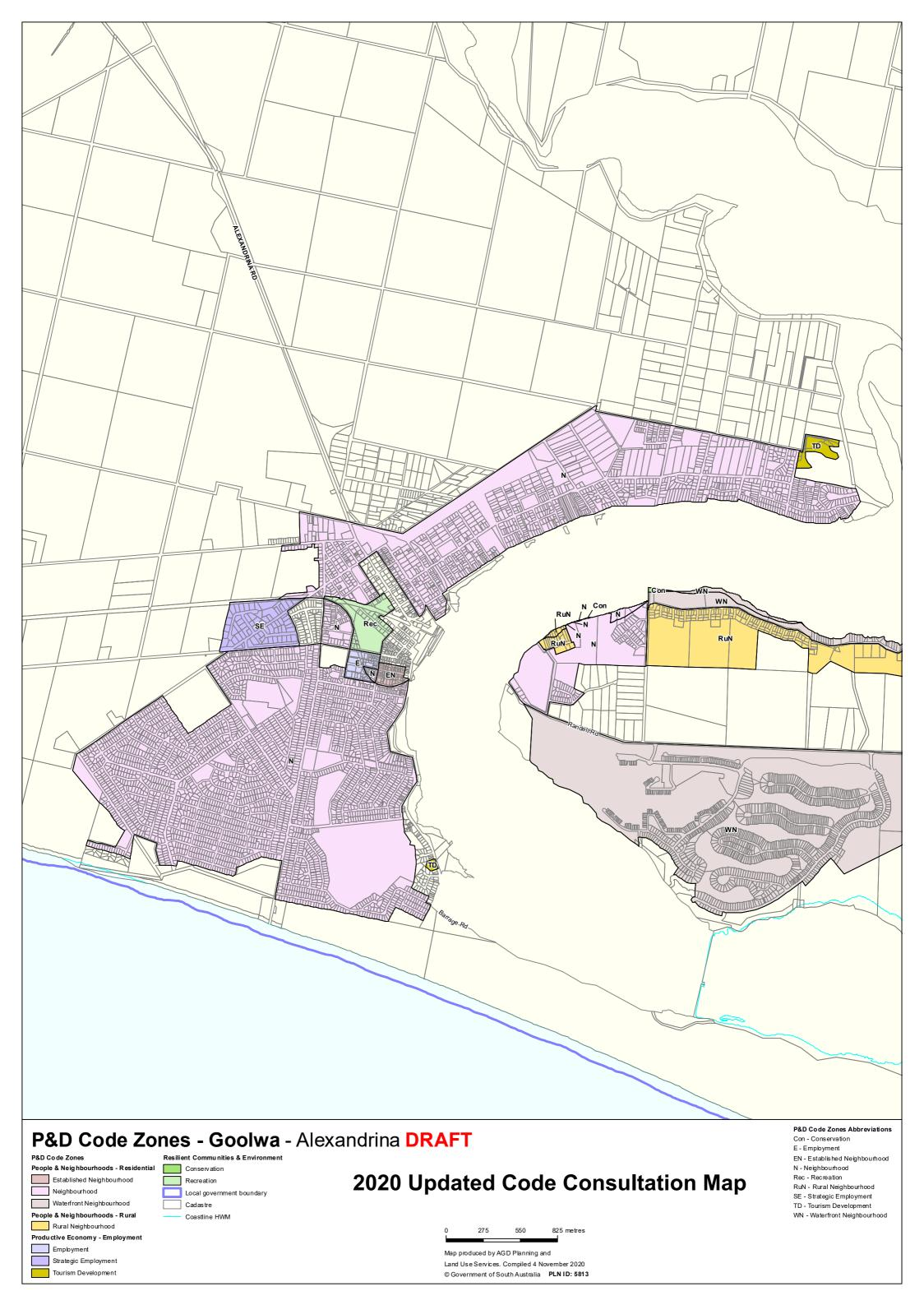
o 170 340 510 metres

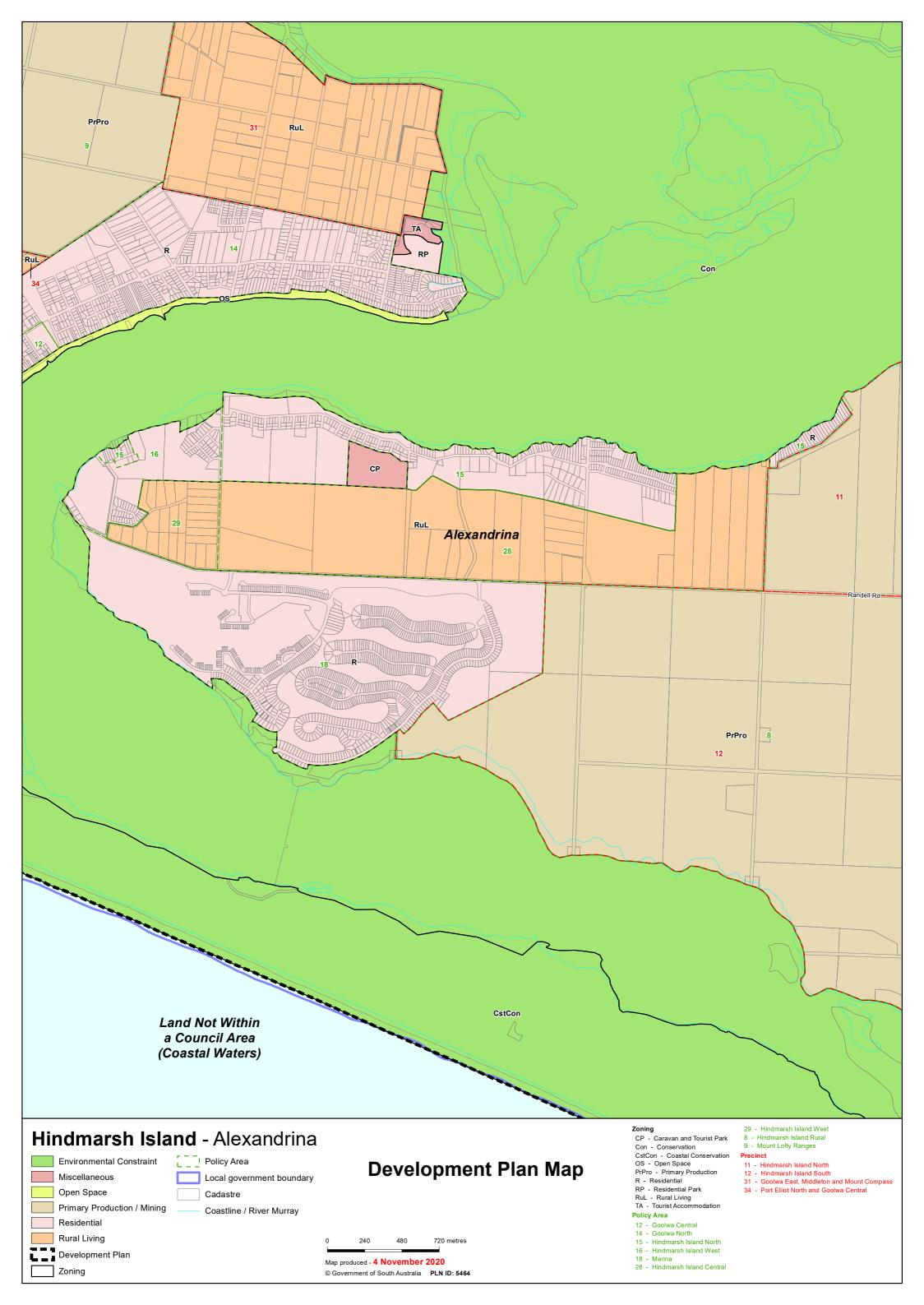
Map produced by AGD Planning and
Land Use Services. Compiled 4 November 2020

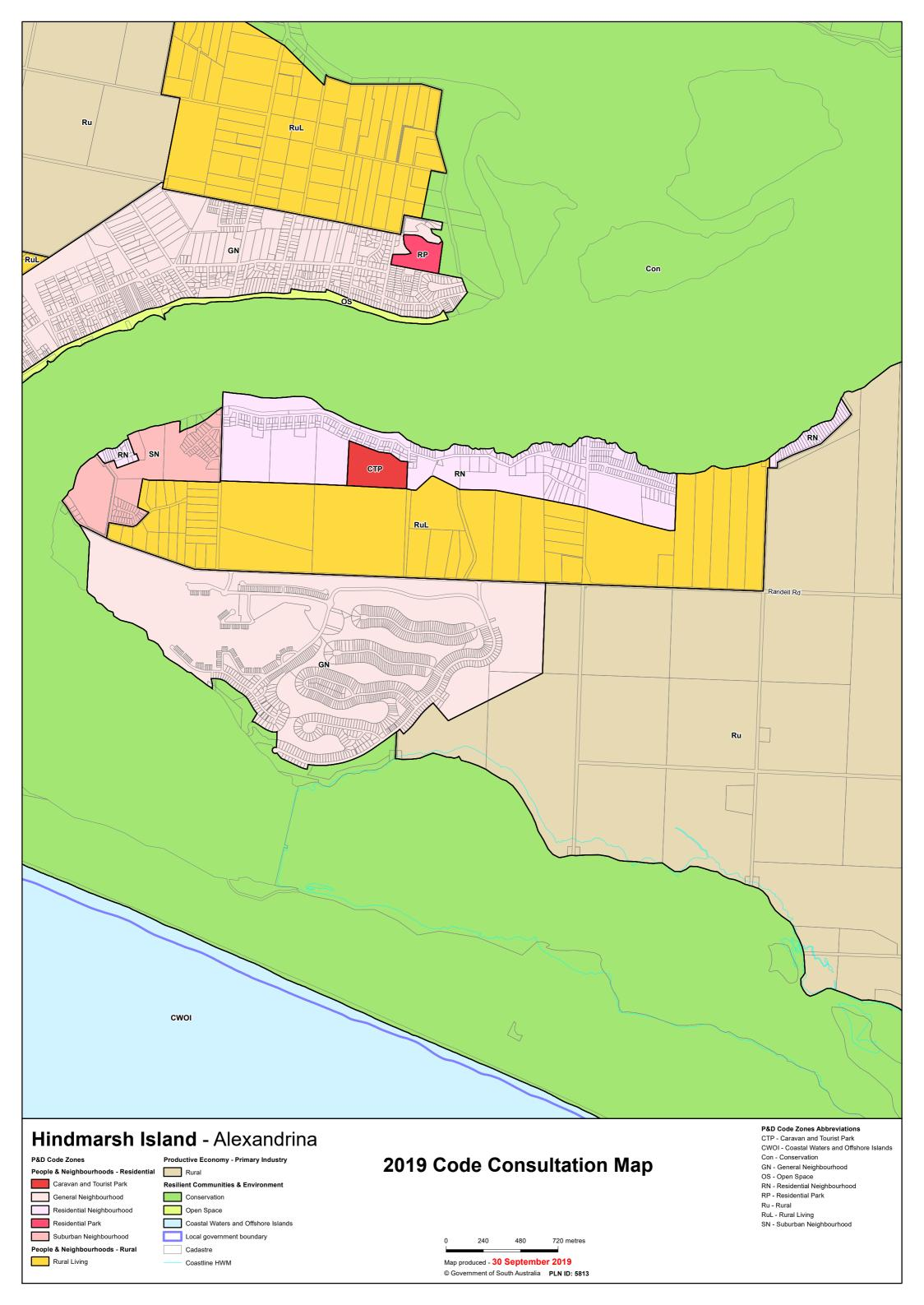
© Government of South Australia PLN ID: 5813

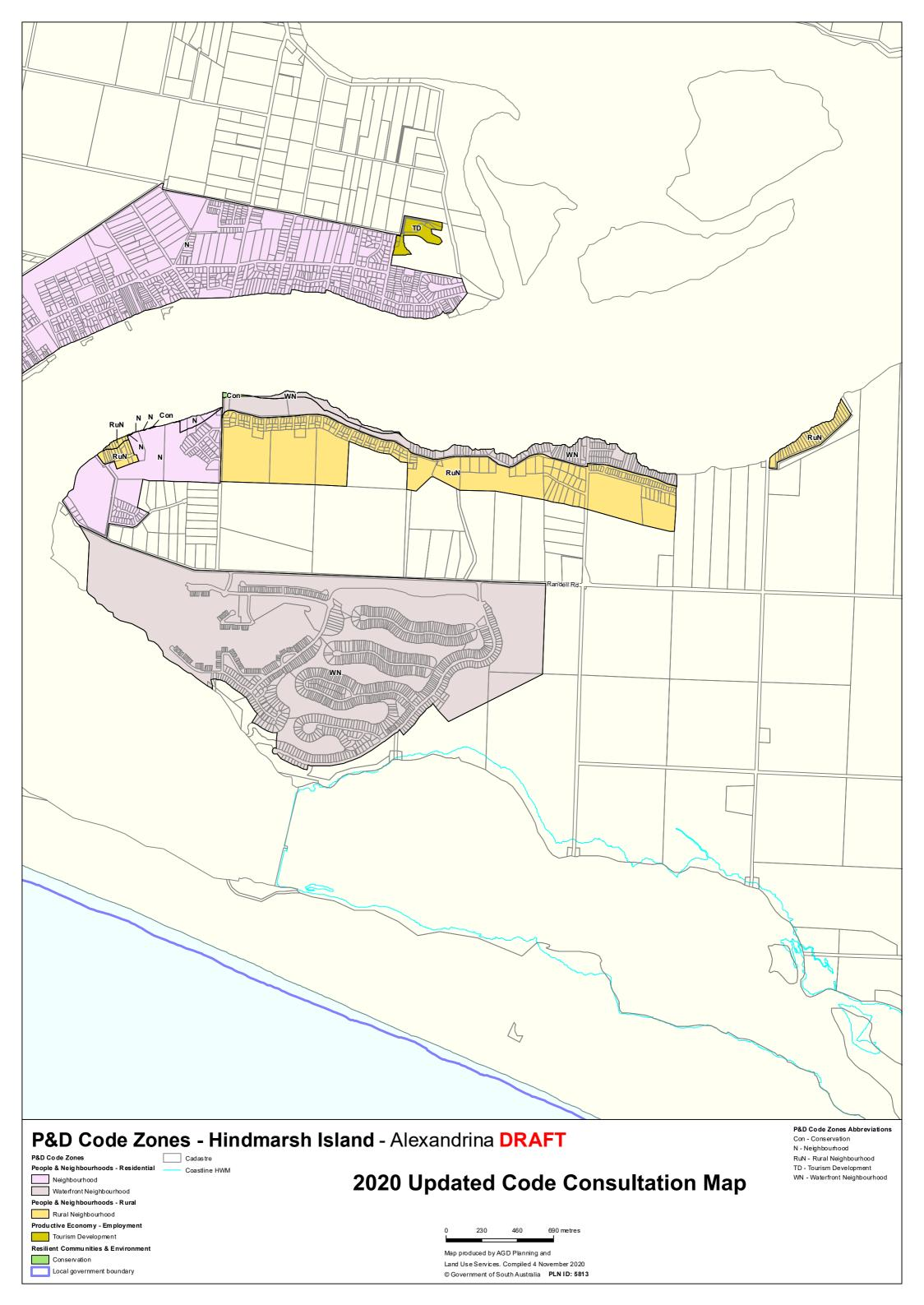


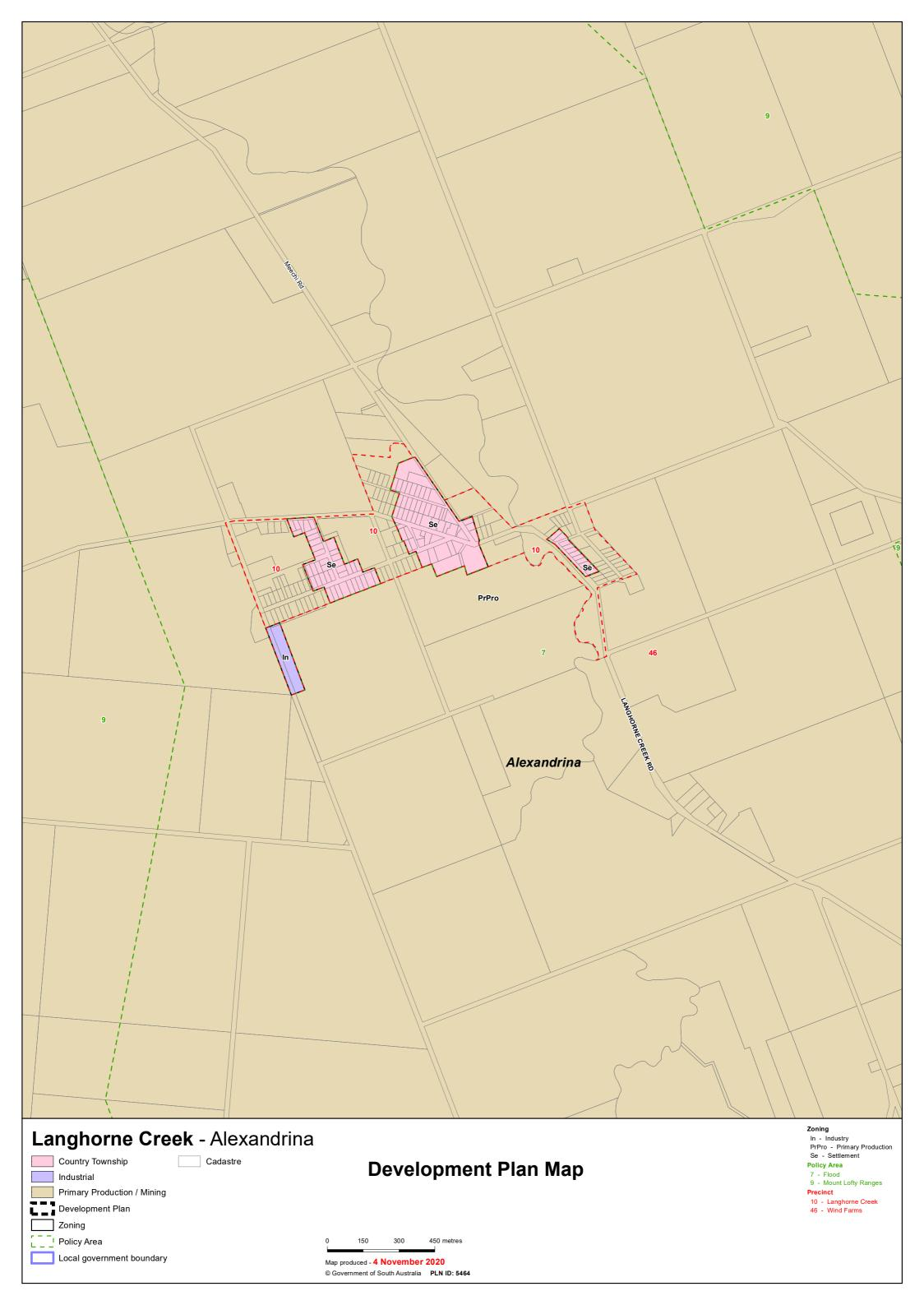


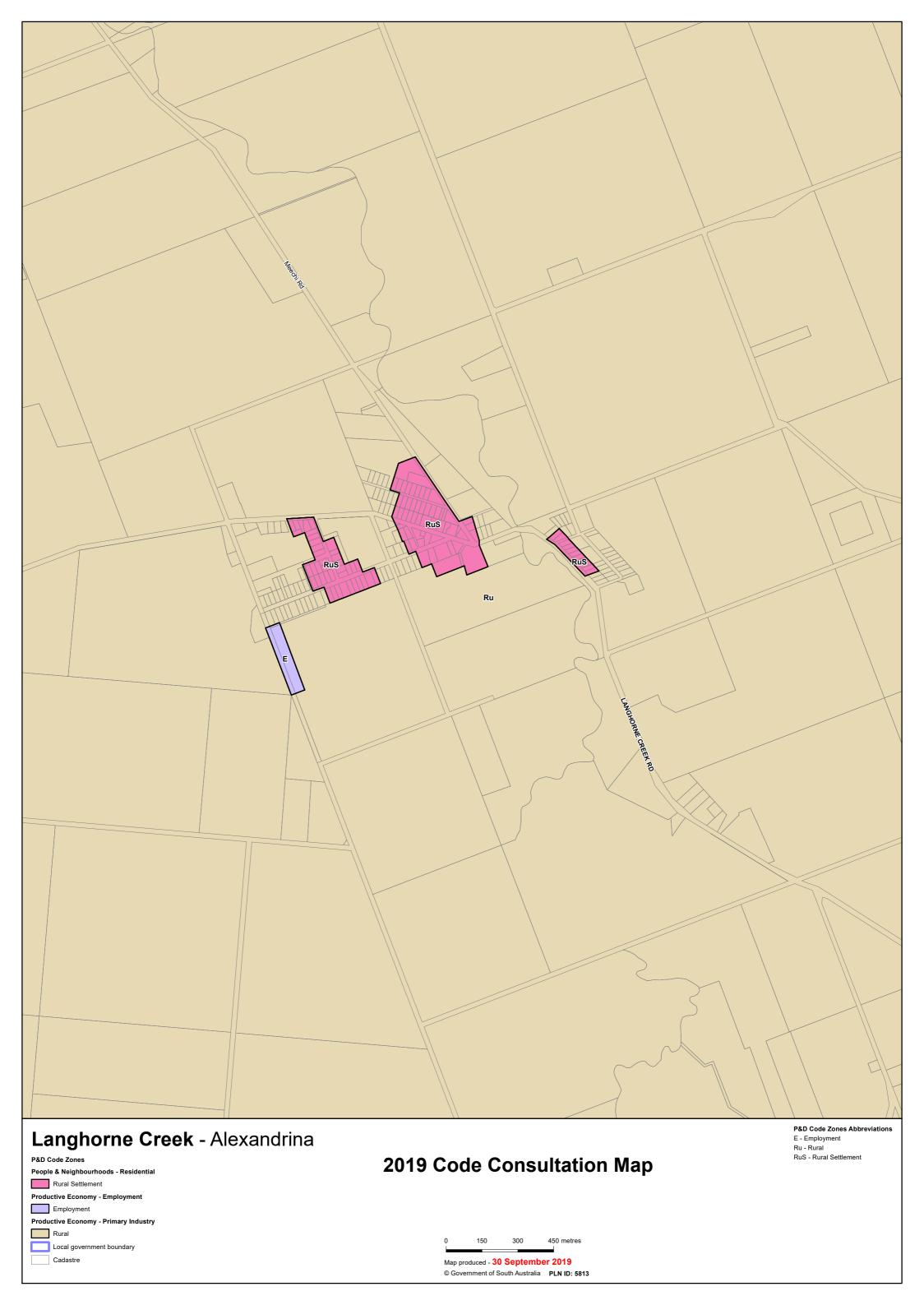


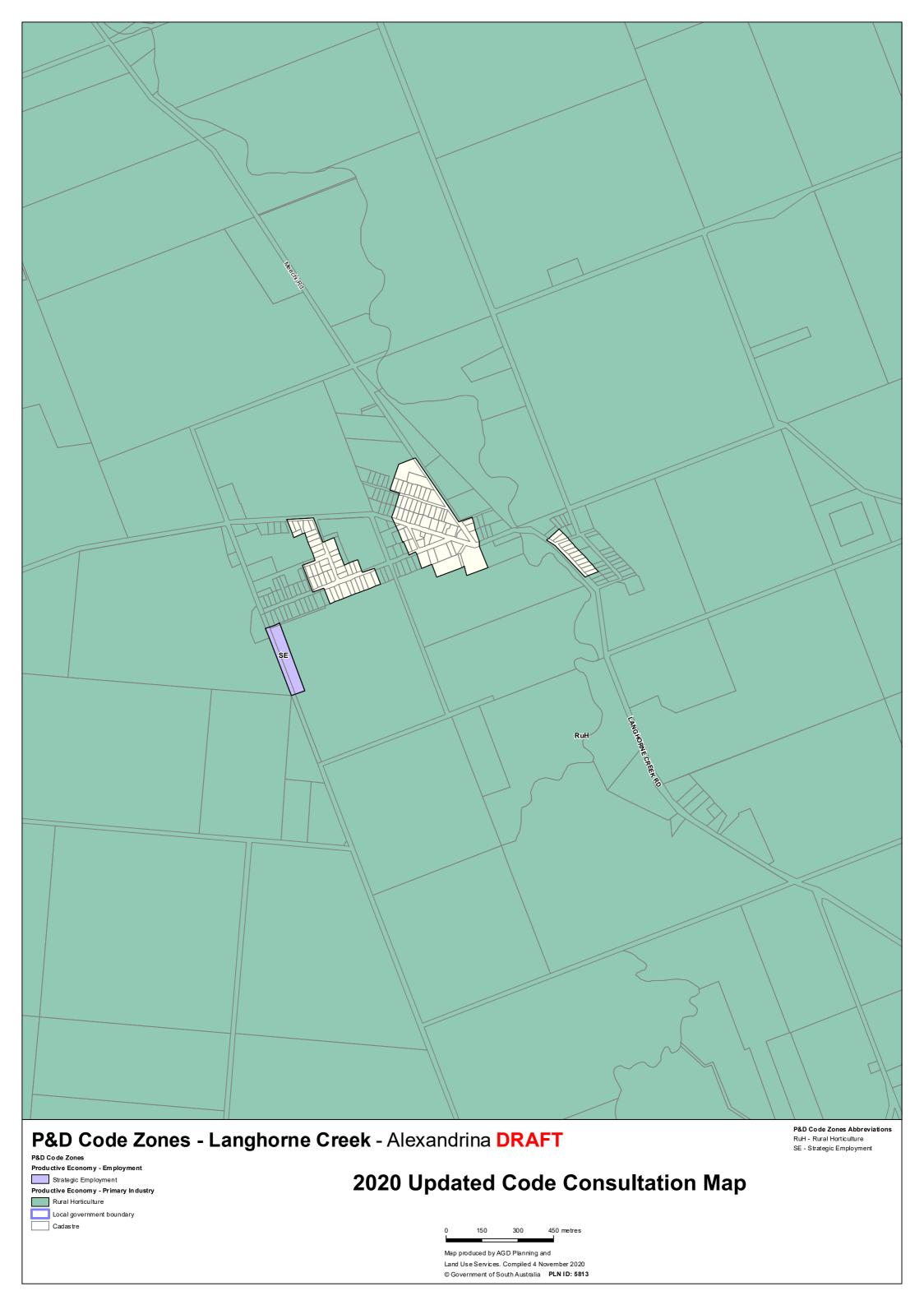


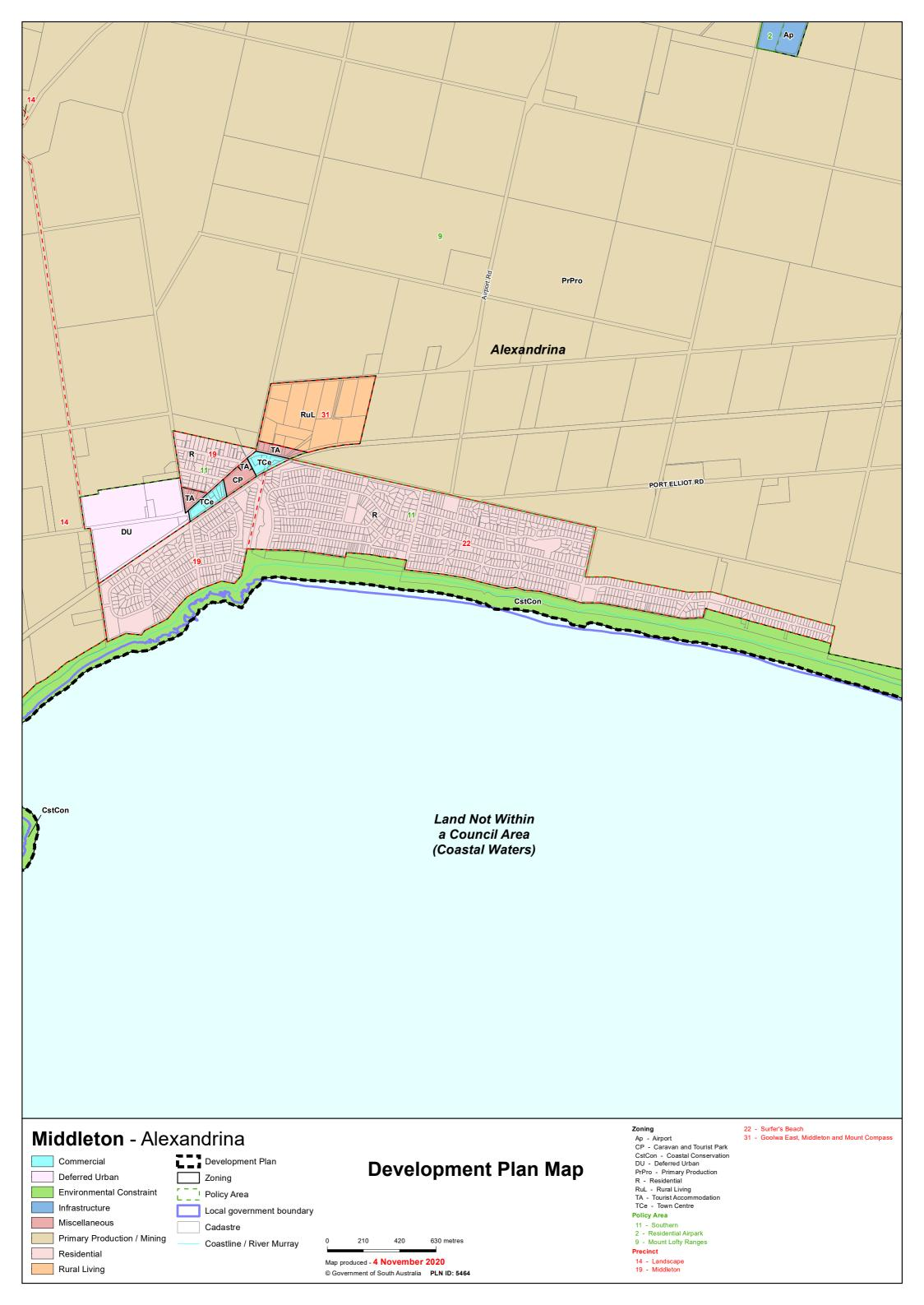






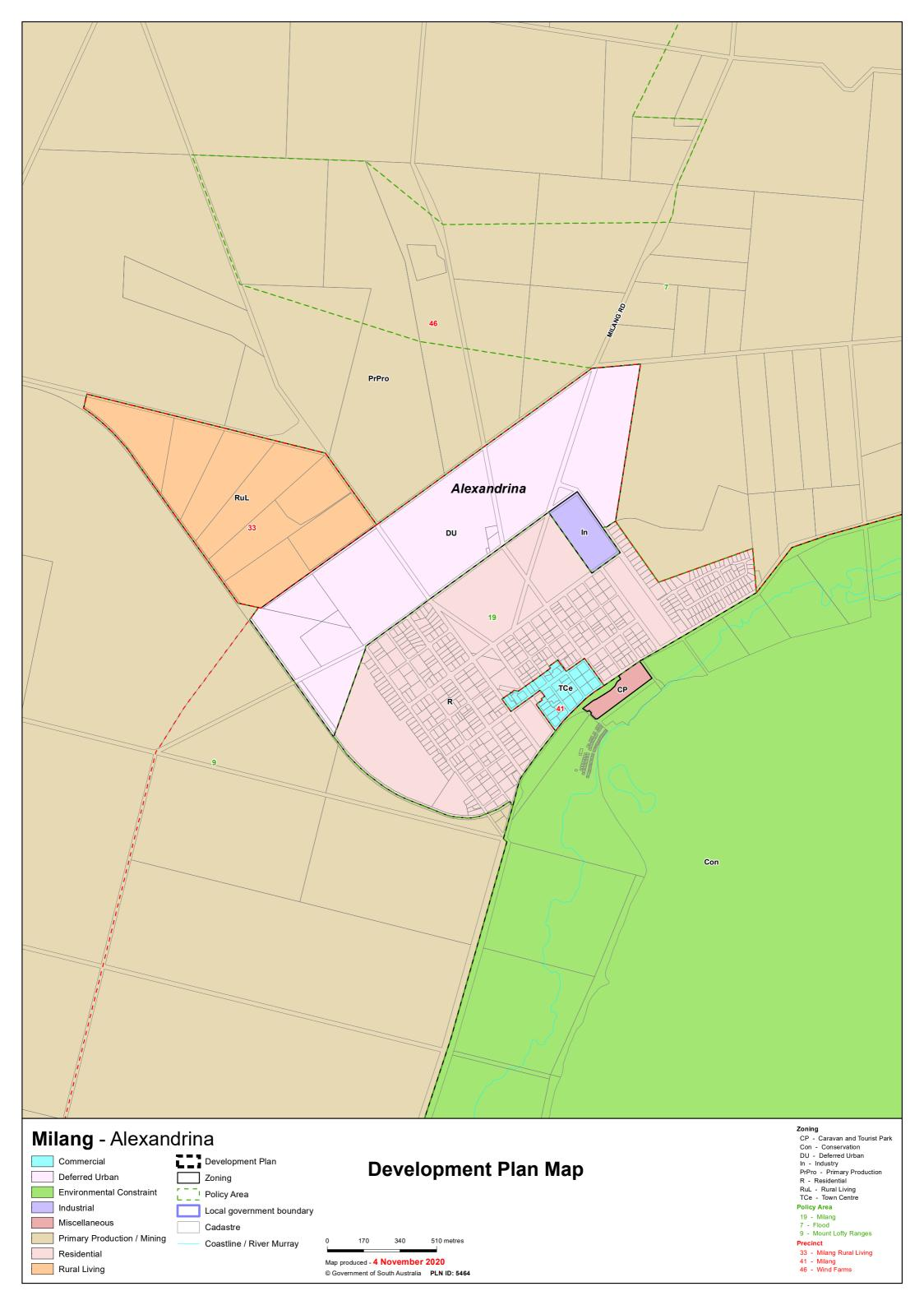


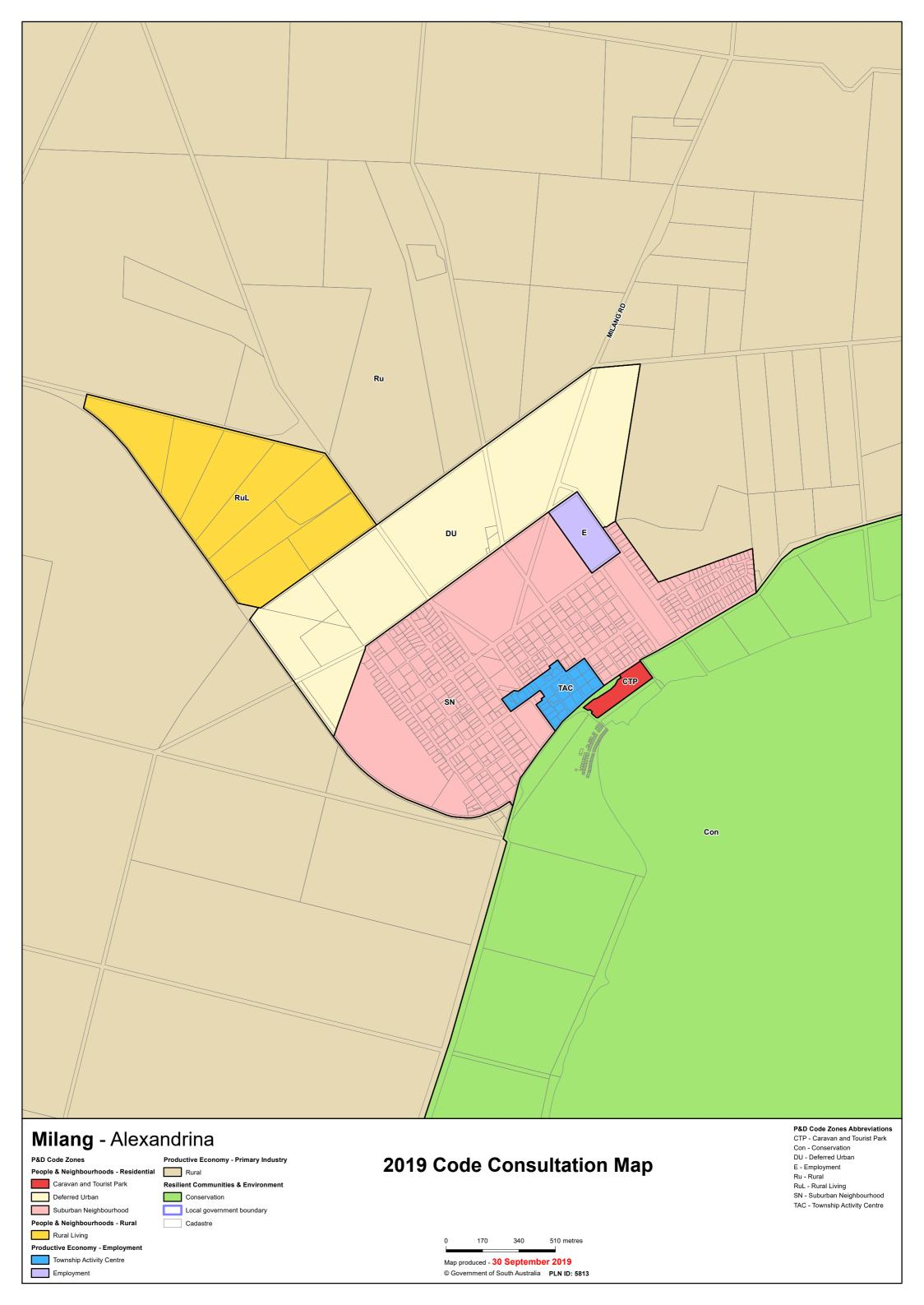


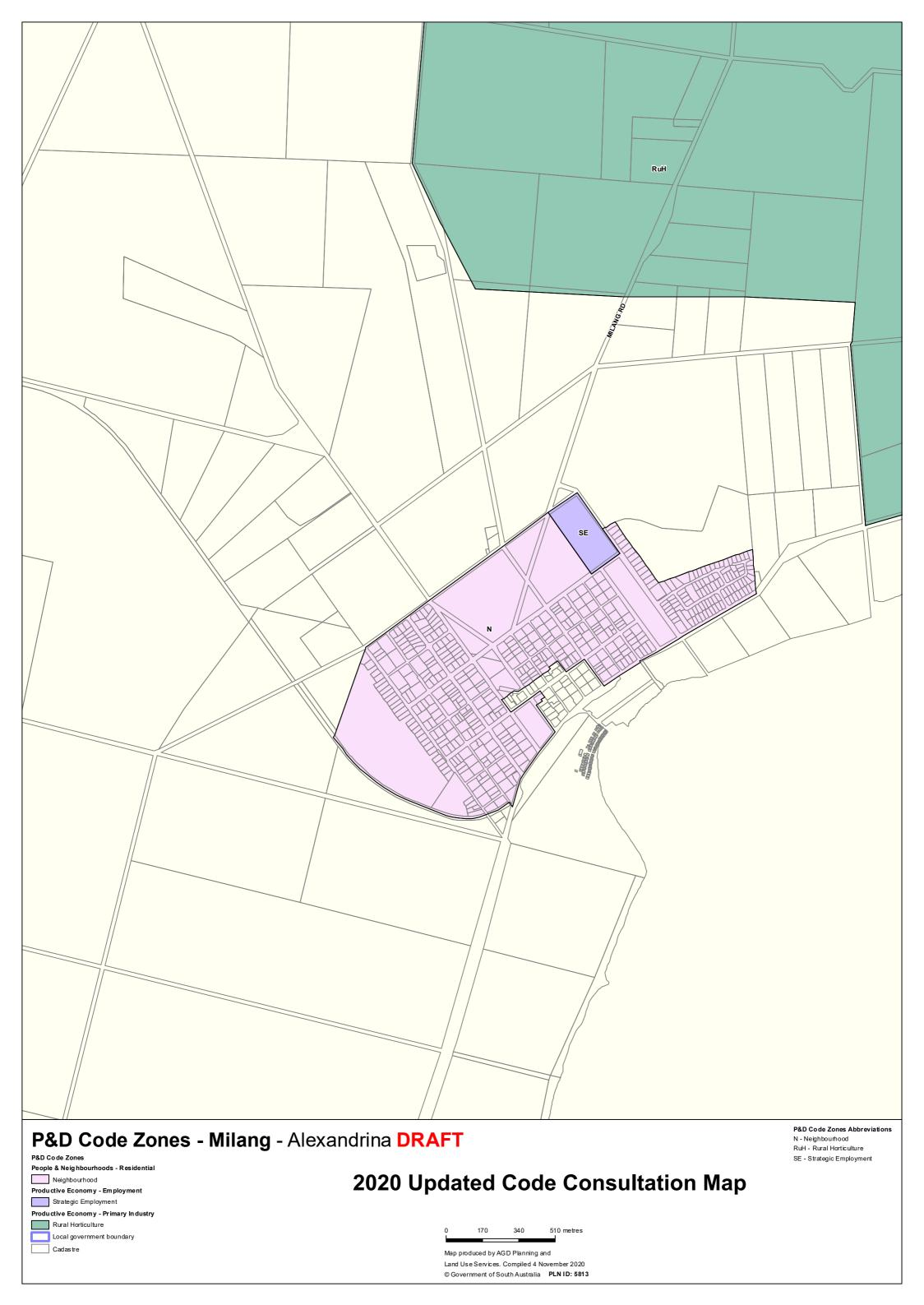


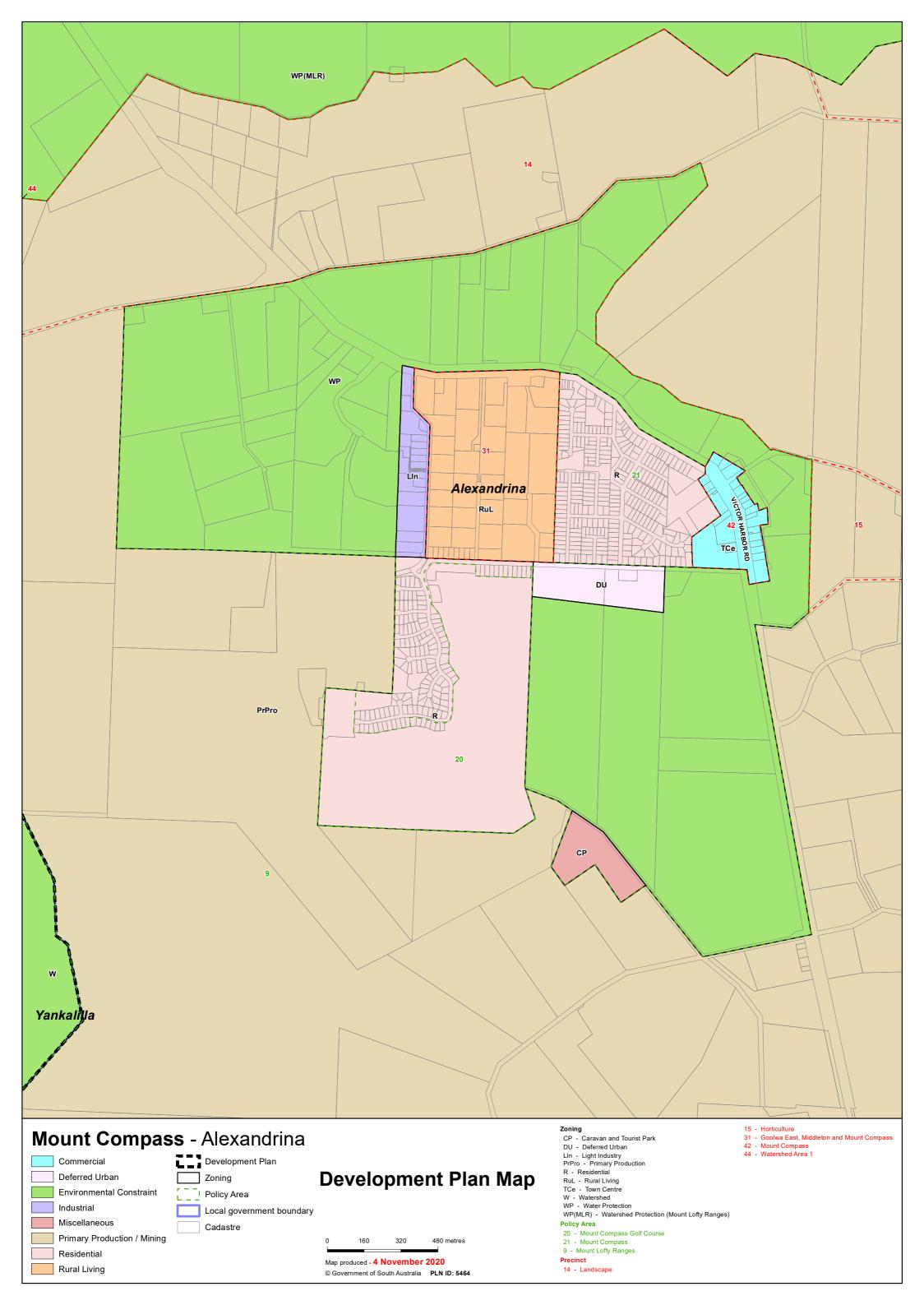


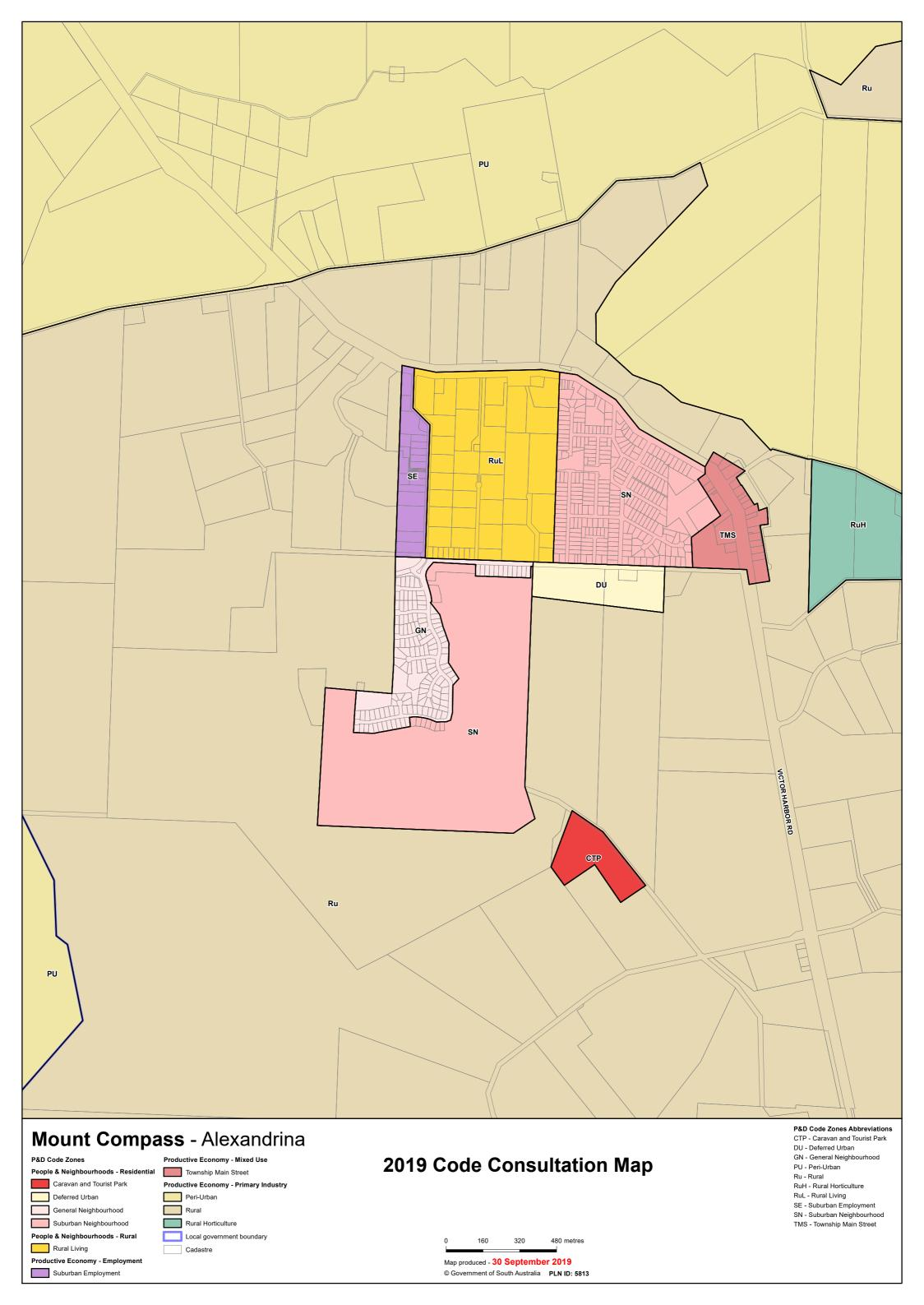


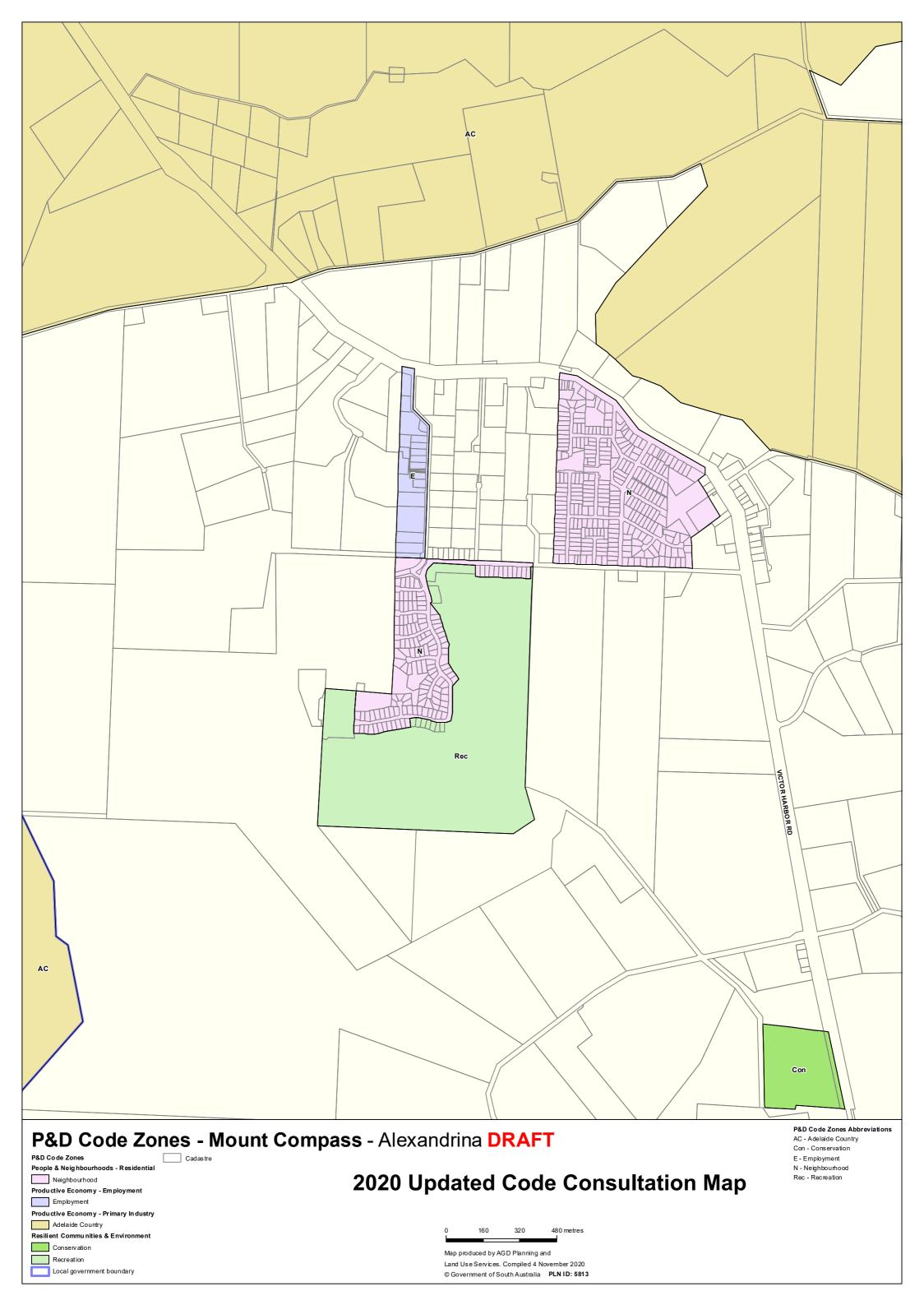


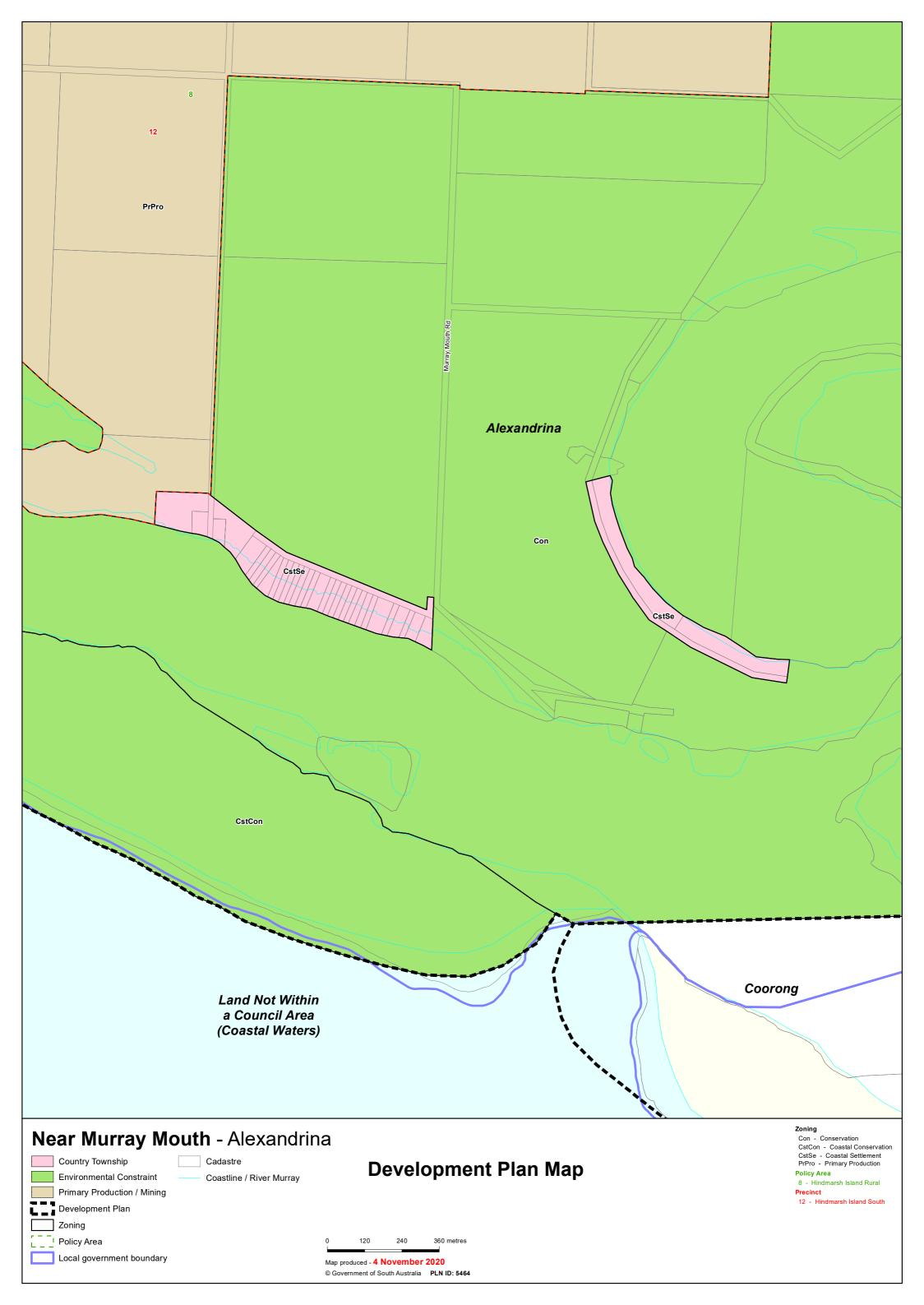


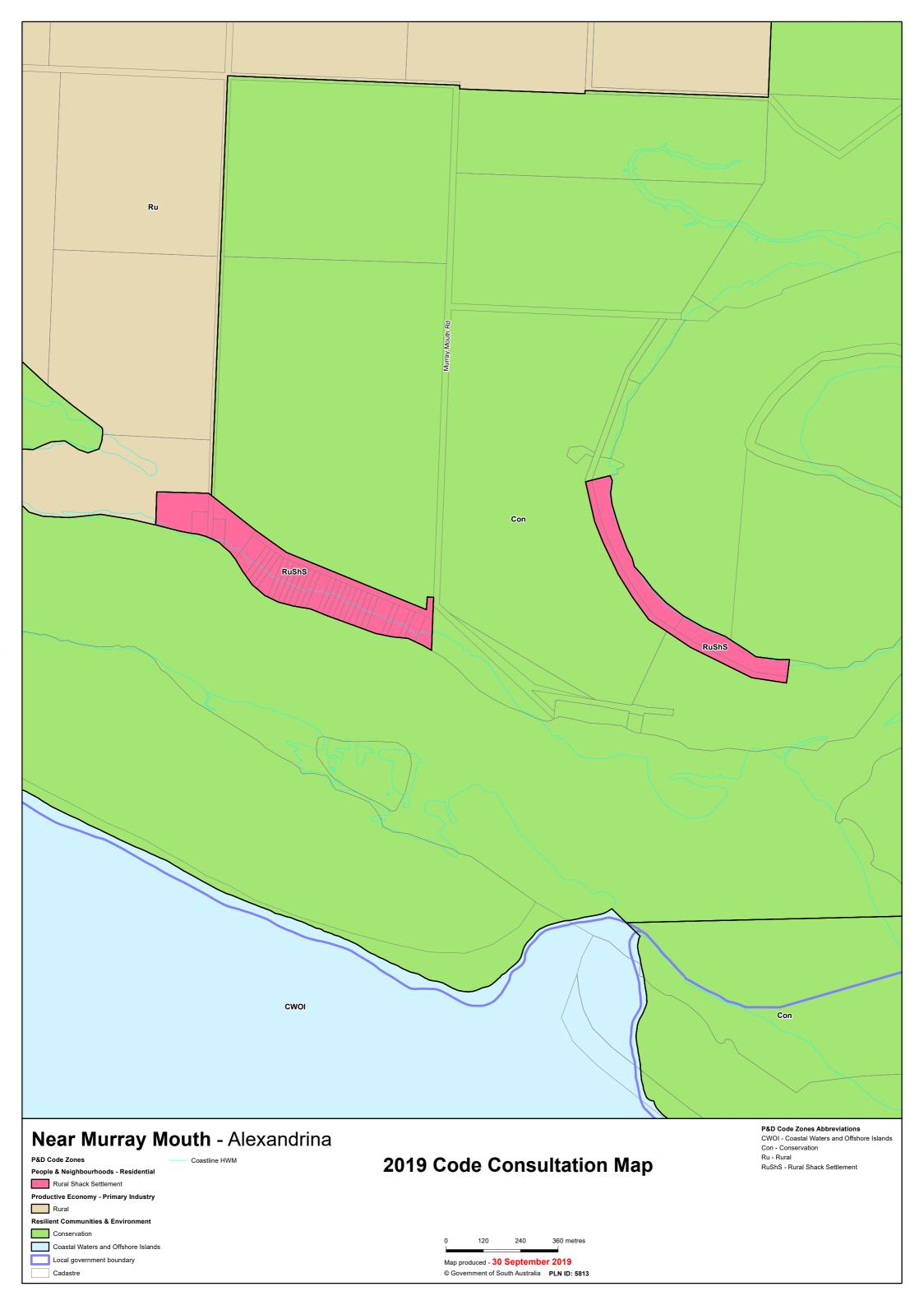




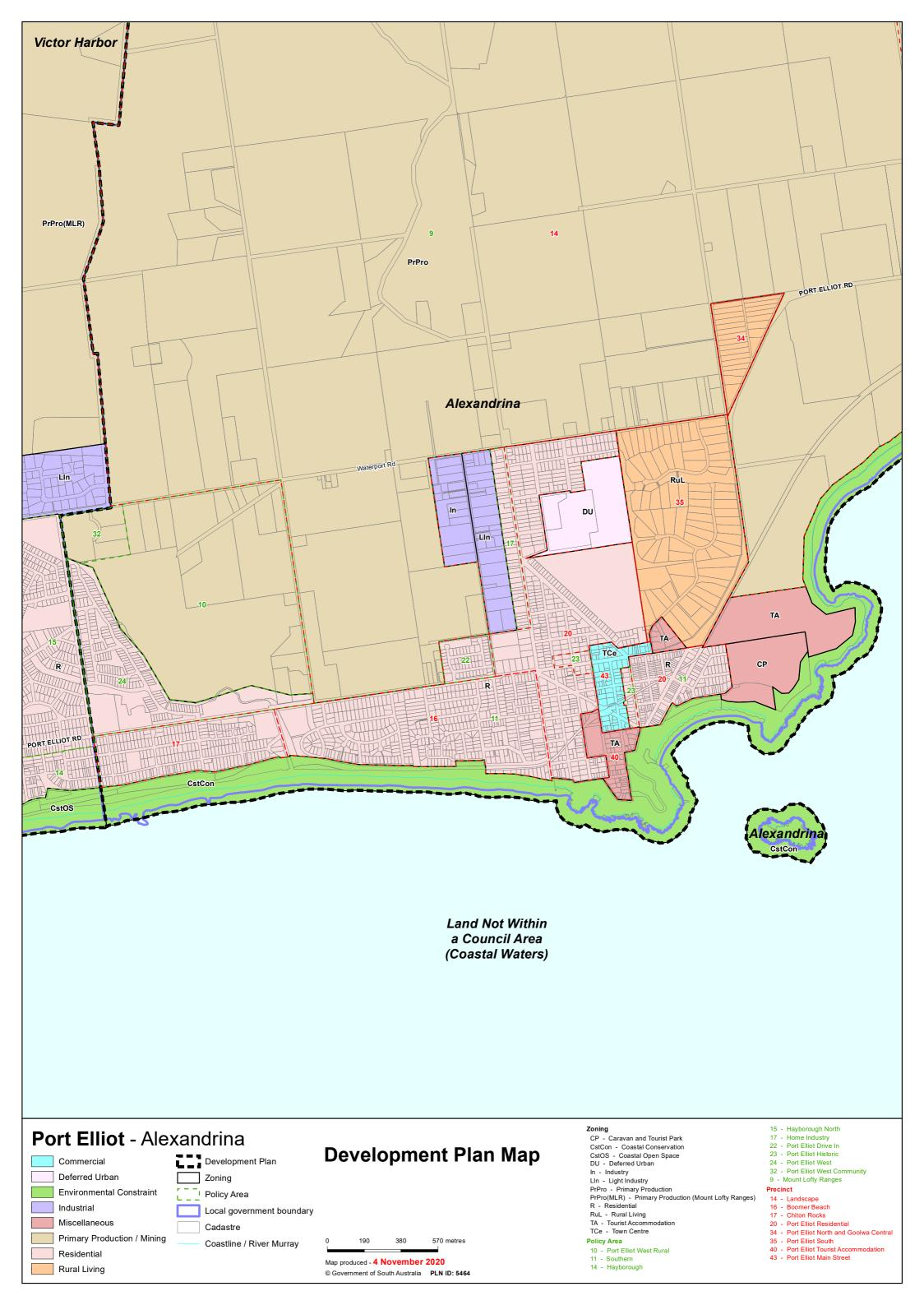


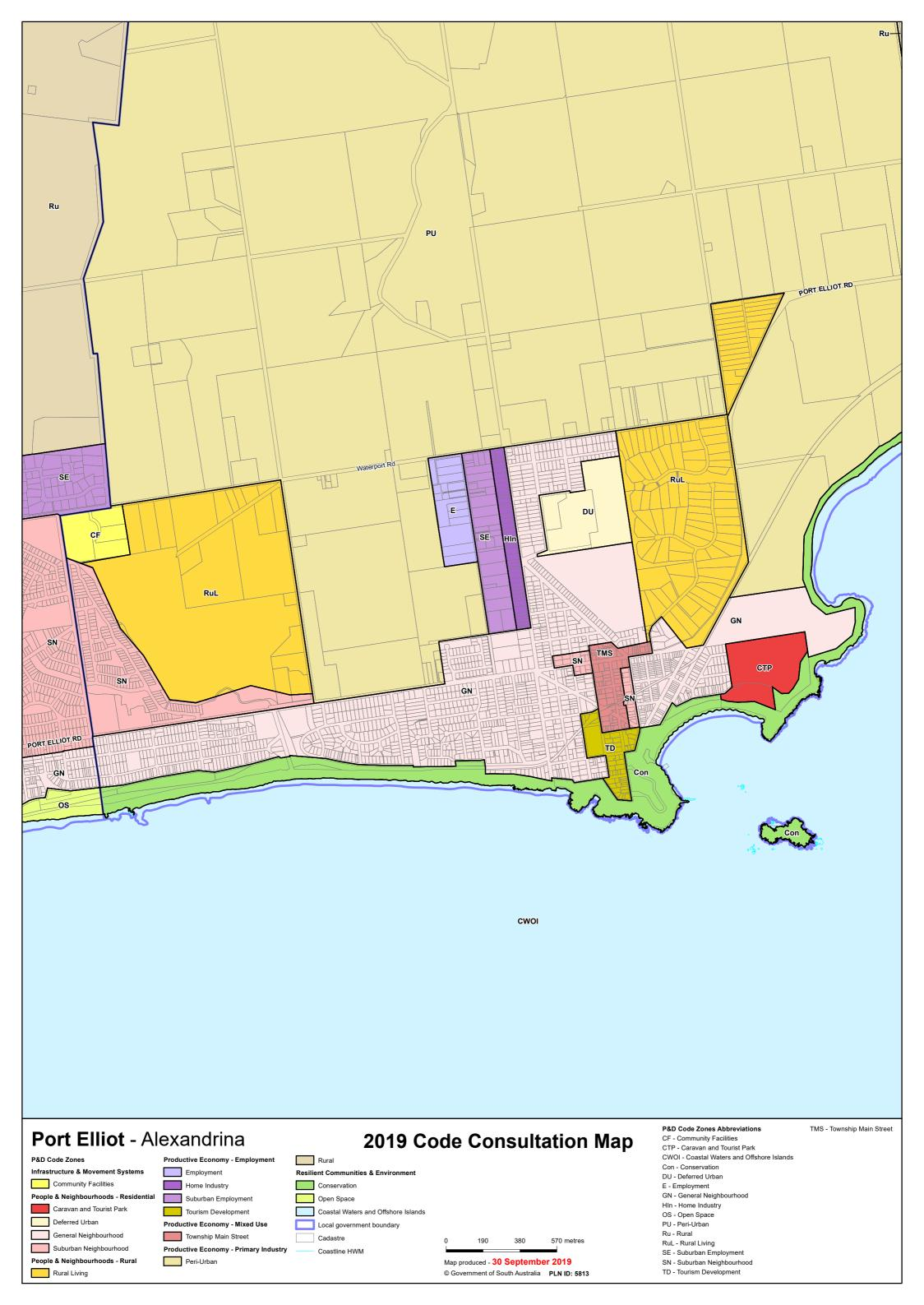


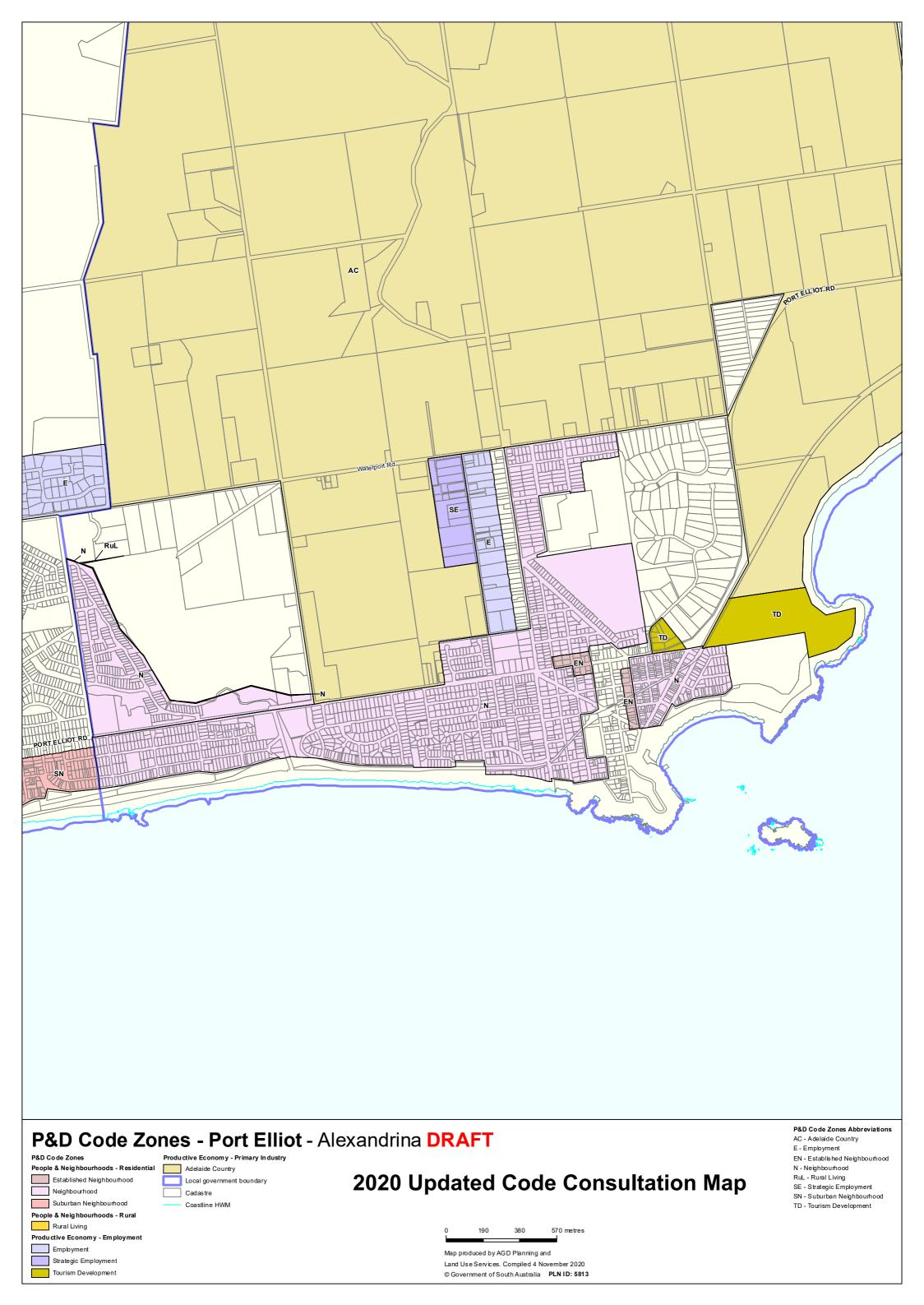


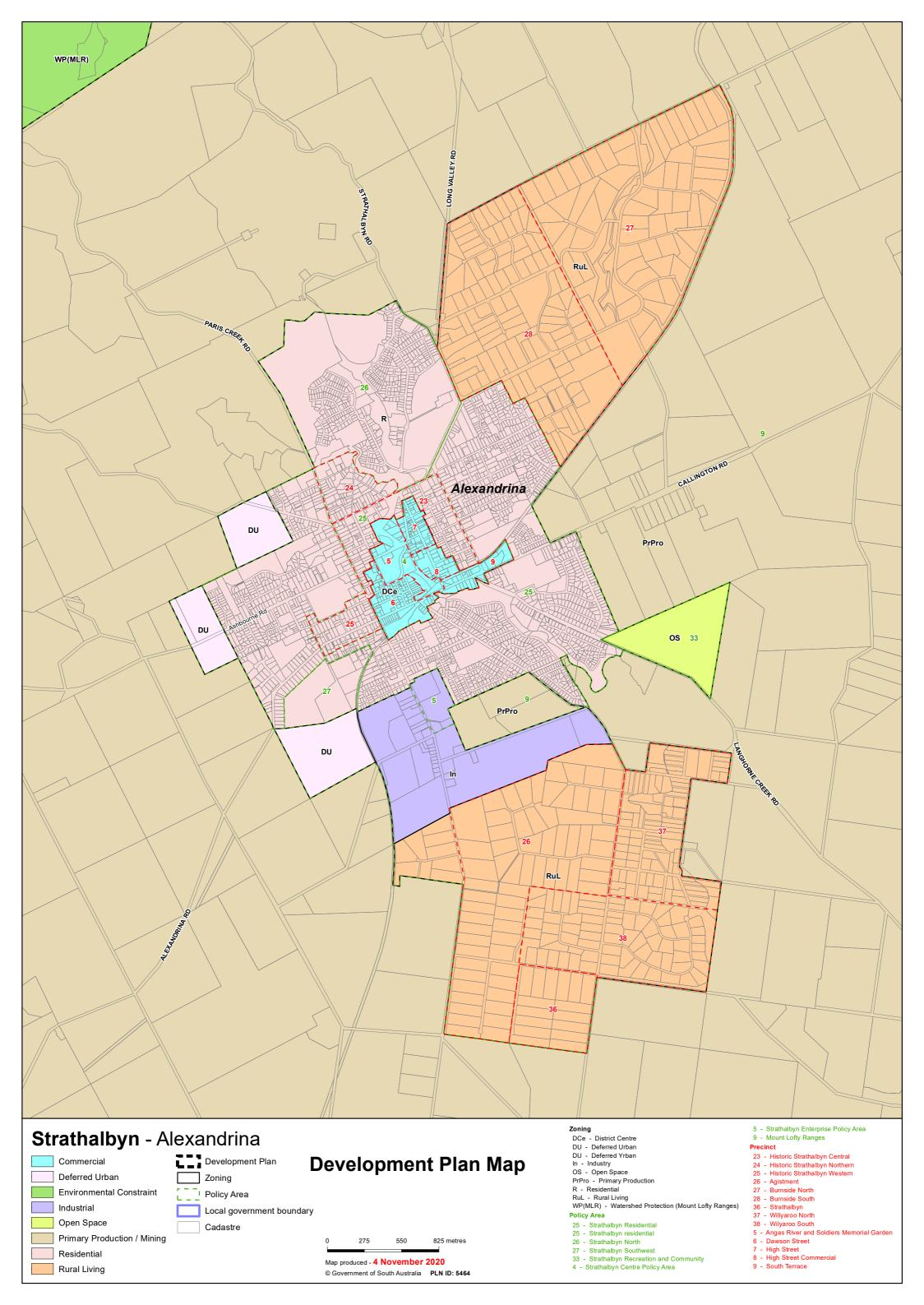


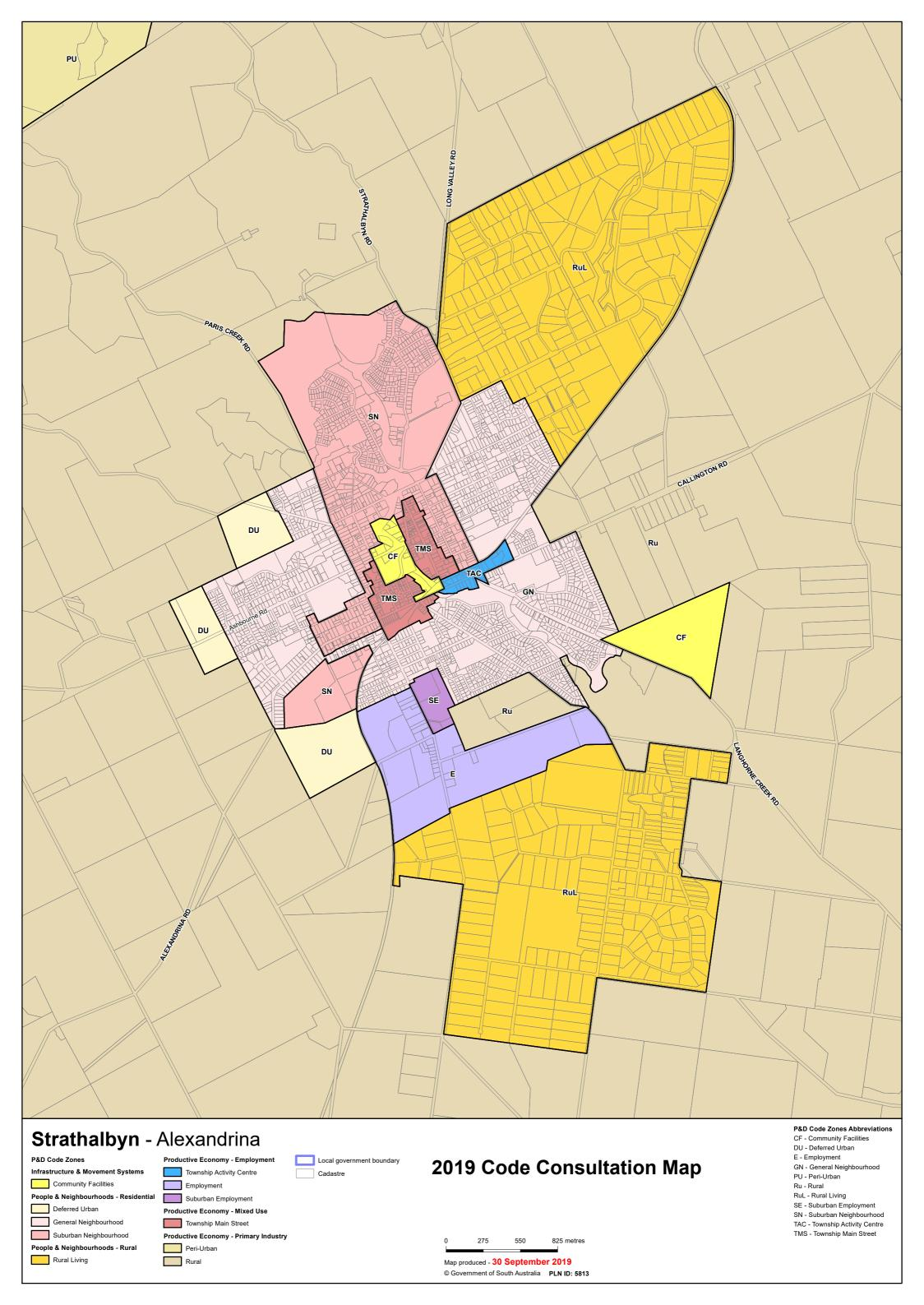


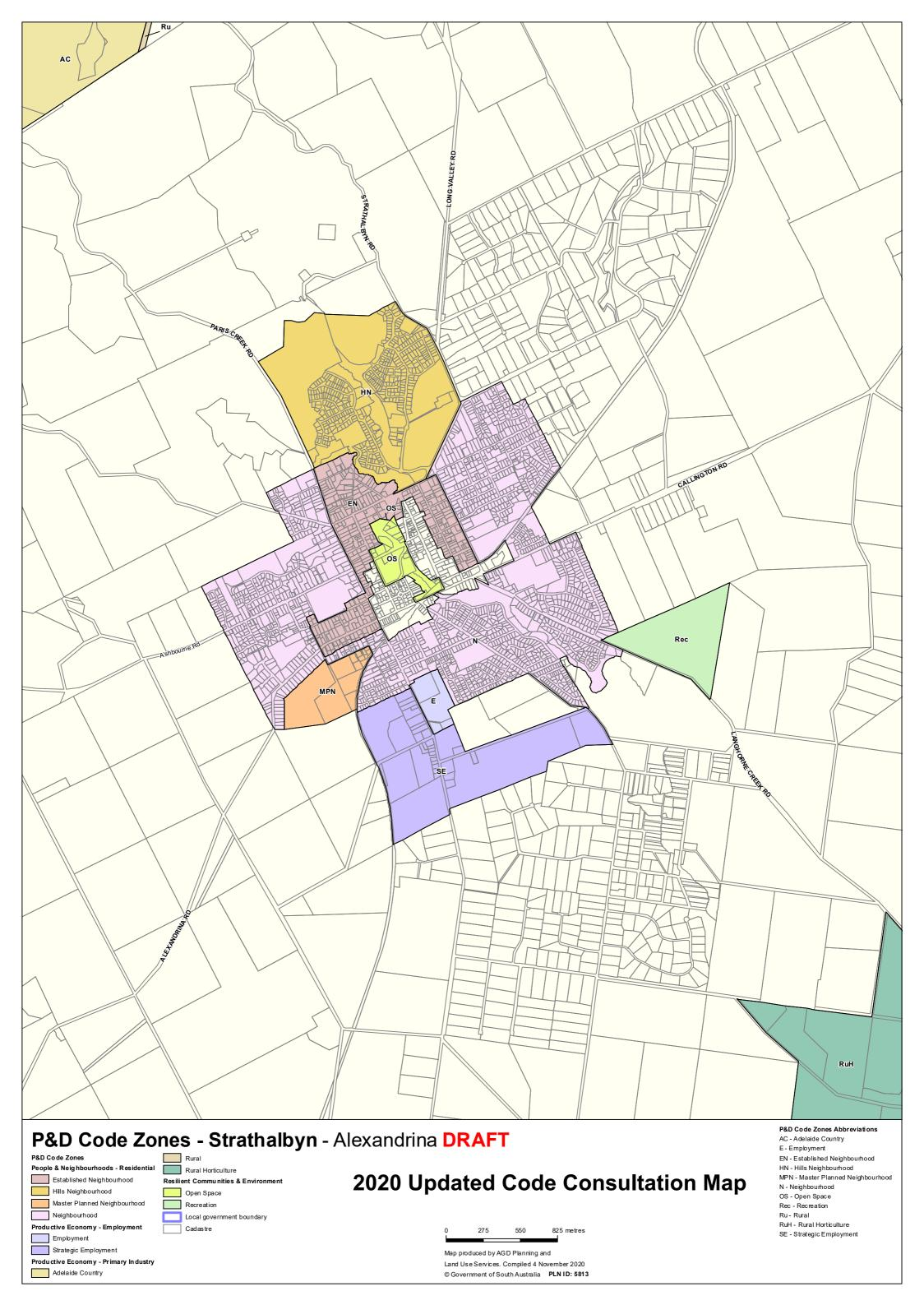


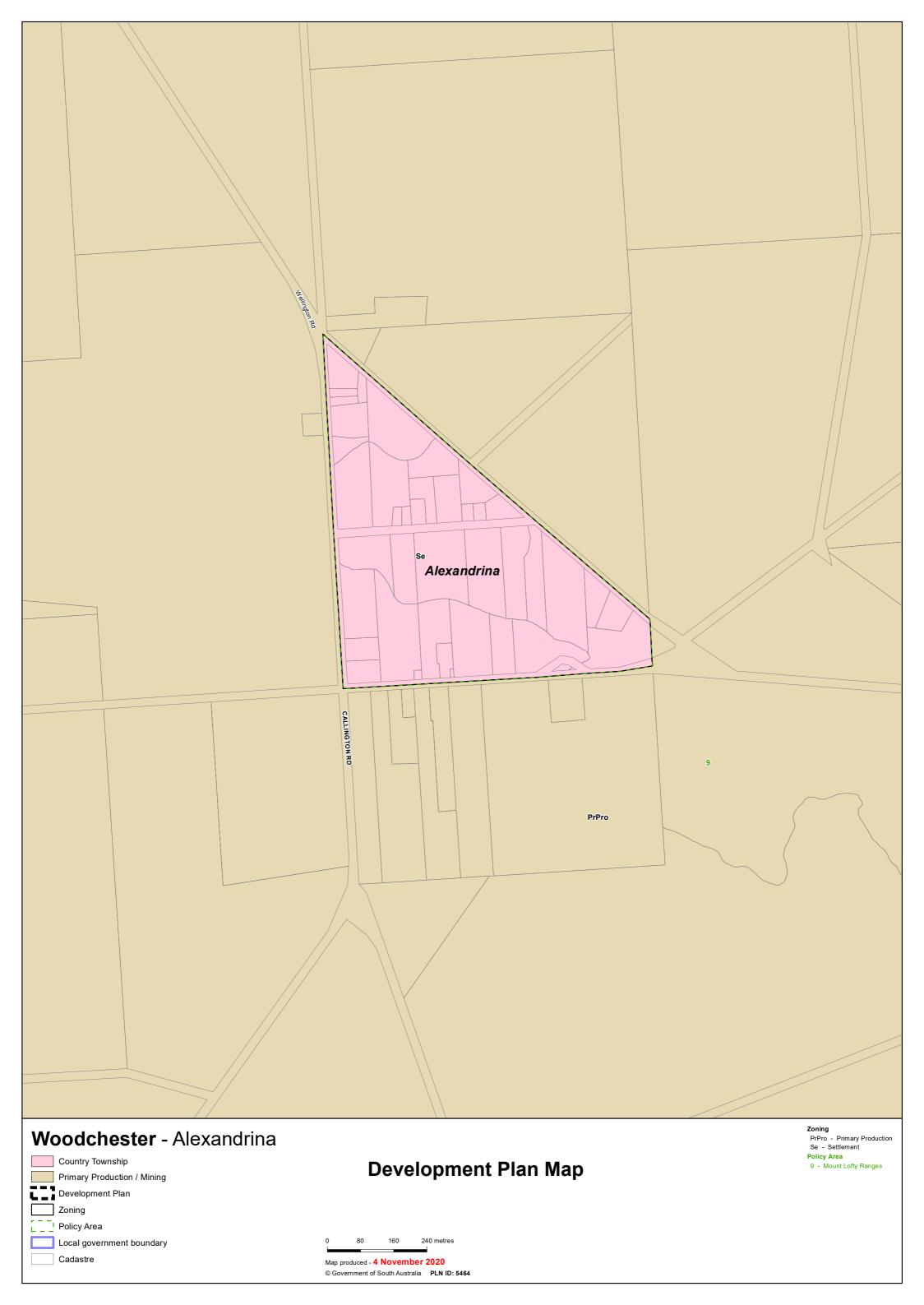


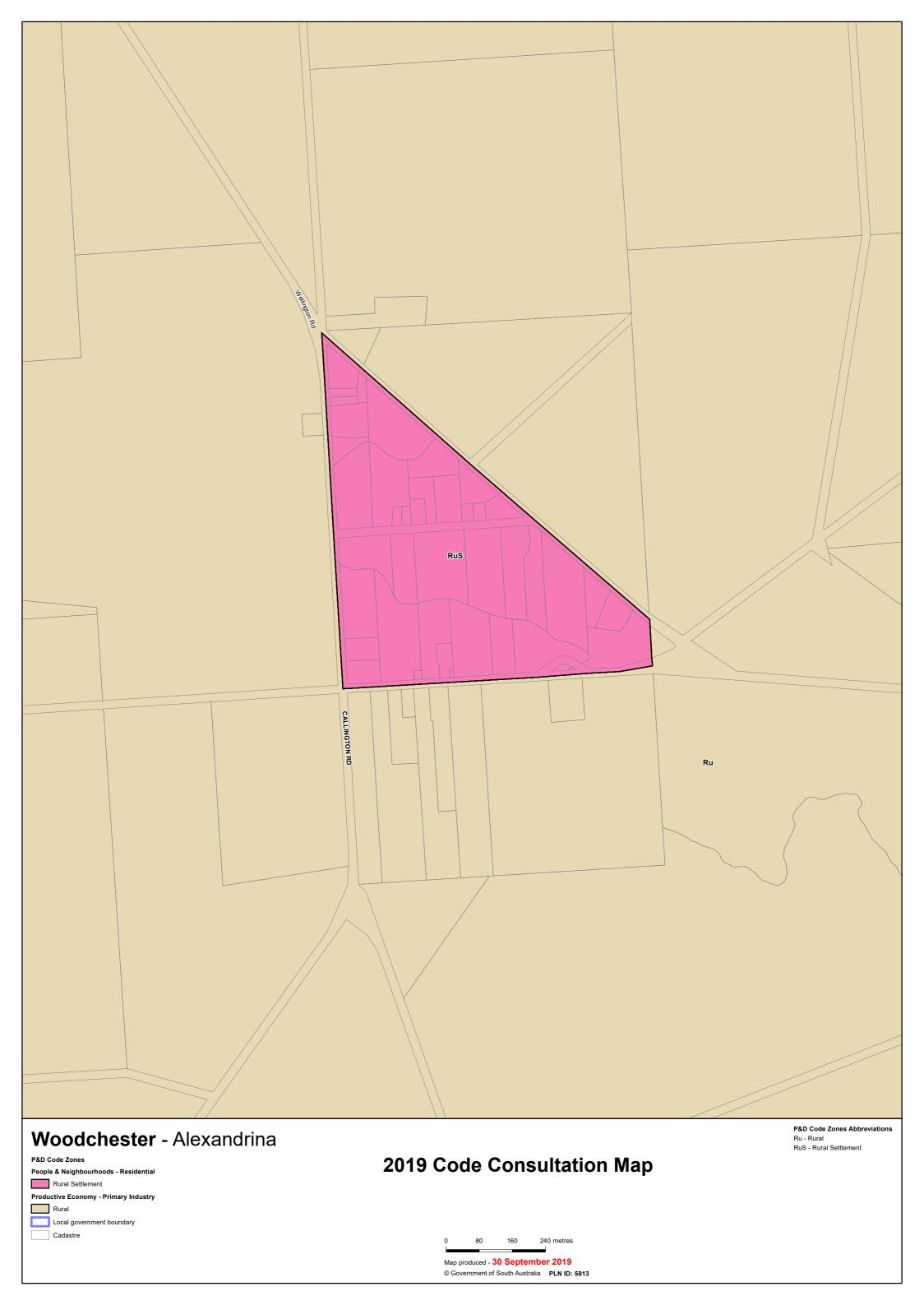














2020 Updated Code Consultation Map

240 metres

Map produced by AGD Planning and Land Use Services. Compiled 4 November 2020 © Government of South Australia PLN ID: 5813