

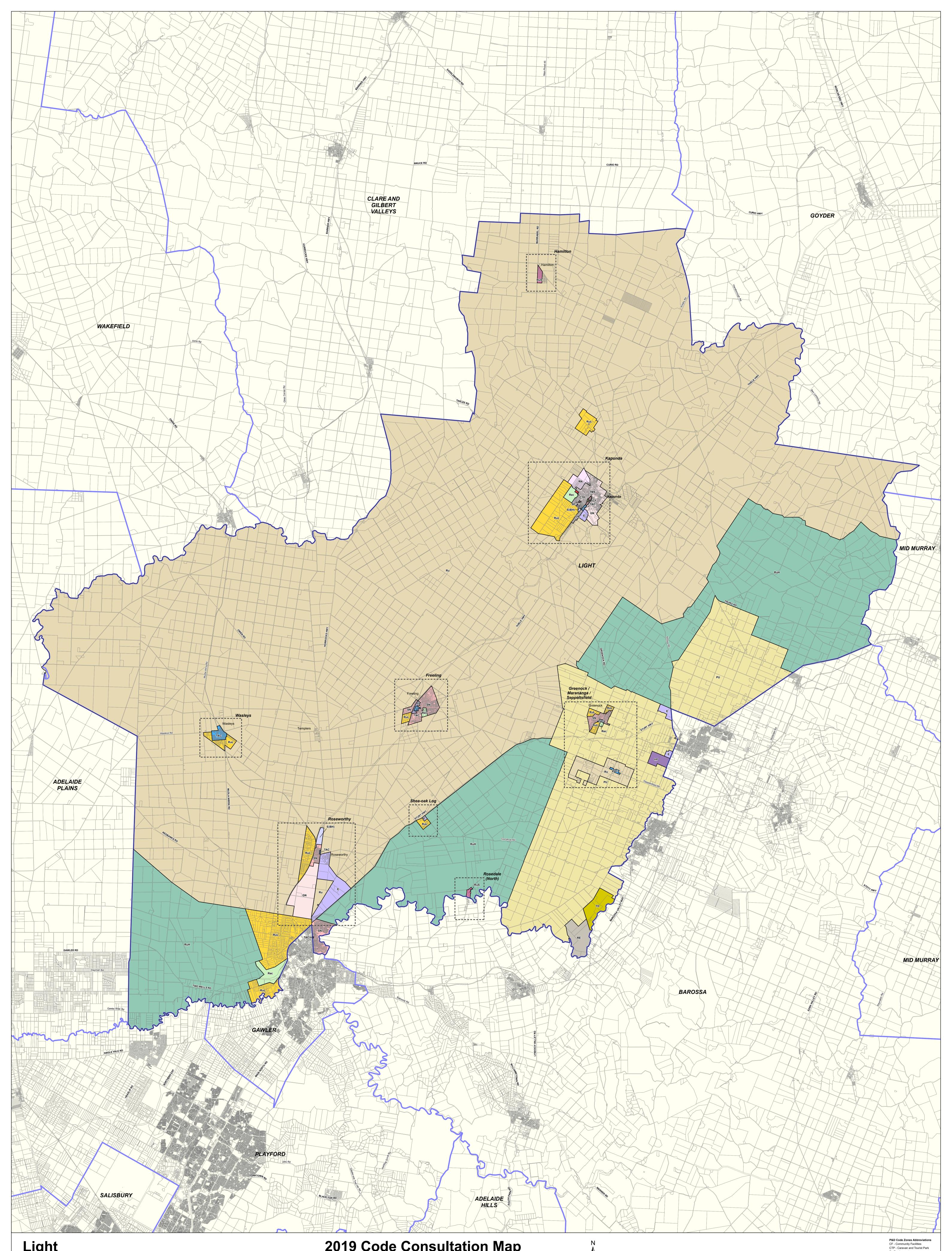
	N ₀	1700	3400	5100 metres
Plan	Produced by Projection Compiled	Department of Pla Planning Division GPO Box 1815 Ad www.sa.gov.au Lambert Conforma 9 June 2020	elaide SA 5001	t and Infrastructure
ment boundary	in any form, or by any	ith Australia 2018 ent may be reproduced, sto r means, without the prior wi ng, Transport and Infrastruc	itten permission of the	
map	While every reasonable effort has been made to ensure that this document is correct at the time of publication, the State of South Australia and its agencies, instrumentalities, employees and contractors disclaim any and all liability to any person in respect to anything or the consequence of anything done or omitted to be done in reliance upon the whole or any part of this document.			trumentalities, respect to anything

# **Development Plan Map**

	OUT
1	
-	- KU
	overnment uth Australia
	nent of Planning, and Infrastructure

PLN ID: 5467

Zoning	Policy Area	16 - Horticulture	35 - Rural Living Shea-oak Log
BH - Bulk Handling	1 - Industry Kingsford Regional Estate	17 - Market Garden	36 - Rural Living Wasleys
CP - Caravan and Tourist Park	10 - Residential Kapunda	18 - Kapunda Fringe	37 - Freeling Centre
DCe - District Centre	11 - Residential Senior's Living	19 - Marananga Seppeltsfield Fringe	38 - Greenock Centre
H(C)KM - Historic (Conservation) Kapunda Mine	12 - Rural Agistment	2 - Hill Street Civic Kapunda	39 - Marananga Centre
In - Industry	2 - Barossa Valley Region	20 - Freeling Recreation	4 - Industry Freeling
In(BVR) - Industry (Barossa Valley Region)	3 - General Farming	21 - Gawler Belt Recreation	40 - Roseworthy Centre
Lln - Light Industry	4 - Roseworthy College	22 - Greenock Recreation	41 - Samuel Road Effluent Disposal Lagoons
MinEx - Mineral Extraction	5 - Seppeltsfield Winery	23 - Kapunda Recreation	5 - Industry Kapunda
PrPro - Primary Production	6 - Township Fringe	24 - Local Centre	6 - Industry Shea-oak Log
R - Residential	7 - Residential Gawler Belt	25 - Freeling Residential Character	7 - Kingsford North
RC - Residential Character	8 - Residential North West Kapunda	26 - Greenock Residential Character	8 - Kingsford South
Rec - Recreation	9 - Residential General	27 - Roseworthy Residential Character	9 - Moppa Road North Industry
RuL - Rural Living	Precinct	28 - Rural Living Allendale North	
SN - Suburban Neighbourhood	1 - Commercial Kapunda	29 - RuraL Living Freeling	
Se - Settlement	10 - Moppa Road South Industry	3 - Retail Kapunda	
T - Township	11 - Samuel Road	30 - Rural Living Greenock	
TA - Tourist Accommodation	12 - Light Industry Kapunda	31 - Rural Living Gawler Belt	
TCe - Town Centre	13 - Light Industry Roseworthy	32 - Rural Living Gawler Belt West	
UE - Urban Employment	14 - Gomersal	33 - Rural Living Kapunda	
	15 - Nuriootpa Plains	34 - Rural Living Roseworthy	





## **2019 Code Consultation Map**

Local government boundary

Cadastre

Refer to town map

Infrastructure Community Facilities People & Neighbourhoods - Residential Caravan and Tourist Park P&D Code Zones General Neighbourhood Residential Neighbourhood DRAFT Rural Settlement

P&D Code Zones

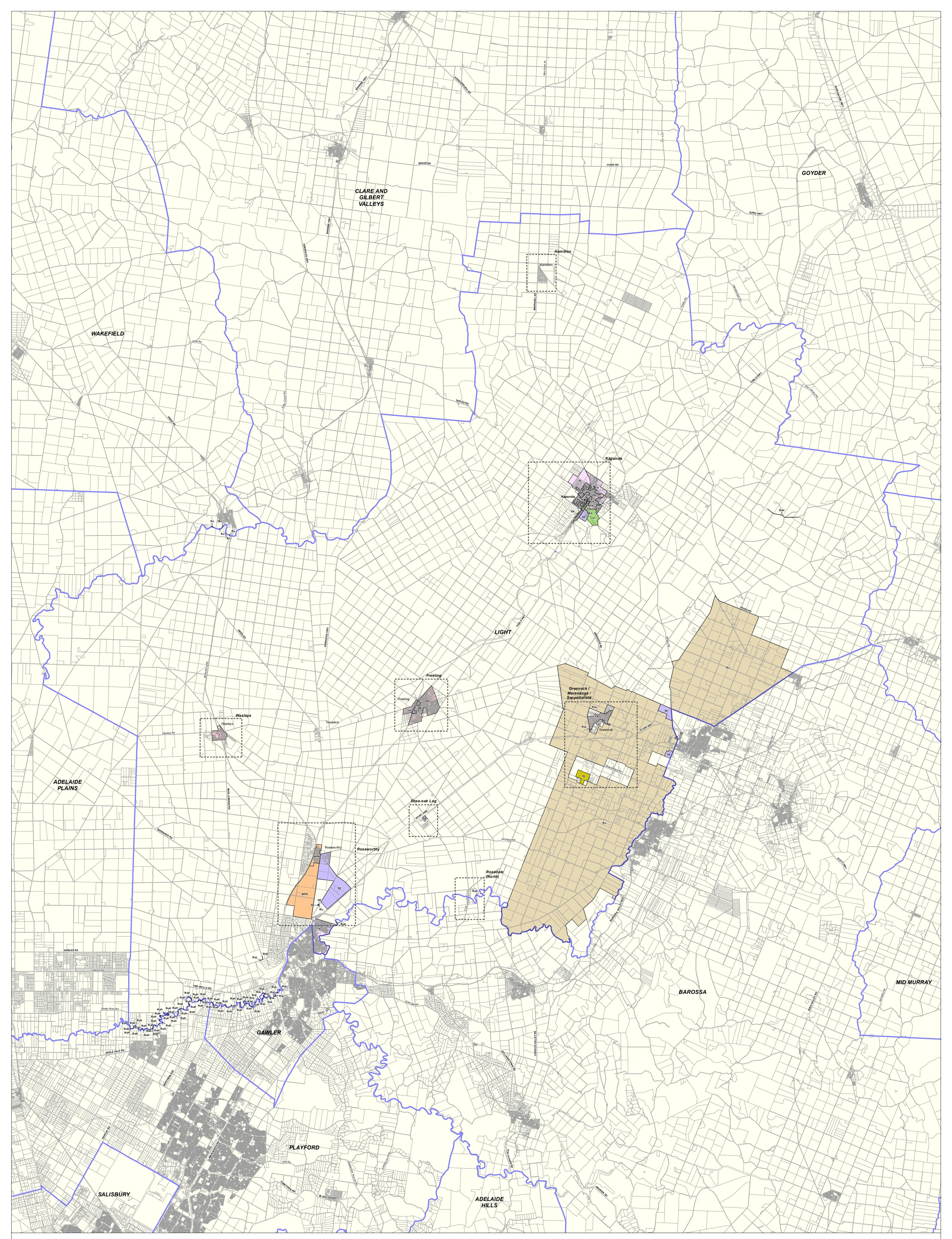
Suburban Neighbourhood Productive Economy - Mixed Use Township Main Street People & Neighbourhoods - Rural Infrastructure & Movement Systems Rural Living Productive Economy - Primary Industry Peri-Urban Productive Economy - Employment Rural Township Activity Centre Employment Rural Horticulture Employment (Bulk Handling) Resource Extraction Suburban Employment **Resilient Communities & Environment** Recreation Tourism Development

Ν 5100 metres 1700 3400 **Produced by** Department of Planning, Transport and Infrastructure Planning and Land Use Services GPO Box 1815 Adelaide SA 5001 www.sa.gov.au Lambert Conformal Conic Projection 30 September 2019 Compiled © Government of South Australia 2019 No part of this document may be reproduced, stored in a retrieval system, or transmitted in any form, or by any means, without the prior written permission of the publisher, Department of Planning, Transport and Infrastructure. While every reasonable effort has been made to ensure that this document is correct at the time of publication, the State of South Australia and its agencies, instrumentalities, employees and contractors disclaim any and all liability to any person in respect to anything or the consequence of anything done or omitted to be done in reliance upon the whole or any part of this document.

STRN Government of South Australia Department of Planning, Transport and Infrastructure

PLN ID: 5811

E - Employment E(BH) - Employment (Bulk Handling) GN - General Neighbourhood Inf - Infrastructure PU - Peri-Urban RE - Resource Extraction RN - Residential Neighbourhood Rec - Recreation Ru - Rural RuH - Rural Horticulture RuL - Rural Living RuS - Rural Settlement SE - Suburban Employment SN - Suburban Neighbourhood TAC - Township Activity Centre TD - Tourism Development TMS - Township Main Street

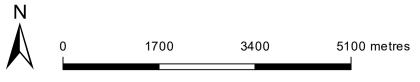






## **2020 Updated Code Consultation Map**

P&D Code Zones	Productive Economy - Employment	Rural Horticulture
People & Neighbourhoods - Residential	Township Activity Centre	Resilient Communities & Environment
Established Neighbourhood	Employment	Conservation
Master Planned Neighbourhood	Strategic Employment	Local government boundary
Neighbourhood	Tourism Development	Cadastre
Township	Productive Economy - Mixed Use	Refer to town map
People & Neighbourhoods - Rural	Township Main Street	
Rural Living	Productive Economy - Primary Industry	
	Rural	



Produced byAttorney-General's Department<br/>Planning and Land Use Services<br/>GPO Box 1815 Adelaide SA 5001<br/>www.sa.gov.auProjectionLambert Conformal Conic

Compiled4 November 2020

© Government of South Australia 2020 No part of this document may be reproduced, stored in a retrieval system, or transmitted in any form, or by any means, without the prior written permission of the publisher, the Attorney-General's Department.

While every reasonable effort has been made to ensure that this document is correct at the time of publication, the State of South Australia and its agencies, instrumentalities, employees and contractors disclaim any and all liability to any person in respect to anything or the consequence of anything done or omitted to be done in reliance upon the whole or any part of this document.



PLN ID: 5811

<b>V</b> PlanSA	TRANSITION TABLE – Light Regional Council				
Current Development Plan Zone	Current Development Plan Policy Area	Current Development Plan Precinct	Consultation November 2019 Code Proposal	Consultation November 2020 Code Proposal	Planning & Design Code Subzone
Bulk Handling			Employment (Bulk Handling)	Employment (Bulk Handling)	
Caravan and Tourist Park			Caravan and Tourist Park	Caravan and Tourist Park	
District Centre		Commercial Kapunda 1	Township Activity Centre	Township Main Street	
District Centre		Hill Street Civic Kapunda 2	Community Facilities	Township Main Street	
District Centre		Retail Kapunda 3	Township Main Street	Township Main Street	
Historic (Conservation) Kapunda Mine			General Neighbourhood	Established Neighbourhood	
Industry	Industry Kingsford Regional Estate Policy Area 1	Kingsford North Precinct 7	Employment	Strategic Employment	
Industry	Industry Kingsford Regional Estate Policy Area 1	Kingsford South Precinct 8	Employment	Employment	
Industry		Industry Freeling Precinct 4	Employment	Strategic Employment	
Industry		Industry Kapunda Precinct 5	Employment	Strategic Employment	
Industry		Industry Shea-oak Log Precinct 6	Employment	Strategic Employment	
Industry (Barossa Valley Region)		Moppa Road North Industry Precinct 9	Employment	Strategic Employment	
Industry (Barossa Valley Region)		Moppa Road South Industry Precinct 10	Employment	Strategic Employment	
Industry (Barossa Valley Region)		Samuel Road Precinct 11	Employment	Strategic Employment	
Light Industry		Light Industry Kapunda Precinct 12	Suburban Employment	Employment	
Light Industry		Light Industry Roseworthy Precinct 13	Employment	Strategic Employment	
Mineral Extraction			Resource Extraction	Resource Extraction	
Primary Production	Barossa Valley Region	Gomersal	Peri-urban	Rural	
Primary Production	Barossa Valley Region	Nuriootpa Plains	Peri-urban	Rural	
Primary Production	Barossa Valley Region	Samuel Road Effluent Disposal Lagoons	Infrastructure	Infrastructure	

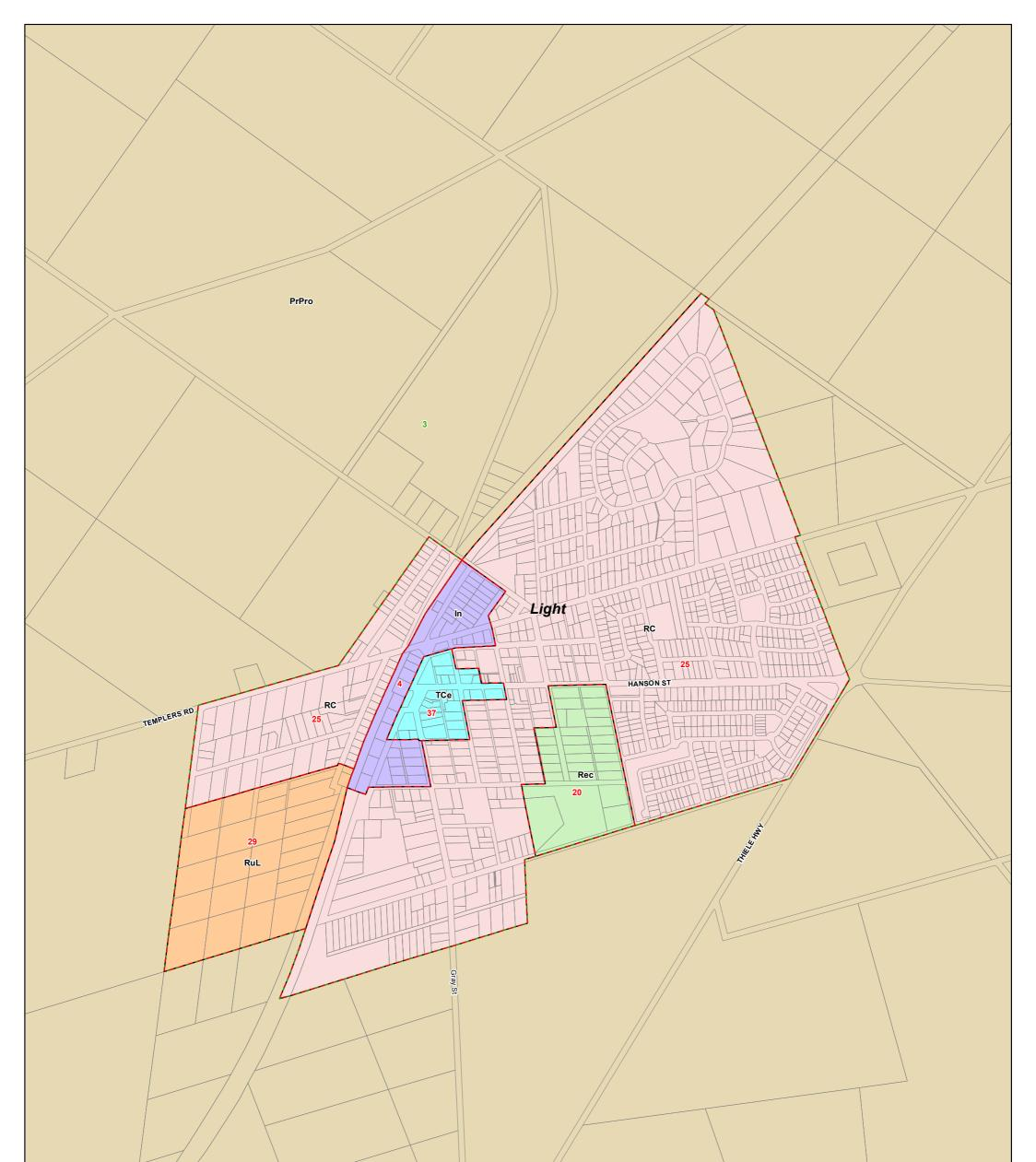


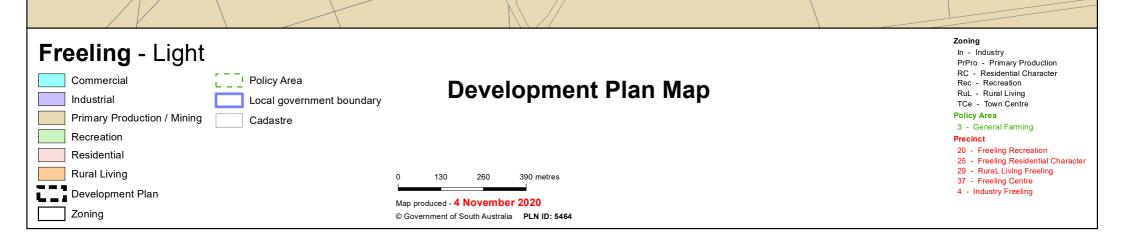
Image: PlanSA       TRANSITION TABLE – Light Regional Council       Image: State Planning Commission					
Current Development Plan Zone	Current Development Plan Policy Area	Current Development Plan Precinct	Consultation November 2019 Code Proposal	Consultation November 2020 Code Proposal	Planning & Design Code Subzone
Primary Production	General Farming	Horticulture	Rural Horticulture	Rural Horticulture	
Primary Production	General Farming	Market Garden	Rural Horticulture	Rural Horticulture	
Primary Production	General Farming		Rural	Rural	
Primary Production	Roseworthy College		Rural	Rural	
Primary Production	Seppeltsfield Winery		Peri-urban	Tourism Development	
Primary Production	Township Fringe	Kapunda Fringe	Rural	Rural	
Primary Production	Township Fringe	Marananga Seppeltsfield Fringe	Rural	Rural	
Recreation		Freeling Recreation	Recreation	Recreation	
Recreation		Gawler Belt Recreation	Recreation	Recreation	
Recreation		Greenock Recreation	Recreation	Recreation	
Recreation		Kapunda Recreation	Recreation	Recreation	
Residential	Residential Gawler Belt	Local Centre	Township Activity Centre	Township Activity Centre	
Residential	Residential Gawler Belt		Suburban Neighbourhood	Neighbourhood	
Residential	Residential General		General Neighbourhood	Neighbourhood	
Residential	Residential Kapunda		General Neighbourhood	Established Neighbourhood	
Residential	Residential North West Kapunda		General Neighbourhood	Neighbourhood	
Residential	Residential Senior's Living		Residential Neighbourhood	Neighbourhood	
Residential Character		Freeling Residential Character	Suburban Neighbourhood	Established Neighbourhood	
Residential Character		Greenock Residential Character	Suburban Neighbourhood	Established Neighbourhood	
Residential Character		Roseworthy Residential Character	Suburban Neighbourhood	Master Planned Neighbourhood	
Rural Living	Rural Agistment		Rural Living	RuralLiving	Animal Husbandry
Rural Living		Rural Living Allendale North	Rural Living	RuralLiving	
Rural Living		RuraL Living Freeling	Rural Living	RuralLiving	
Rural Living		Rural Living Gawler Belt	Rural Living	RuralLiving	
Rural Living		Rural Living Gawler Belt West	Rural Living	Rural Living	

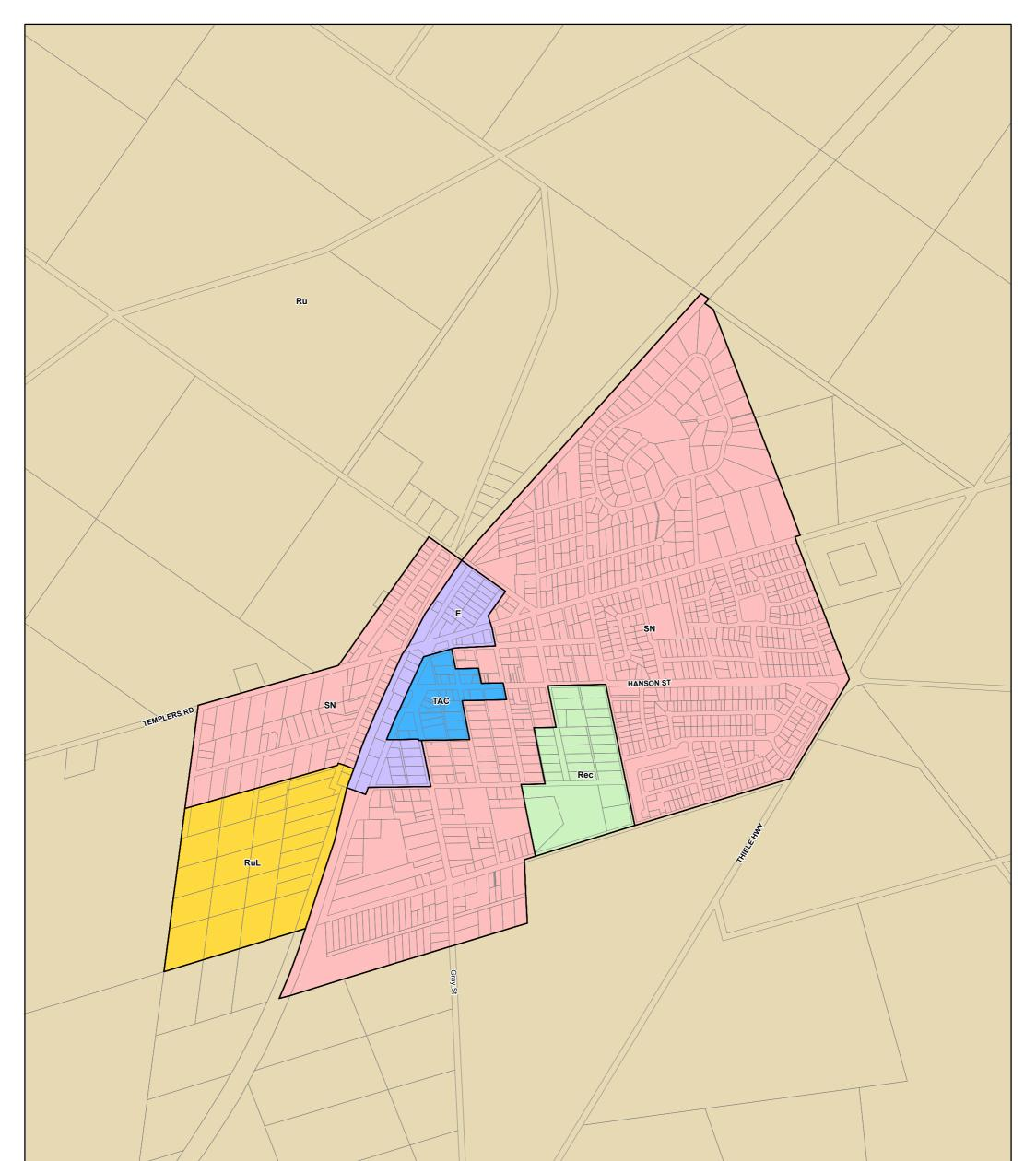
🖣 PlanSA	TRA	TRANSITION TABLE – Light Regional Council		
Current Development Plan Zone	Current Development Plan Policy Area	Current Development Plan Precinct	Consultation November 2019 Code Proposal	Consultation No 2020 Code Pro
RuralLiving		Rural Living Greenock	Rural Living	RuralLiving
RuralLiving		Rural Living Kapunda	Rural Living	Rural Living
RuralLiving		Rural Living Roseworthy	RuralLiving	RuralLiving
RuralLiving		Rural Living Shea-oak Log	RuralLiving	Rural Living
RuralLiving		Rural Living Wasleys	RuralLiving	RuralLiving
Settlement			Rural Settlement	Rural Settlement
Suburban Neighbourhood			General Neighbourhood	Master Planned Neighbourh
Tourist Accommodation			Tourism Development	Tourism Development
Town Centre		Freeling Centre	Township Activity Centre	Township Activity Centre
Town Centre		Greenock Centre	Township Activity Centre	Township Activity Centre
Town Centre		Marananga Centre 39	Township Activity Centre	Township Activity Centre
Town Centre		Roseworthy Centre	Township Activity Centre	Township Activity Centre
Township			Township Activity Centre	Township
Urban Employment			Employment	Strategic Employment

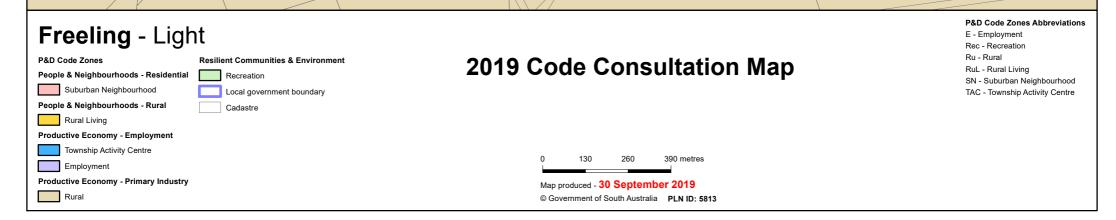


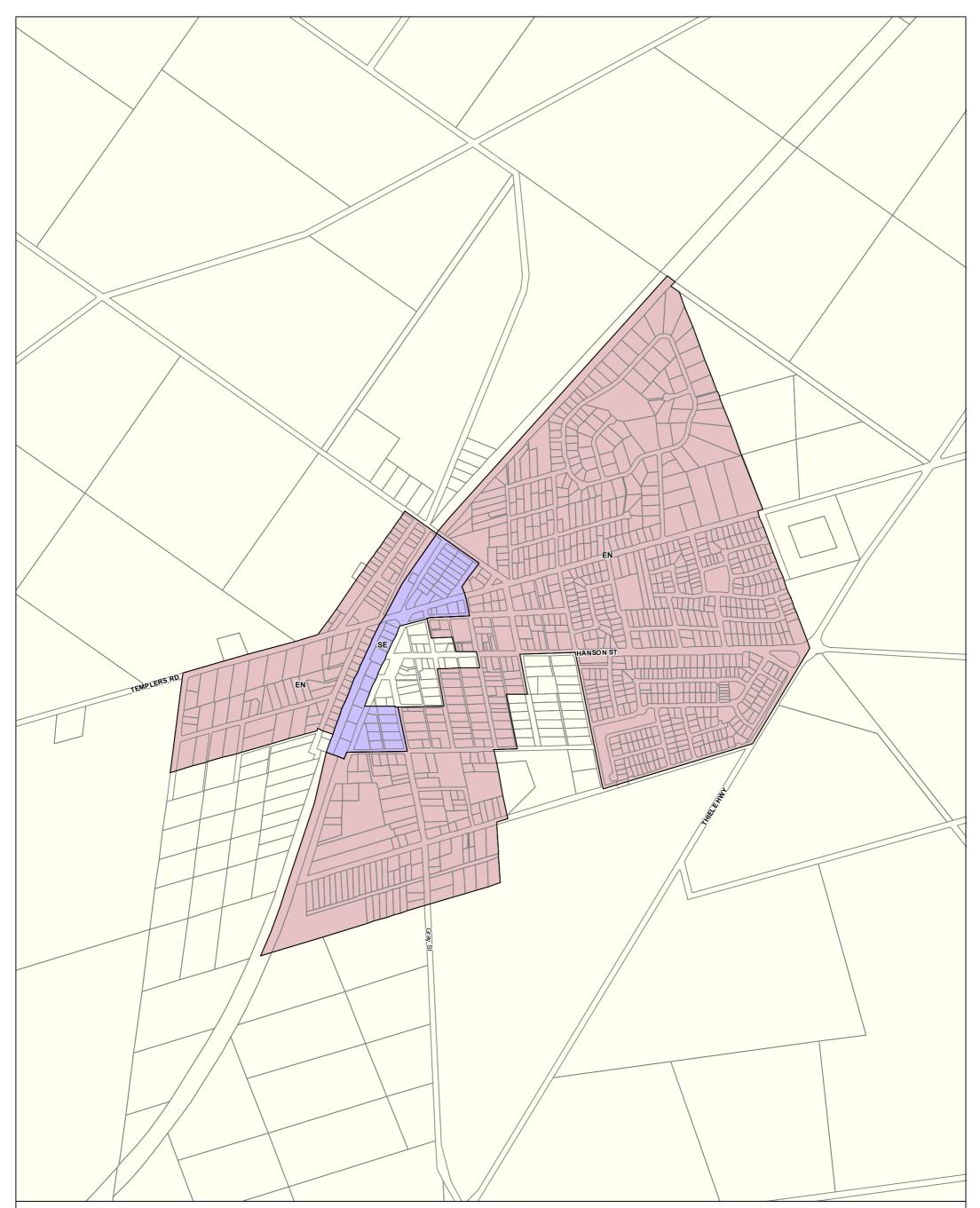
November<br/>ProposalPlanning &<br/>Design Code<br/>SubzoneImage: state state











### P&D Code Zones - Freeling - Light DRAFT

P&D Code Zones

People & Neighbourhoods - Residential

Established Neighbourhood

Productive Economy - Employment

Strategic Employment

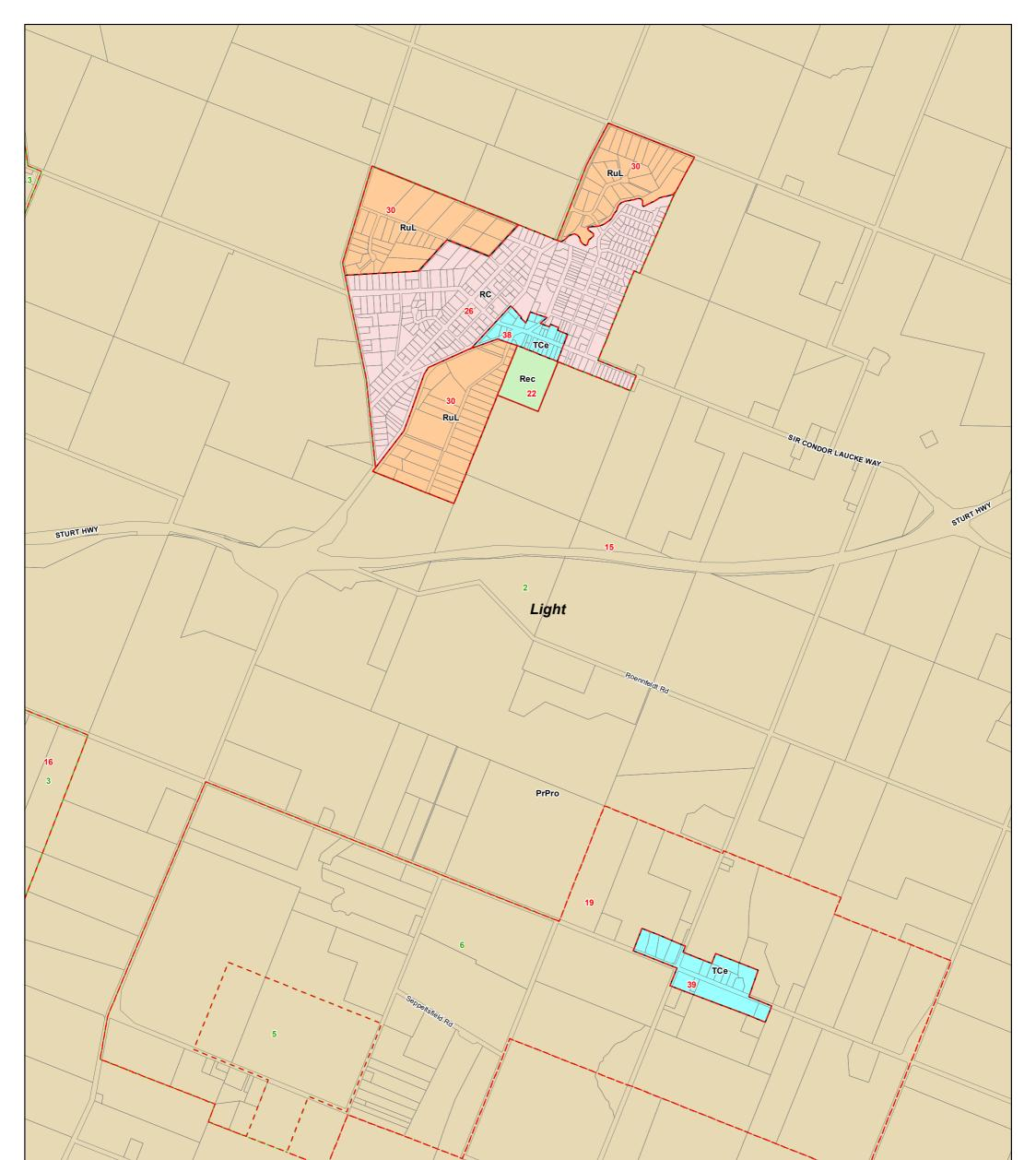
Local government boundary

Cadastre

### 2020 Updated Code Consultation Map



Map produced by AGD Planning and Land Use Services. Compiled 4 November 2020 © Government of South Australia PLN ID: 5813 **P&D Code Zones Abbreviations** EN - Established Neighbourhood SE - Strategic Employment



### Greenock / Marananga / Seppeltsfield - Light

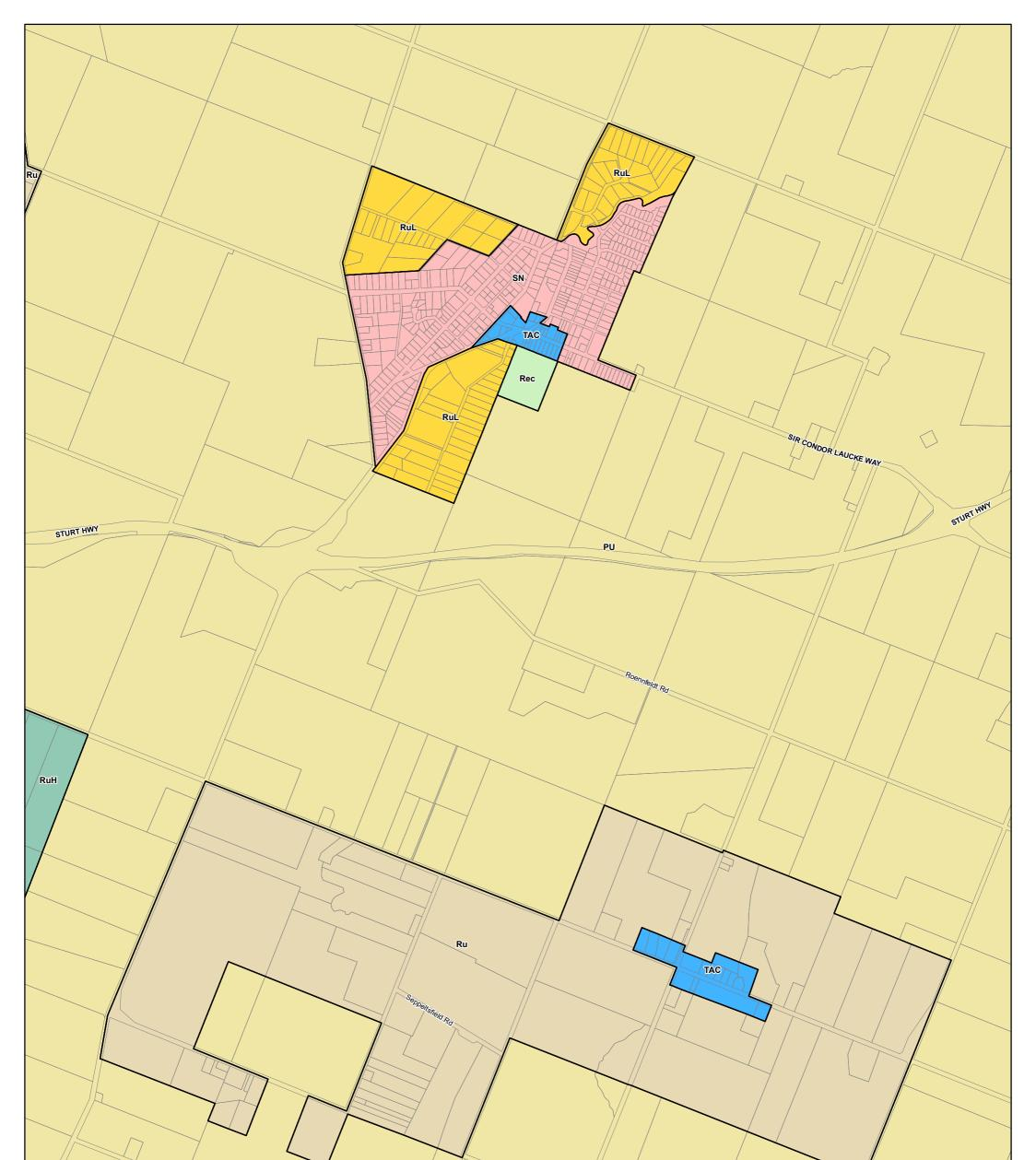


14

### **Development Plan Map**



Zoning PrPro - Primary Production RC - Residential Character Rec - Recreation RuL - Rural Living TCe - Town Centre Policy Area 2 - Barossa Valley Region 3 - General Farming 5 - Seppeltsfield Winery 6 - Township Fringe Precinct 14 - Gomersal	26 - Greenock Residential Character 30 - Rural Living Greenock 38 - Greenock Centre 39 - Marananga Centre
15 - Nuriootpa Plains	
16 - Horticulture	
<ul><li>19 - Marananga Seppeltsfield Fringe</li><li>22 - Greenock Recreation</li></ul>	



### Greenock / Marananga / Seppeltsfield - Light

P&D Code Zones
People & Neighbourhoods - Residential
Suburban Neighbourhood
People & Neighbourhoods - Rural
Rural Living
Productive Economy - Employment
Township Activity Centre
Productive Economy - Primary Industry
Peri-Urban

Rural

Recreation
Local government boundary
Cadastre

**Resilient Communities & Environment** 

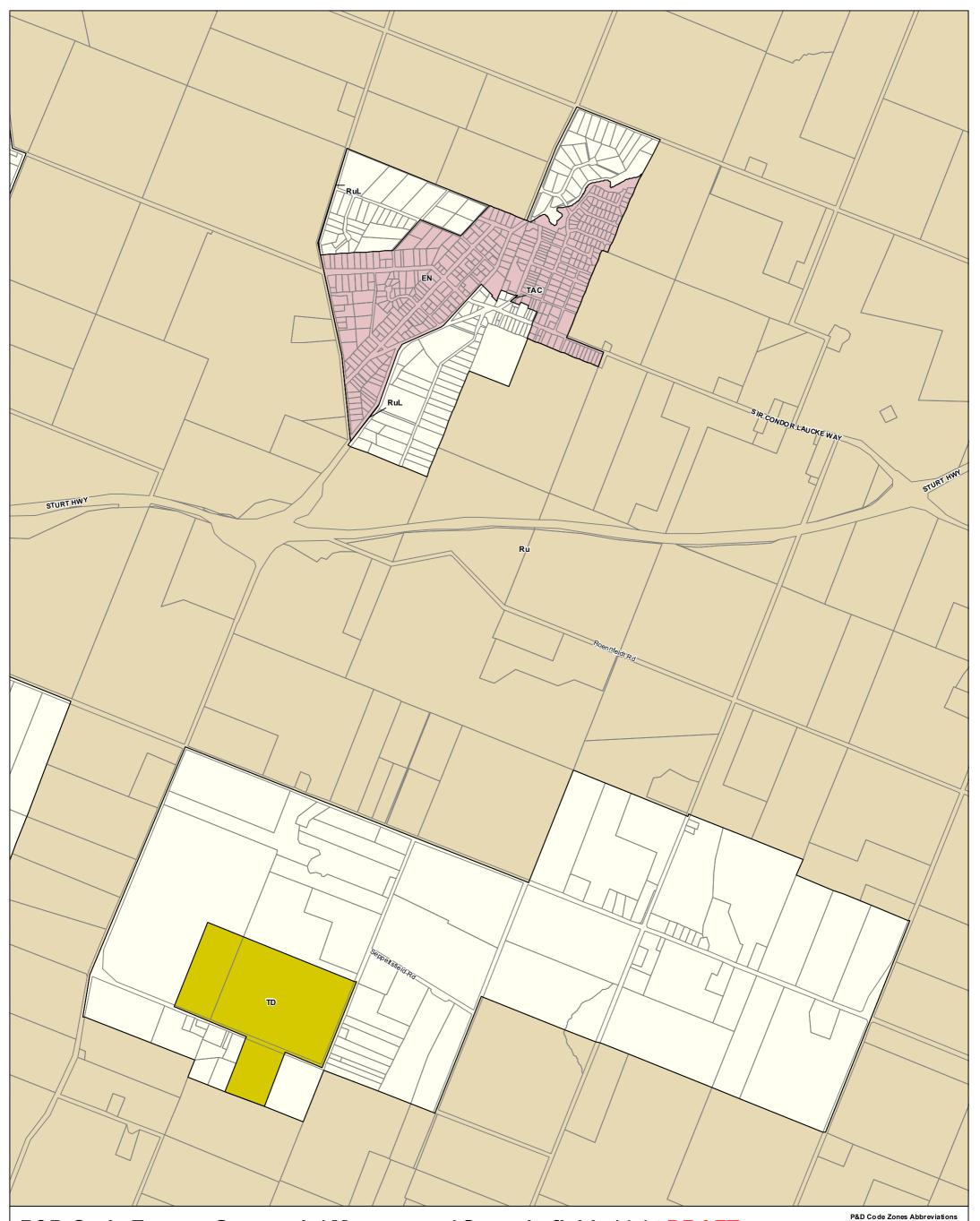
Rural Horticulture

### 2019 Code Consultation Map



#### P&D Code Zones Abbreviations

PU - Peri-Urban Rec - Recreation Ru - Rural RuH - Rural Horticulture RuL - Rural Living SN - Suburban Neighbourhood TAC - Township Activity Centre



### P&D Code Zones - Greenock / Marananga / Seppeltsfield - Light DRAFT

EN - Established Neighbourhood Ru - Rural RuL - Rural Living TAC - Township Activity Centre

TD - Tourism Development

Peopl	e & Neighbourhoods - Residential
	Established Naighbourbood

Cadastre

	Established	Neighbourhood
--	-------------	---------------

People & Neighbourhoods - Rural

Rural Living

P&D Code Zones

#### Productive Economy - Employment



Tourism Development

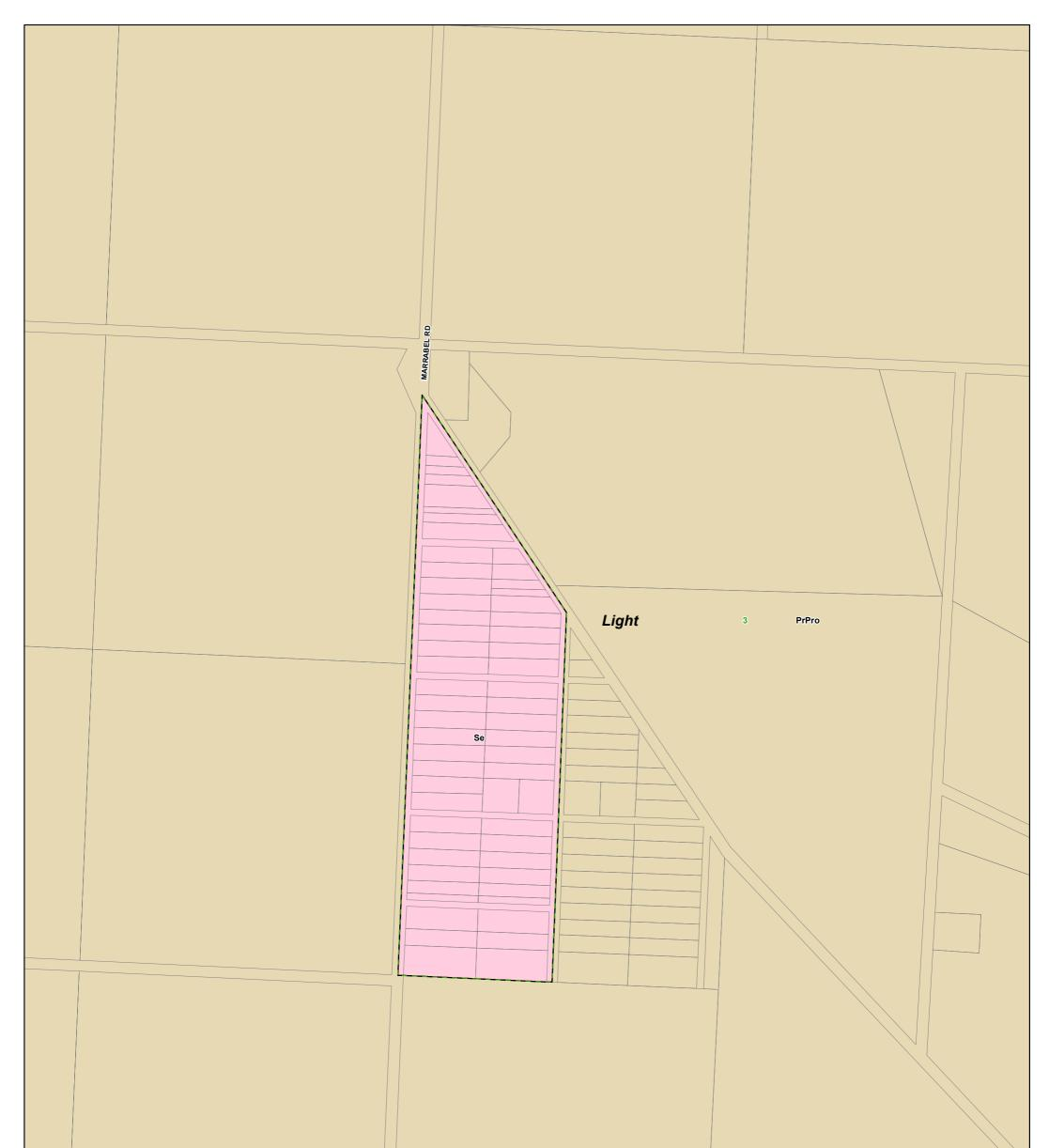
#### Productive Economy - Primary Industry



Local government boundary

### 2020 Updated Code Consultation Map

0	190	380	570 metres
1			







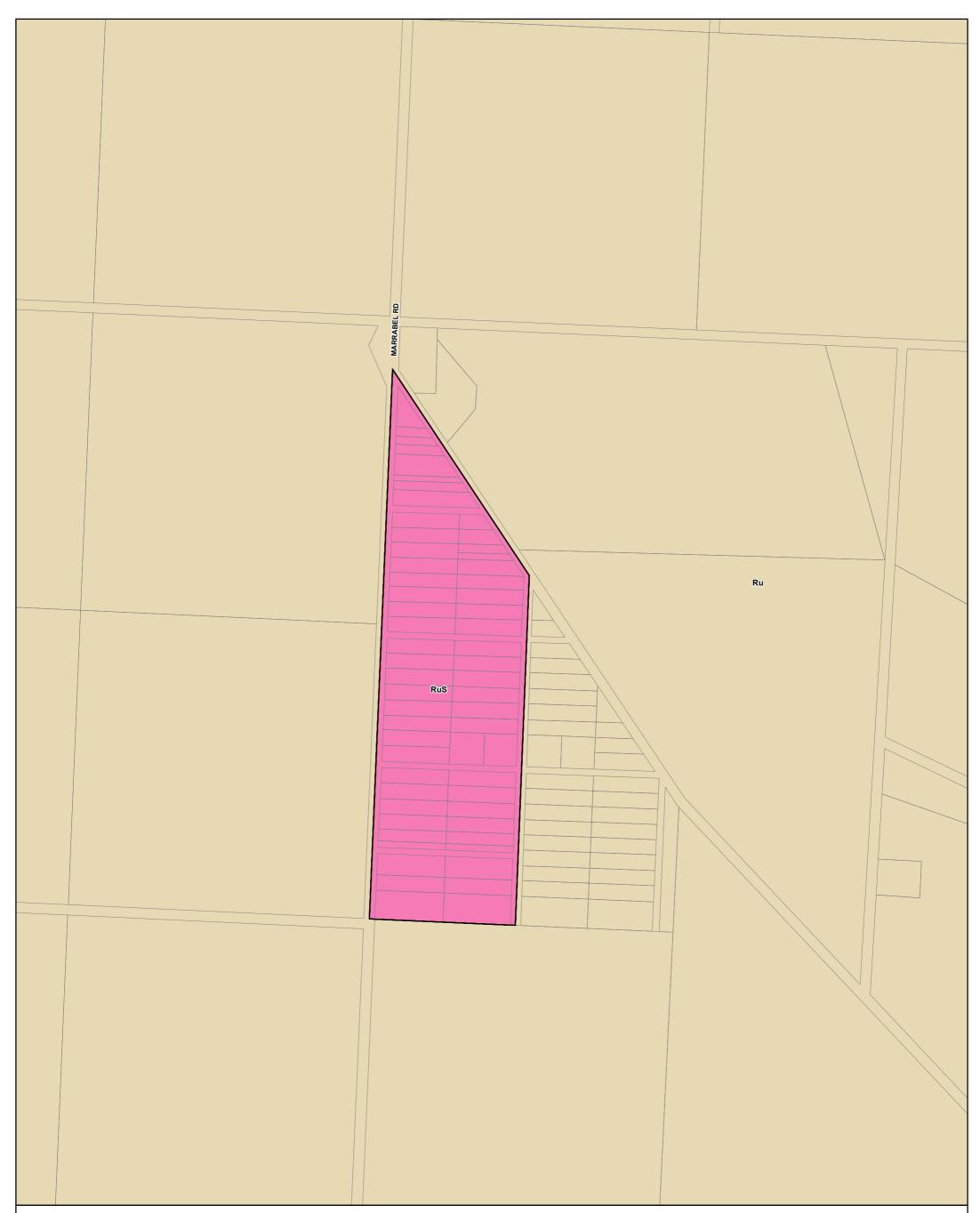
Local government boundary

Cadastre

### **Development Plan Map**



Map produced - 4 November 2020 © Government of South Australia PLN ID: 5464



### Hamilton - Light

P&D Code Zones

People & Neighbourhoods - Residential

Rural Settlement

Productive Economy - Primary Industry



Local government boundary

Cadastre

### 2019 Code Consultation Map



Map produced - **30 September 2019** © Government of South Australia PLN ID: 5813 **P&D Code Zones Abbreviations** Ru - Rural RuS - Rural Settlement

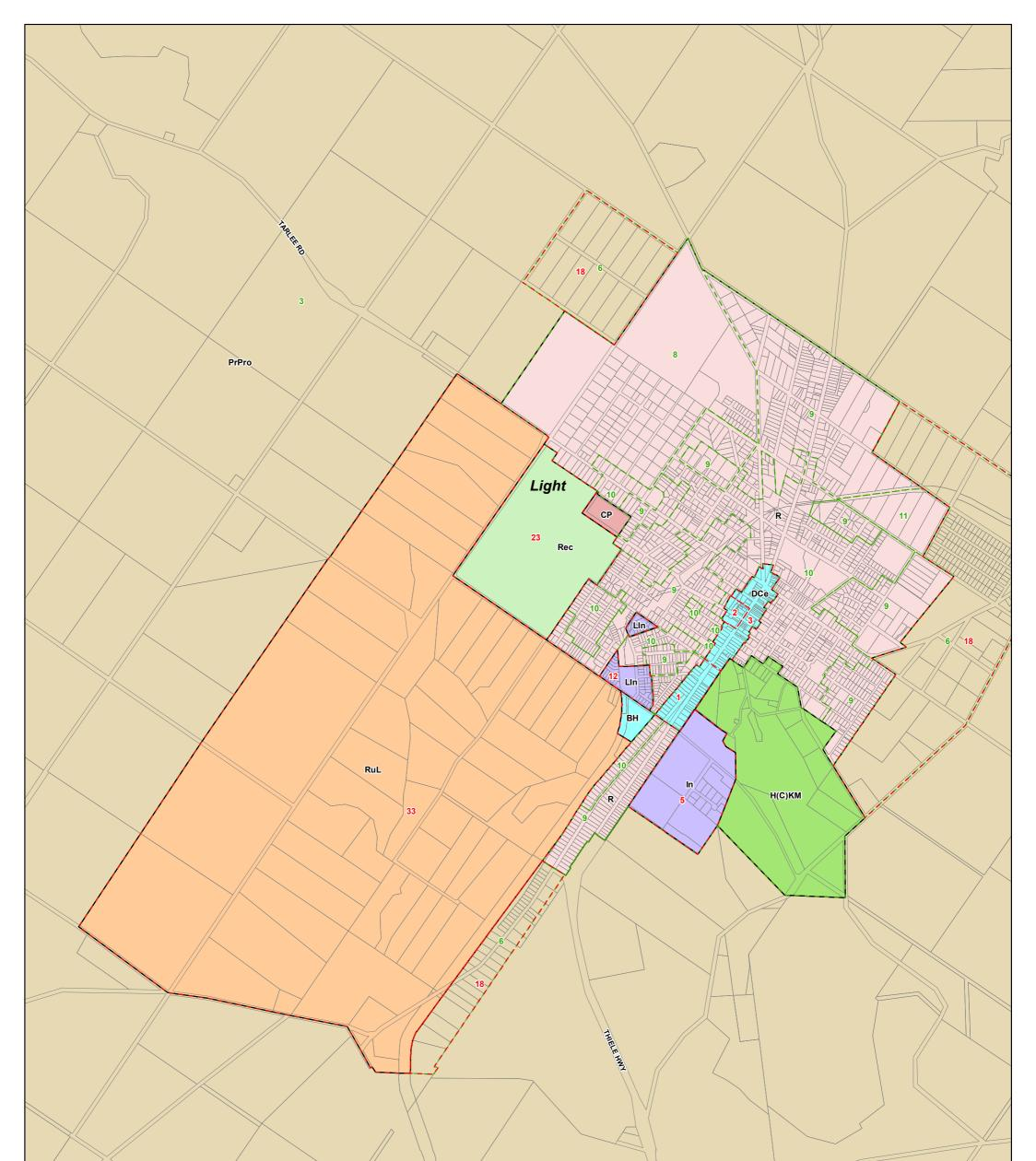


### P&D Code Zones - Hamilton - Light DRAFT

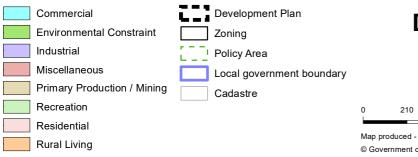
Local government boundary

### 2020 Updated Code Consultation Map





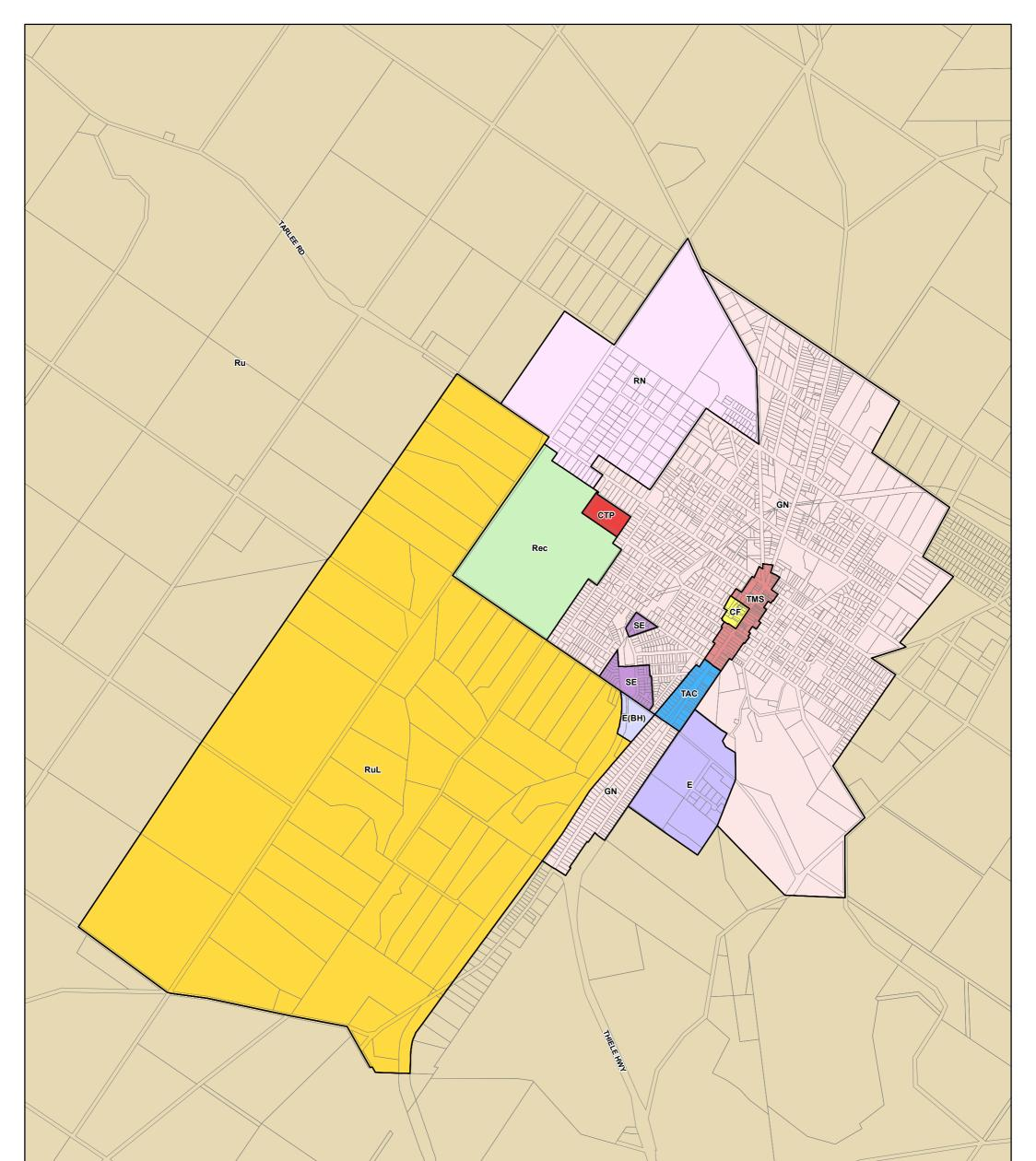




### **Development Plan Map**



Zoning	9 - Residential General
BH - Bulk Handling	Precinct
CP - Caravan and Tourist Park	1 - Commercial Kapunda
DCe - District Centre	12 - Light Industry Kapunda
H(C)KM - Historic (Conservation) Kapunda Mine	18 - Kapunda Fringe
In - Industry	2 - Hill Street Civic Kapunda
LIn - Light Industry	23 - Kapunda Recreation
PrPro - Primary Production	3 - Retail Kapunda
R - Residential	33 - Rural Living Kapunda
Rec - Recreation	5 - Industry Kapunda
RuL - Rural Living	
Policy Area	
10 - Residential Kapunda	
11 - Residential Senior's Living	
3 - General Farming	
6 - Township Fringe	
8 - Residential North West Kapunda	



### Kapunda - Light

P&D Code Zones Infrastructure & Movement Systems Community Facilities People & Neighbourhoods - Residential Caravan and Tourist Park General Neighbourhood Residential Neighbourhood People & Neighbourhoods - Rural Rural Living

 Productive Economy - Employment

 ystems
 Township Activity Centre

 Employment

 Residential
 Employment (Bulk Handling)

 rk
 Suburban Employment

 Productive Economy - Mixed Use

 cod
 Township Main Street

 Rural
 Productive Economy - Primary Industry

Resilient Communities & Environment

#### Local government boundary

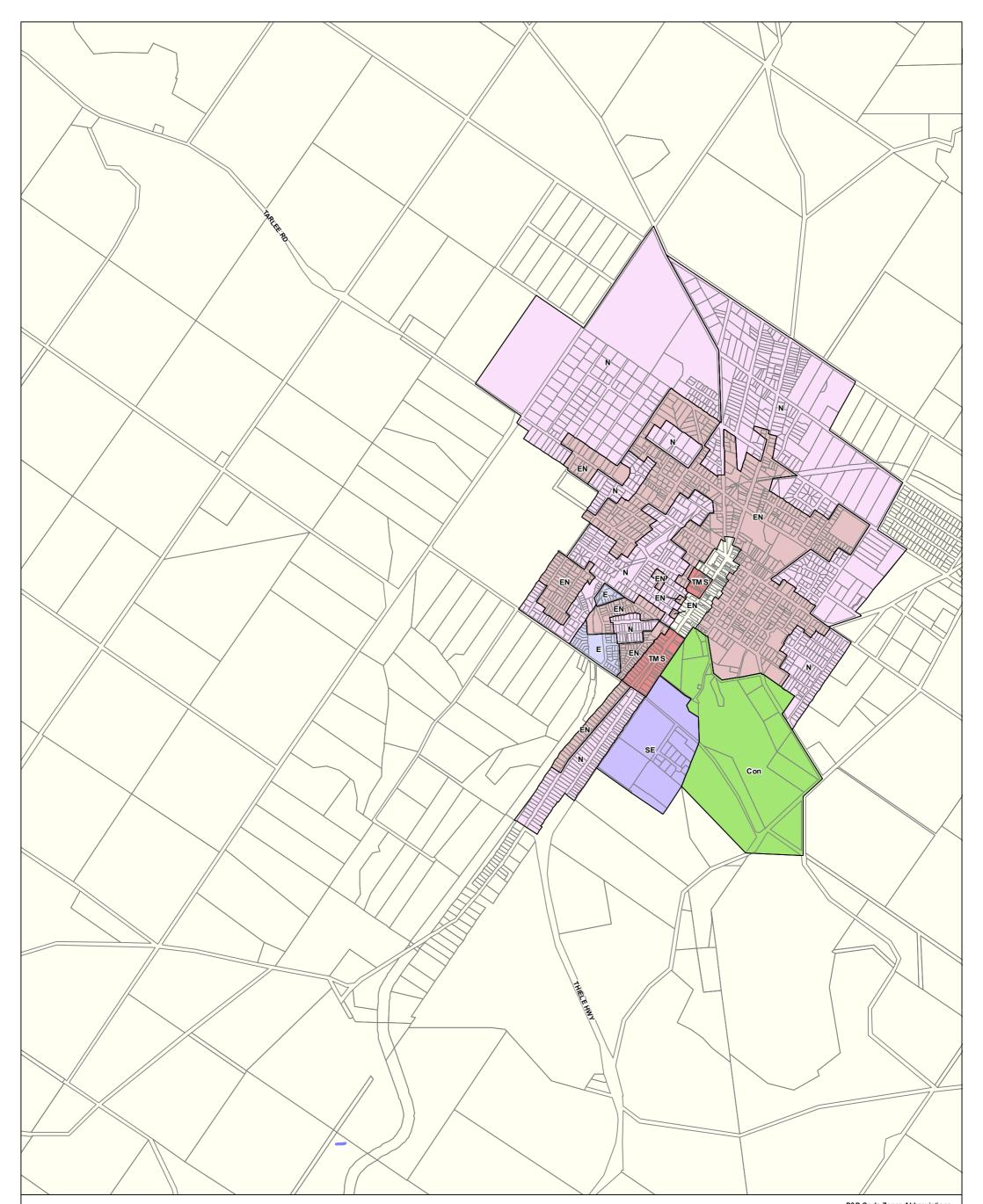
Cadastre

### 2019 Code Consultation Map

#### CF - Community Facilities CTP - Caravan and Tourist Park E - Employment E(BH) - Employment (Bulk Handling) GN - General Neighbourhood RN - Residential Neighbourhood Rec - Recreation Ru - Rural RuL - Rural Living SE - Suburban Employment TAC - Township Activity Centre TMS - Township Main Street

P&D Code Zones Abbreviations

0	210	420	630 metres
Map pr	oduced - 30	Septemb	er 2019
© Gove	ernment of S	outh Australia	PLN ID: 5813



## P&D Code Zones - Kapunda - Light DRAFT

P&D Code Zones

Local government boundary Cadas tre

People & Neighbourhoods	- Residential
-------------------------	---------------

Established Neighbourhood	
---------------------------	--

Nationale a combine and
Neiahbourhood

#### Productive Economy - Employment



Strategic Employment

#### Productive Economy - Mixed Use

Township Main Street

Resilient Communities & Environment

Conservation

### 2020 Updated Code Consultation Map

0	210	420	630 metres
1			

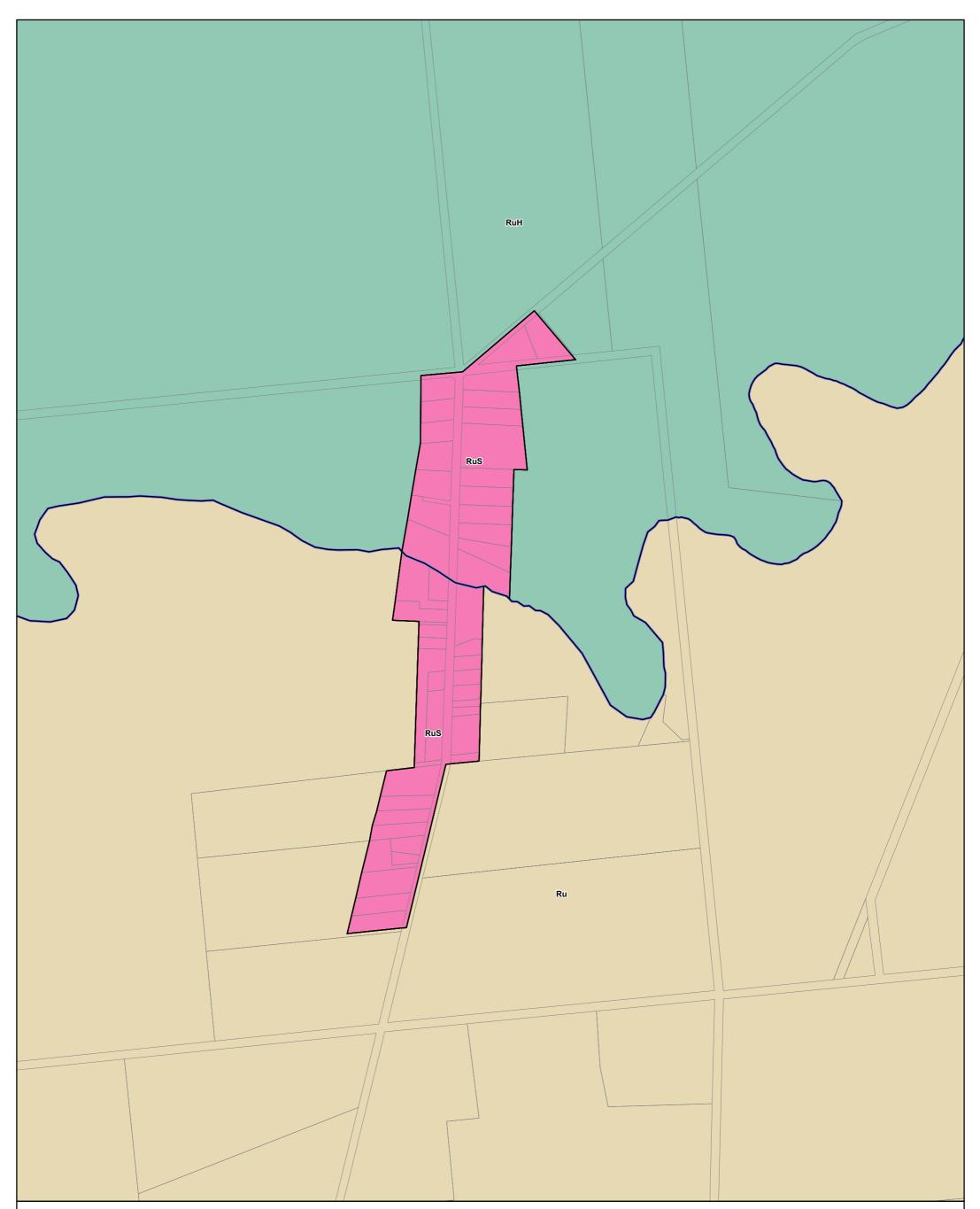
Map produced by AGD Planning and Land Use Services. Compiled 4 November 2020 © Government of South Australia PLN ID: 5813

#### **P&D Code Zones Abbreviations** Con - Conservation E - Employment

#### EN - Established Neighbourhood N - Neighbourhood

SE - Strategic Employment

TMS - Township Main Street



### Rosedale (North) - Light

P&D Code Zones

People & Neighbourhoods - Residential

Rural Settlement

Productive Economy - Primary Industry



Rural Horticulture

Local government boundary

Cadastre

### 2019 Code Consultation Map



Map produced - **30 September 2019** © Government of South Australia PLN ID: 5813 P&D Code Zones Abbreviations Ru - Rural RuH - Rural Horticulture RuS - Rural Settlement



### P&D Code Zones - Rosedale (North) - Light DRAFT

P&D Code Zones Abbreviations RuH - Rural Horticulture

P&D Code Zones

Productive Economy - Primary Industry

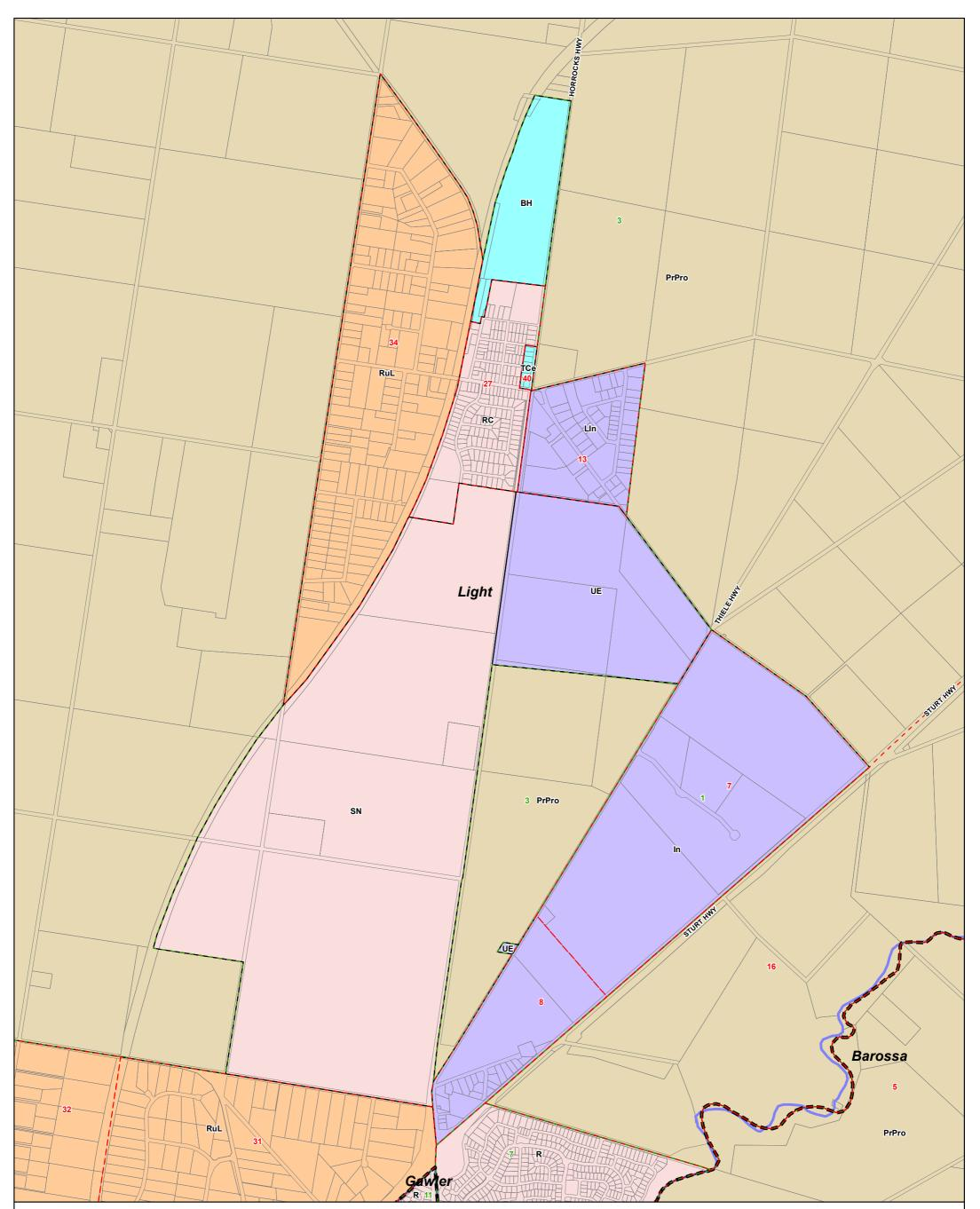
Rural Horticulture

Local government boundary

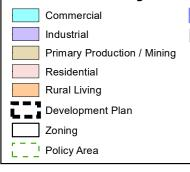
Cadastre

### 2020 Updated Code Consultation Map





### Roseworthy - Light



#### Local government boundary

Cadastre

### **Development Plan Map**



© Government of South Australia PLN ID: 5464

### **Zoning** BH - Bulk Handling In - Industry LIn - Light Industry PrPro - Primary Production R - Residential RC - Residential Character RuL - Rural Living SN - Suburban Neighbourhood TCe - Town Centre UE - Urban Employment Policy Area

### Industry Kingsford Regional Estate Willaston Residential

- 3 General Farming7 Residential Gawler Belt

#### Precinct

- 13
   Light Industry Roseworthy

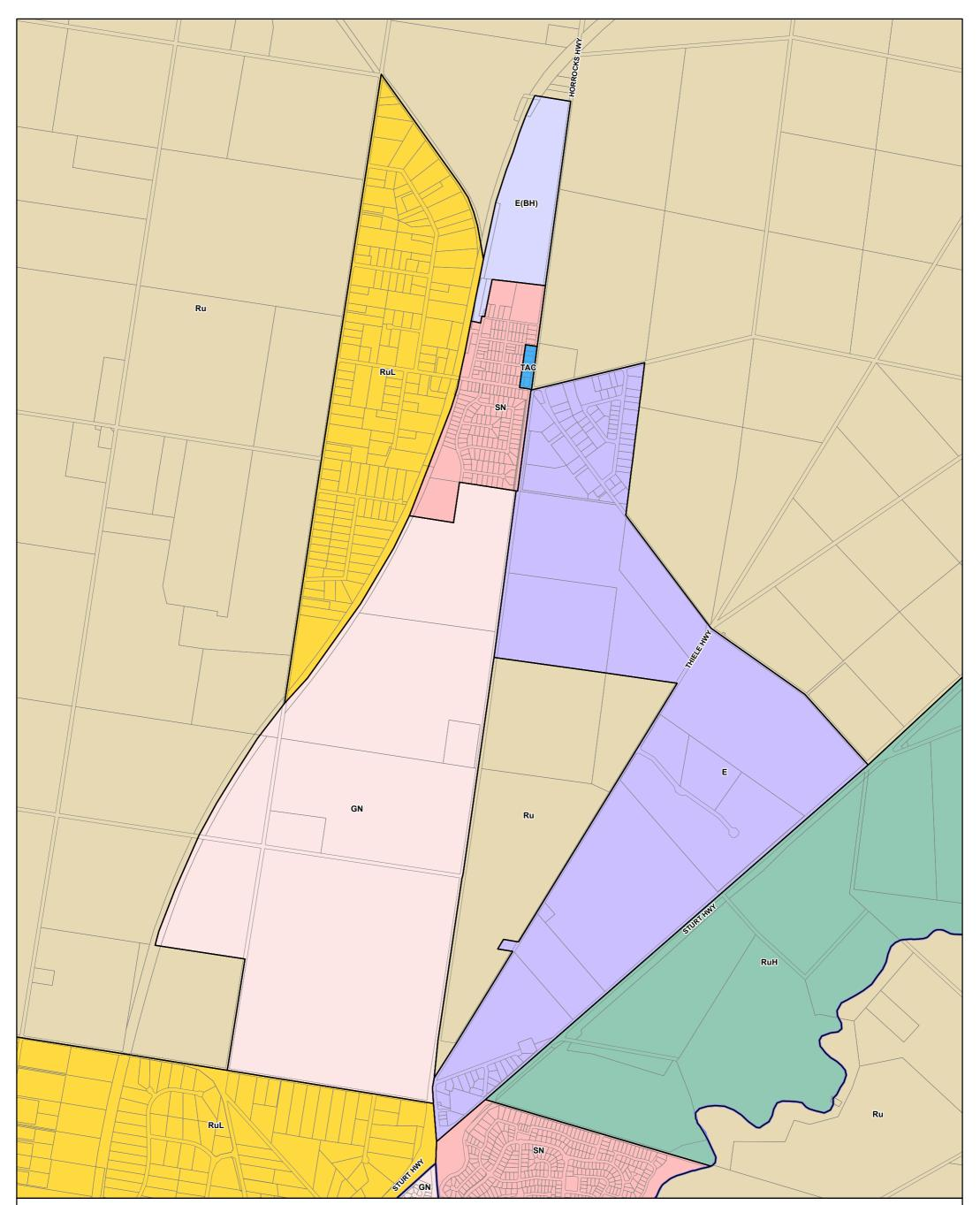
   16
   Horticulture

   27
   Roseworthy Residential Character

   31
   Rural Living Gawler Belt

   32
   Rural Living Gawler Belt West
- 34 Rural Living Roseworthy
- 40 Roseworthy Centre

- 5 Concordia7 Kingsford North8 Kingsford South



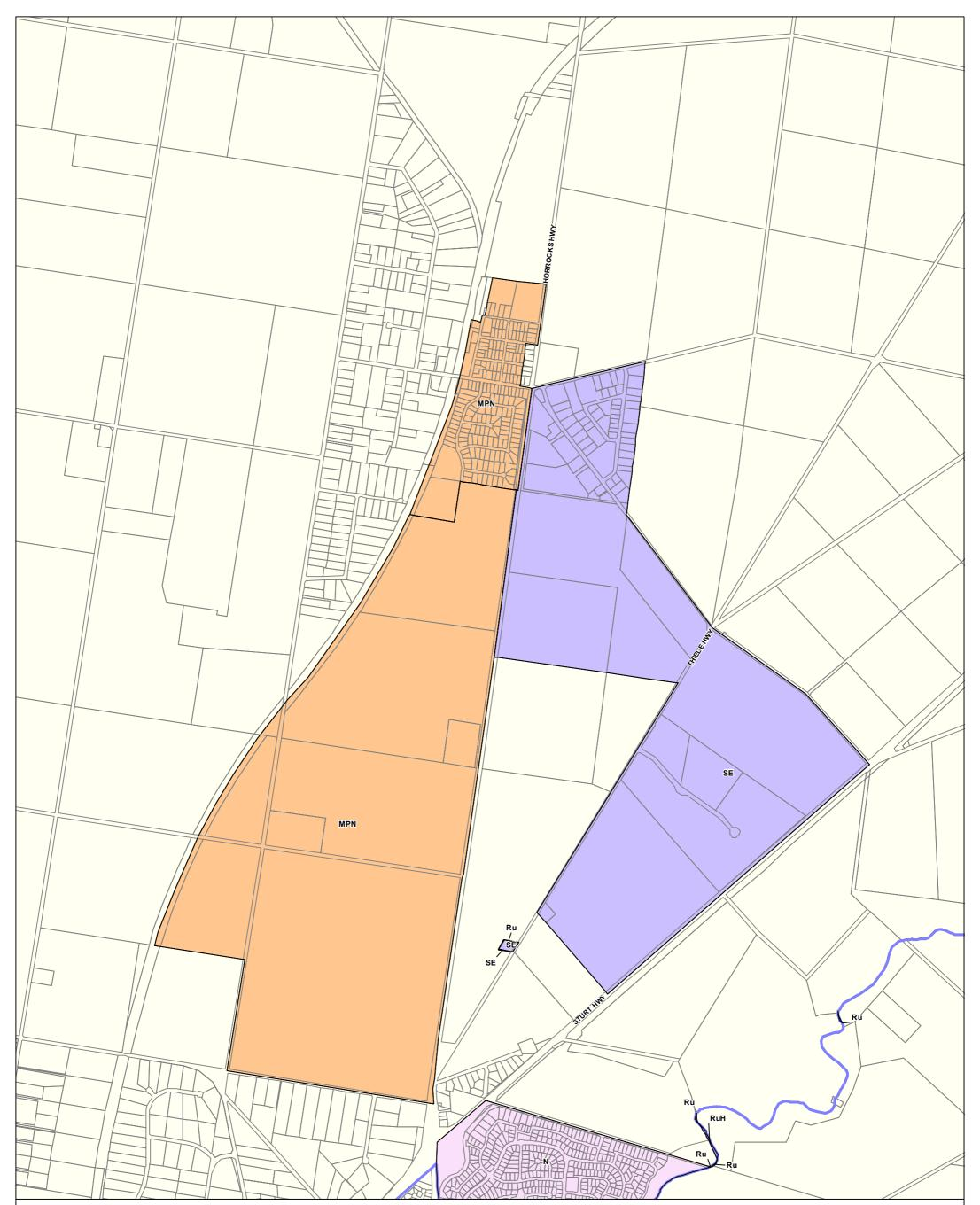
### Roseworthy - Light



### 2019 Code Consultation Map

#### P&D Code Zones Abbreviations E - Employment E(BH) - Employment (Bulk Handling) GN - General Neighbourhood Ru - Rural RuH - Rural Horticulture RuL - Rural Living SN - Suburban Neighbourhood TAC - Township Activity Centre

0	210	420	630 metres
Map p	roduced - 30	Septemb	oer 2019
© Gov	ernment of S	PLN ID: 5813	



### P&D Code Zones - Roseworthy - Light DRAFT

P&D Code Zones

People & Neighbourhoods - Residential

Master Planned Neighbourhood

Neighbourhood

Productive Economy - Employment

Strategic Employment

#### Productive Economy - Primary Industry

Rura
------

Rural Horticulture

Local government boundary

Cadastre

### 2020 Updated Code Consultation Map

0	210	420	630 metres

Map produced by AGD Planning and Land Use Services. Compiled 4 November 2020 © Government of South Australia PLN ID: 5813

#### P&D Code Zones Abbreviations

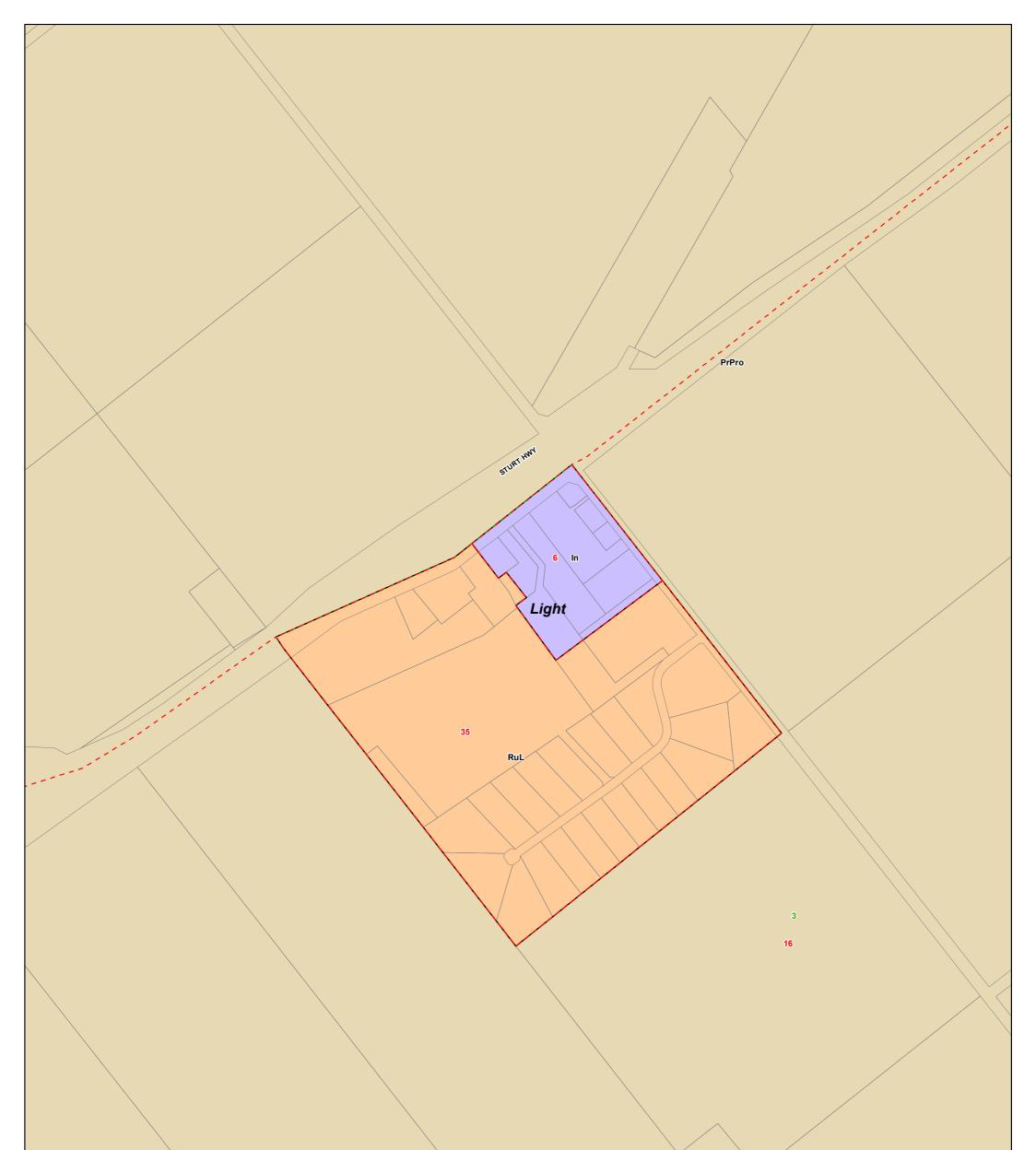
MPN - Master Planned Neighbourhood

N - Neighbourhood

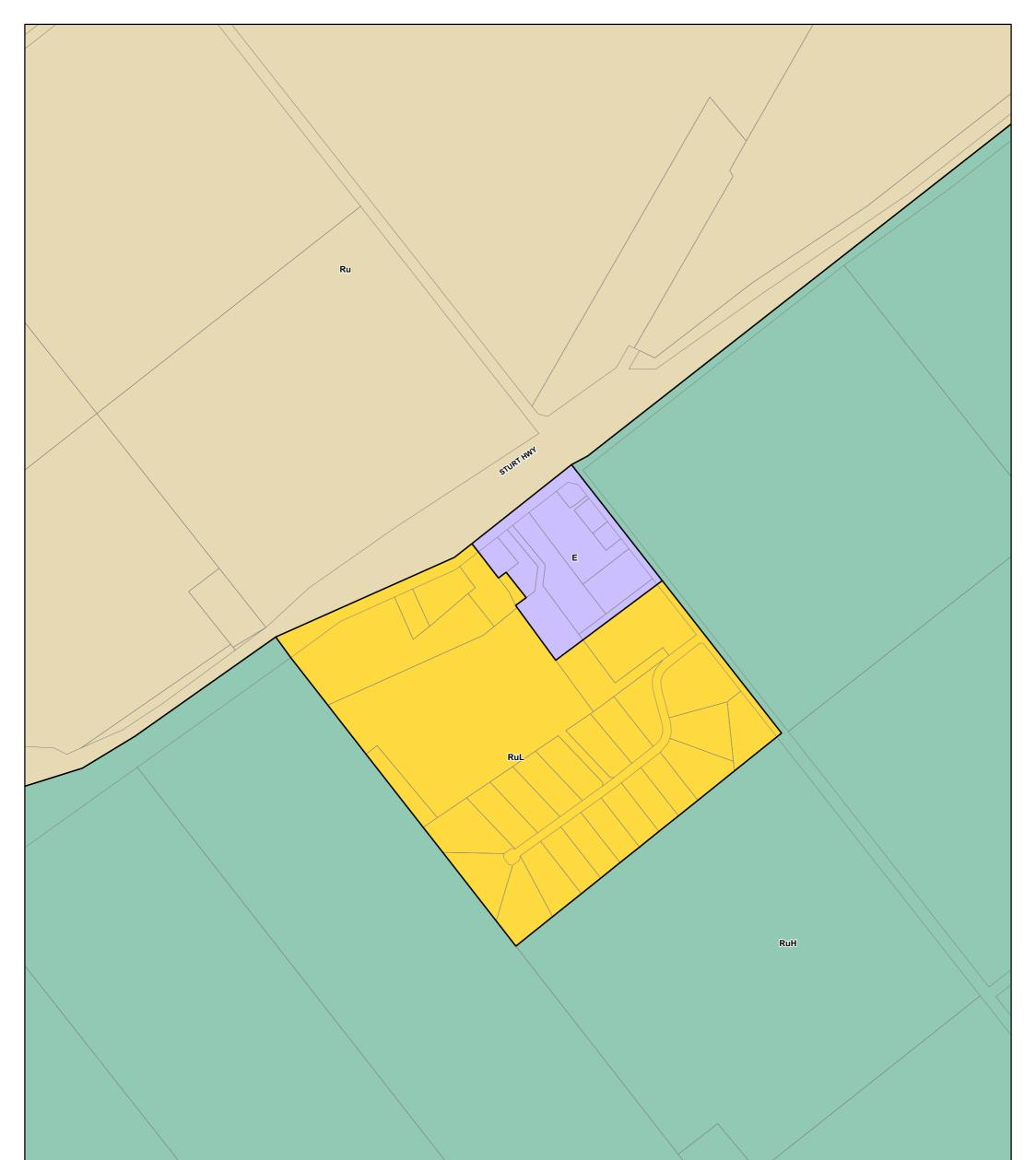
Ru - Rural

RuH - Rural Horticulture

SE - Strategic Employment







### Shea-oak Log - Light

P&D Code Zones

People & Neighbourhoods - Rural

Rural Living

Productive Economy - Employment

Employment

Productive Economy - Primary Industry



Rural Horticulture

Local government boundary

Cadastre

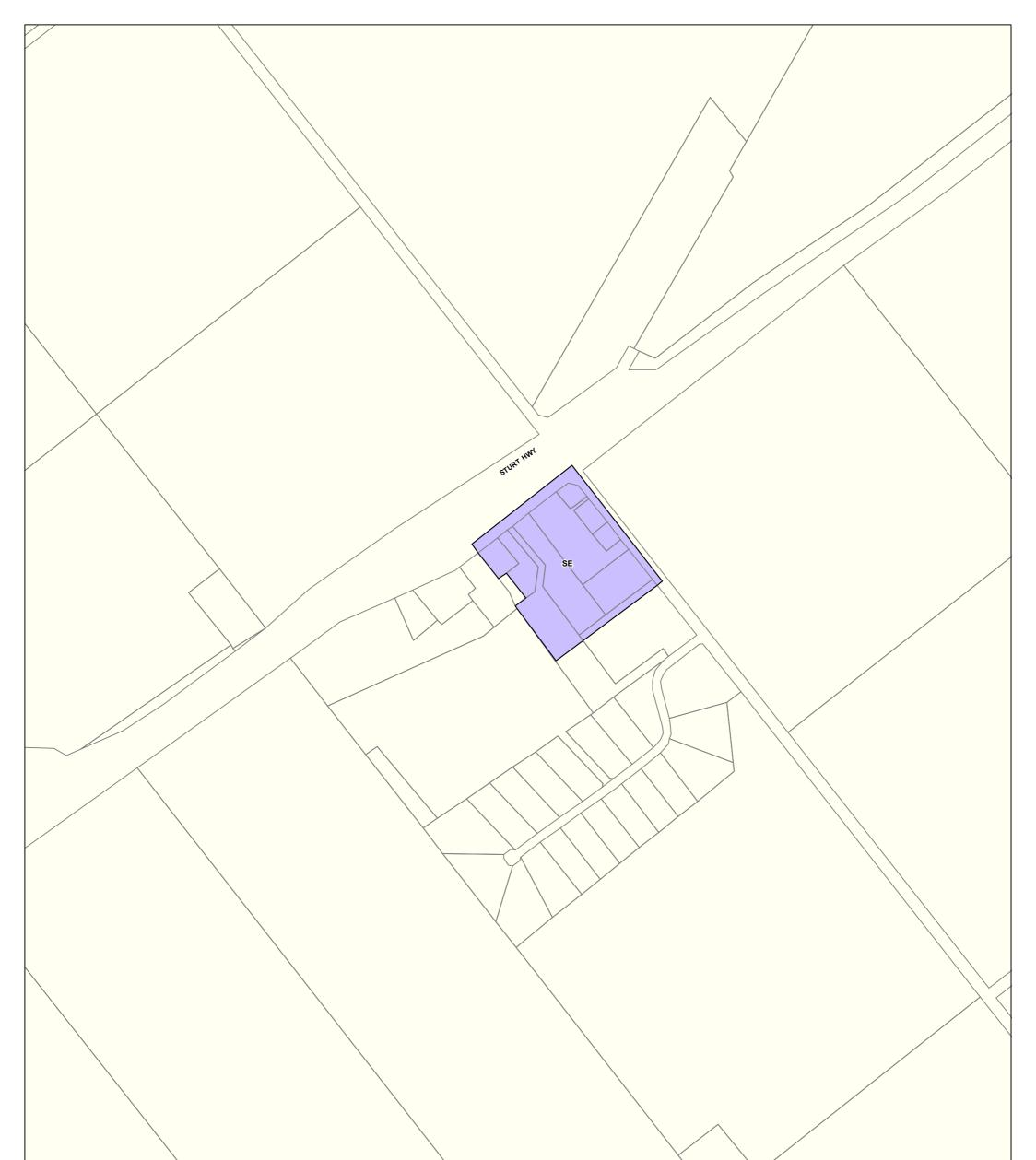
### 2019 Code Consultation Map

P&D Code Zones Abbreviations E - Employment Ru - Rural RuH - Rural Horticulture

RuL - Rural Living



© Government of South Australia PLN ID: 5813



### P&D Code Zones - Shea-oak Log - Light DRAFT

P&D Code Zones Abbreviations

SE - Strategic Employment

P&D Code Zones

Productive Economy - Employment

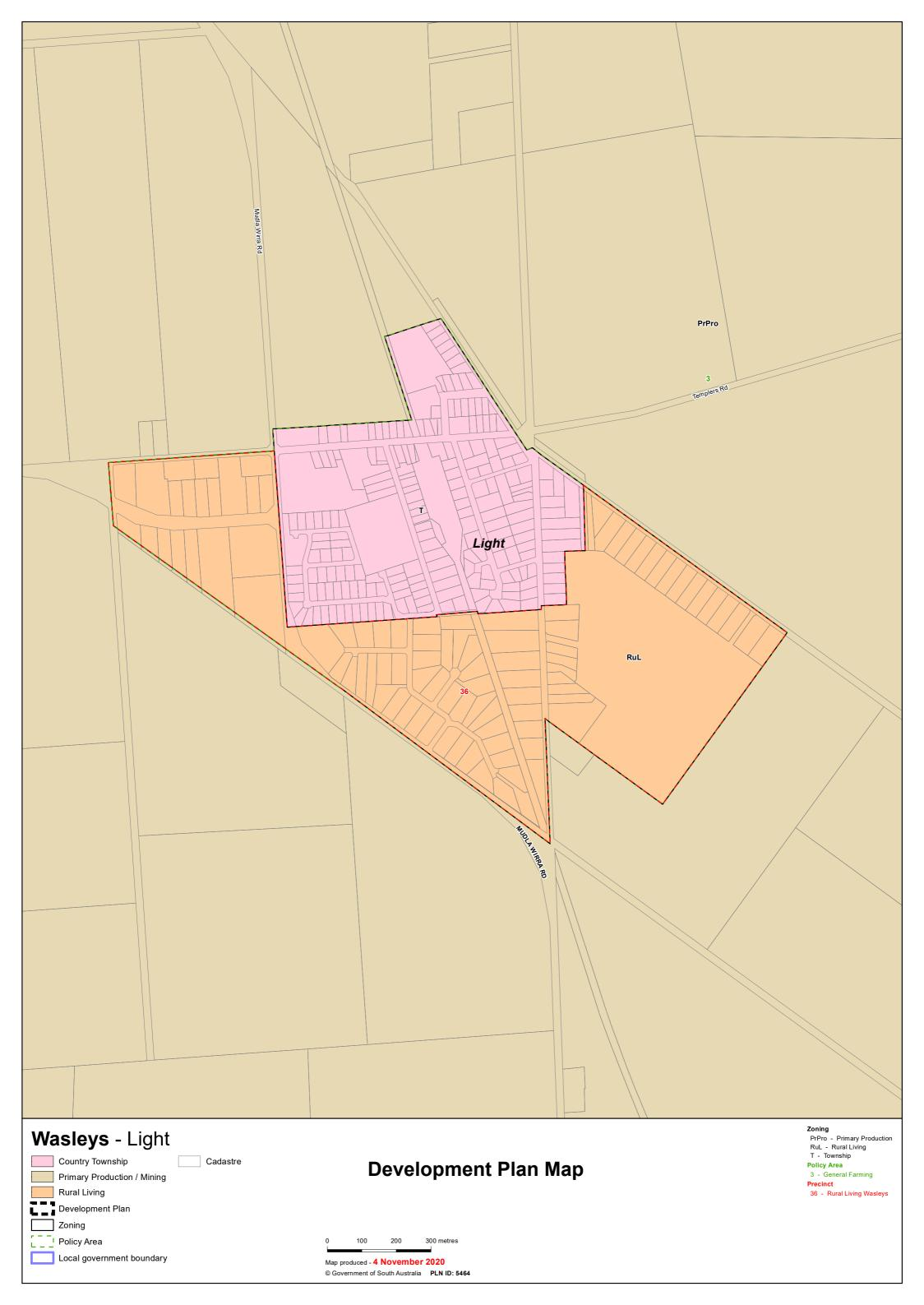
Strategic Employment	
----------------------	--

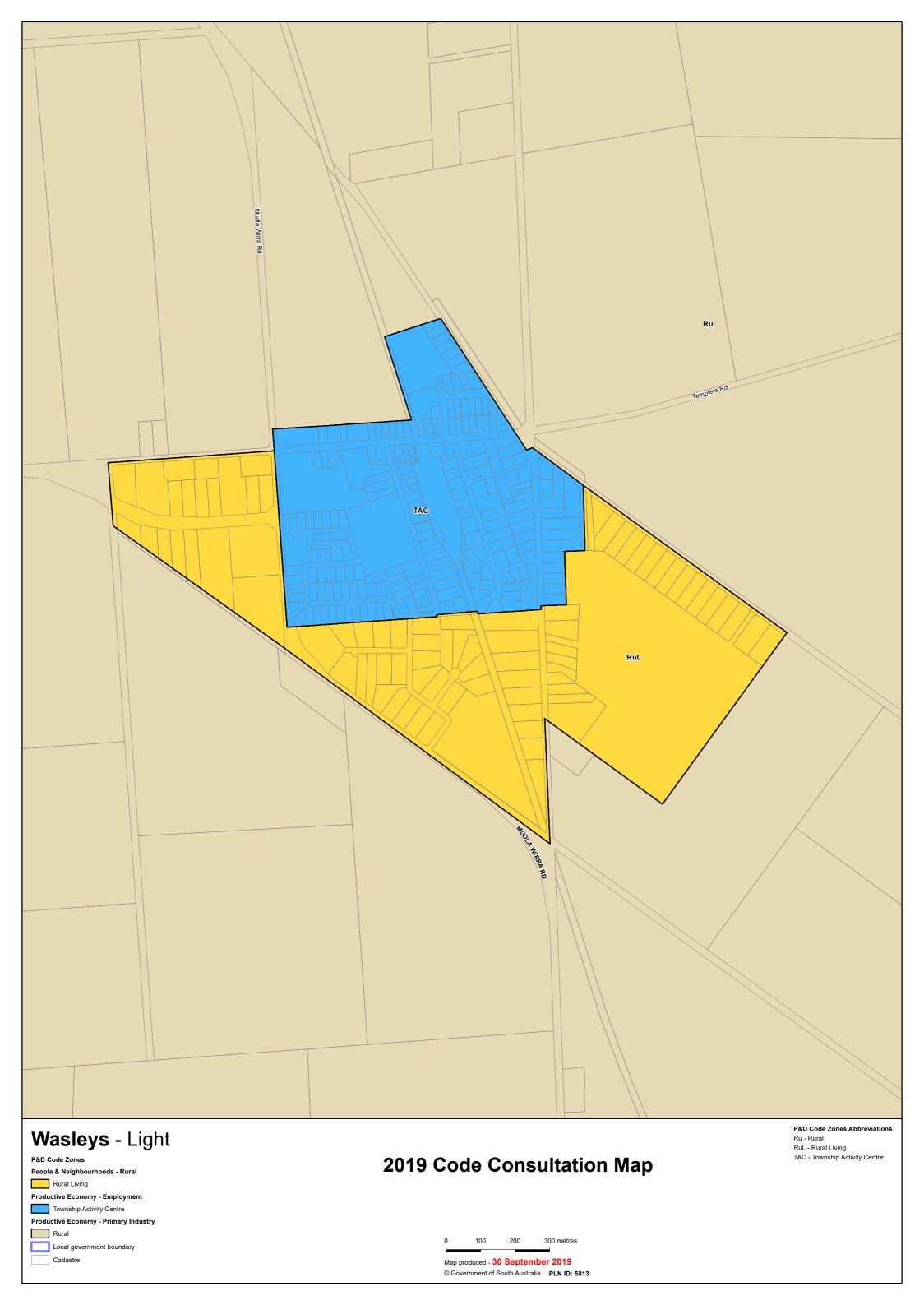
Local government boundary

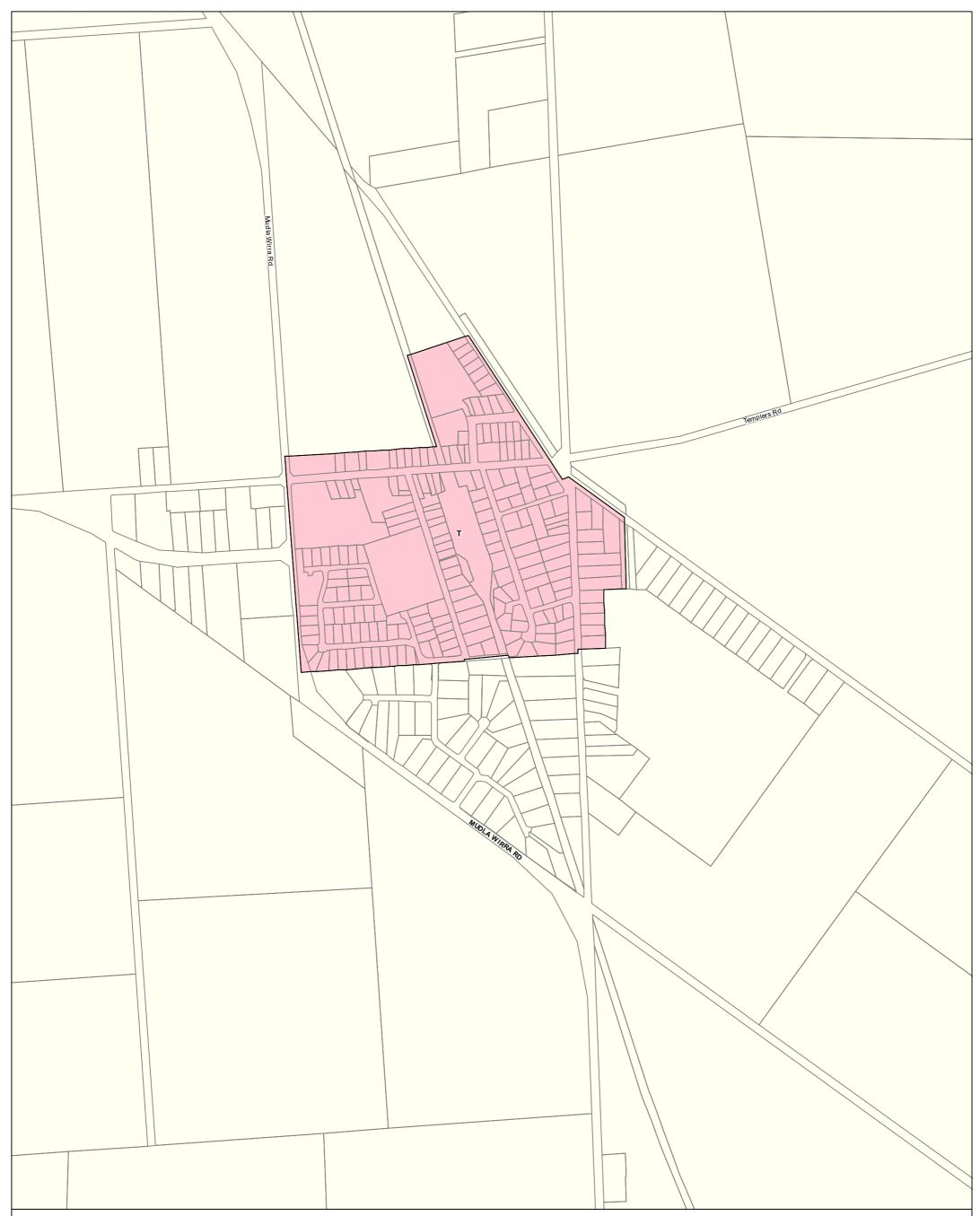
Cadastre

### 2020 Updated Code Consultation Map

0	70	140	210 metres
L			







### P&D Code Zones - Wasleys - Light DRAFT

P&D Code Zones Abbreviations

T - Township

P&D Code Zones

People & Neighbourhoods - Residential

Township		Township
----------	--	----------

Local government boundary

Cadastre

### 2020 Updated Code Consultation Map

