

Port Augusta

Commercial	Recreation
Community Facilities	Residential
Deferred Urban	Rural Living
Environmental Constraint	Development Plan
Industrial	Zoning
Infrastructure	Policy Area
Miscellaneous	Local government boundary
Primary Production / Mining	Cadastre

0	1400	2800	4200 metres

Ν

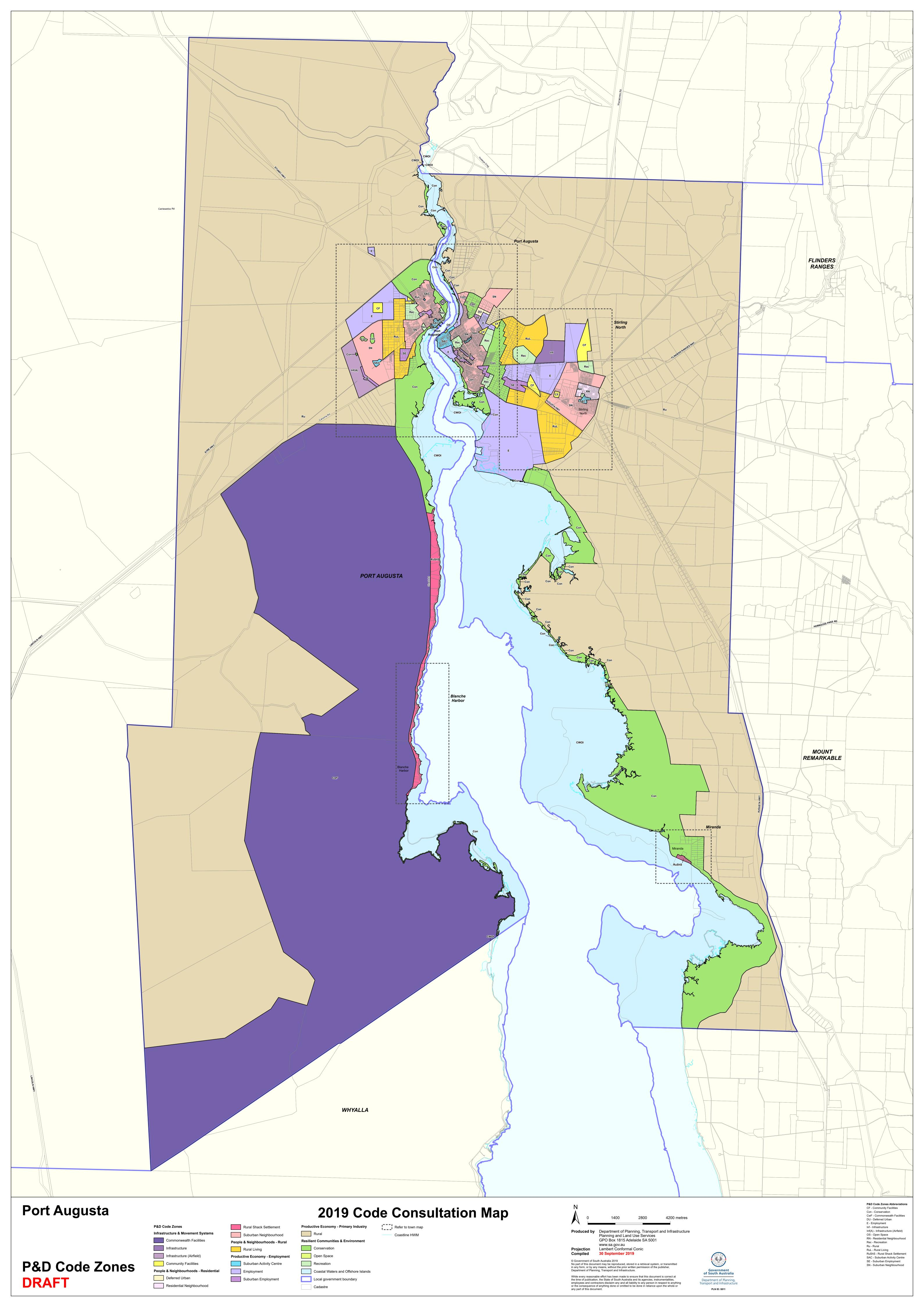
Refer to town map

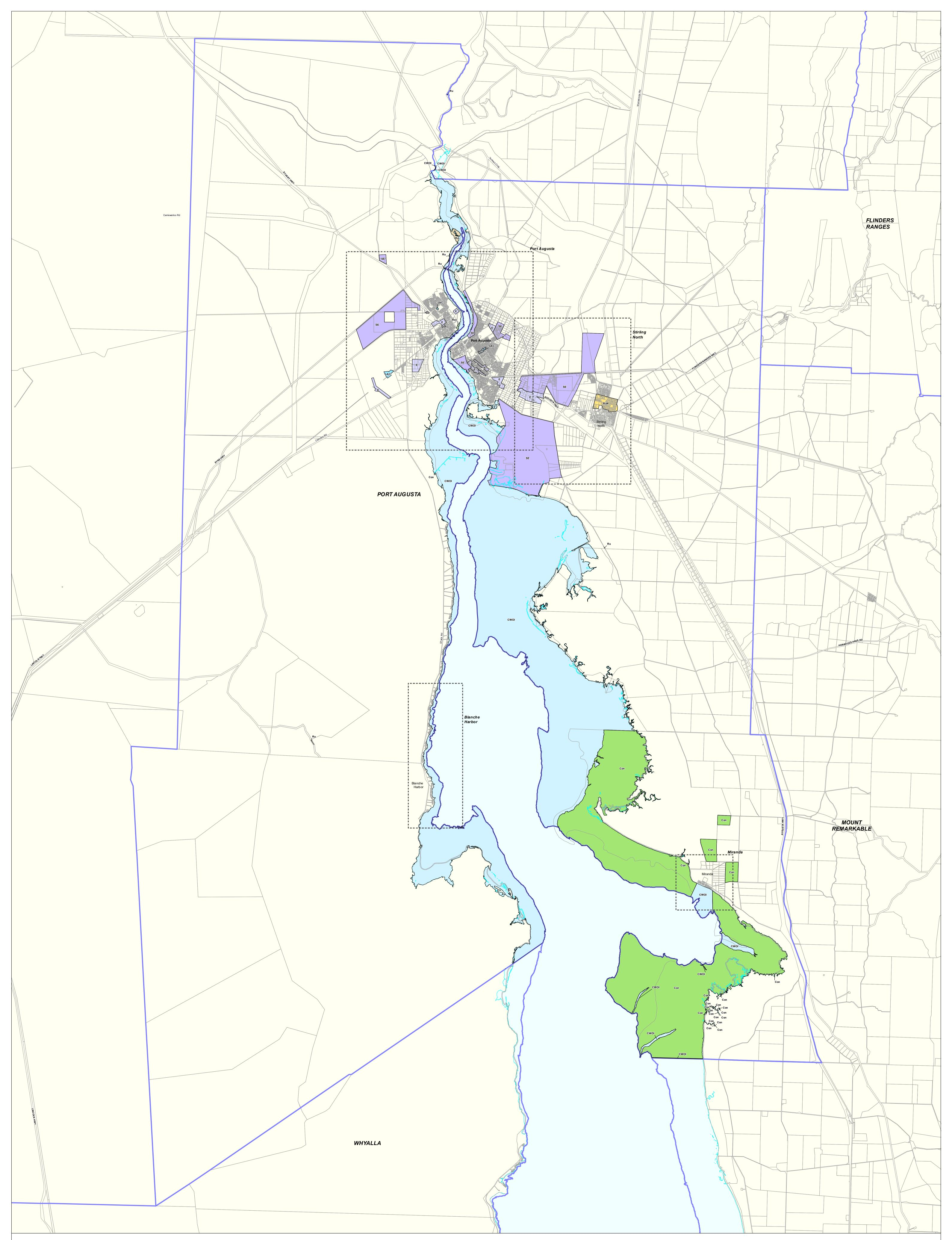
Coastline / River Murray

Produced by	Planning Division GPO Box 1815 Adelaide SA 5001	
Ductor	www.sa.gov.au	
Projection	Lambert Conformal Conic	
in any form, or by ar	9 June 2020 buth Australia 2018 ment may be reproduced, stored in a retrieval system, or transmitted by means, without the prior written permission of the publisher, hing, Transport and Infrastructure.	Government of South Australia
the time of publication employees and cont	able effort has been made to ensure that this document is correct at on, the State of South Australia and its agencies, instrumentalities, tractors disclaim any and all liability to any person in respect to anything of anything done or omitted to be done in reliance upon the whole or iment.	Department of Planning, Transport and Infrastructure PLN ID: 5467

Development Plan Map

Zoning Ap - Airport BG - Bulky Goods C - Commercial CHS - Coastal Holiday Settlement Con - Conservation CstCon - Coastal Conservation D - Defence DCe - District Centre DU - Deferred Urban HS - Highway Services In - Industry LCe - Local Centre NCe - Neighbourhood Centre PIn - Primary Industry PP - Public Purpose R - Residential	RuLP - Rural Landscape Protect UCst - Urban Coastal Policy Area 1 - Equine Recreation 2 - Infrastructure
PP - Public Purpose	





Port Augusta

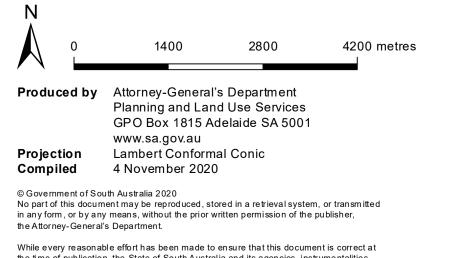
P&D Code Zones

Employment

P&D Code Zones DRAFT

2020 Updated Code Consultation Map





While every reasonable effort has been made to ensure that this document is correct at the time of publication, the State of South Australia and its agencies, instrumentalities, employees and contractors disclaim any and all liability to any person in respect to anything or the consequence of anything done or omitted to be done in reliance upon the whole or any part of this document.

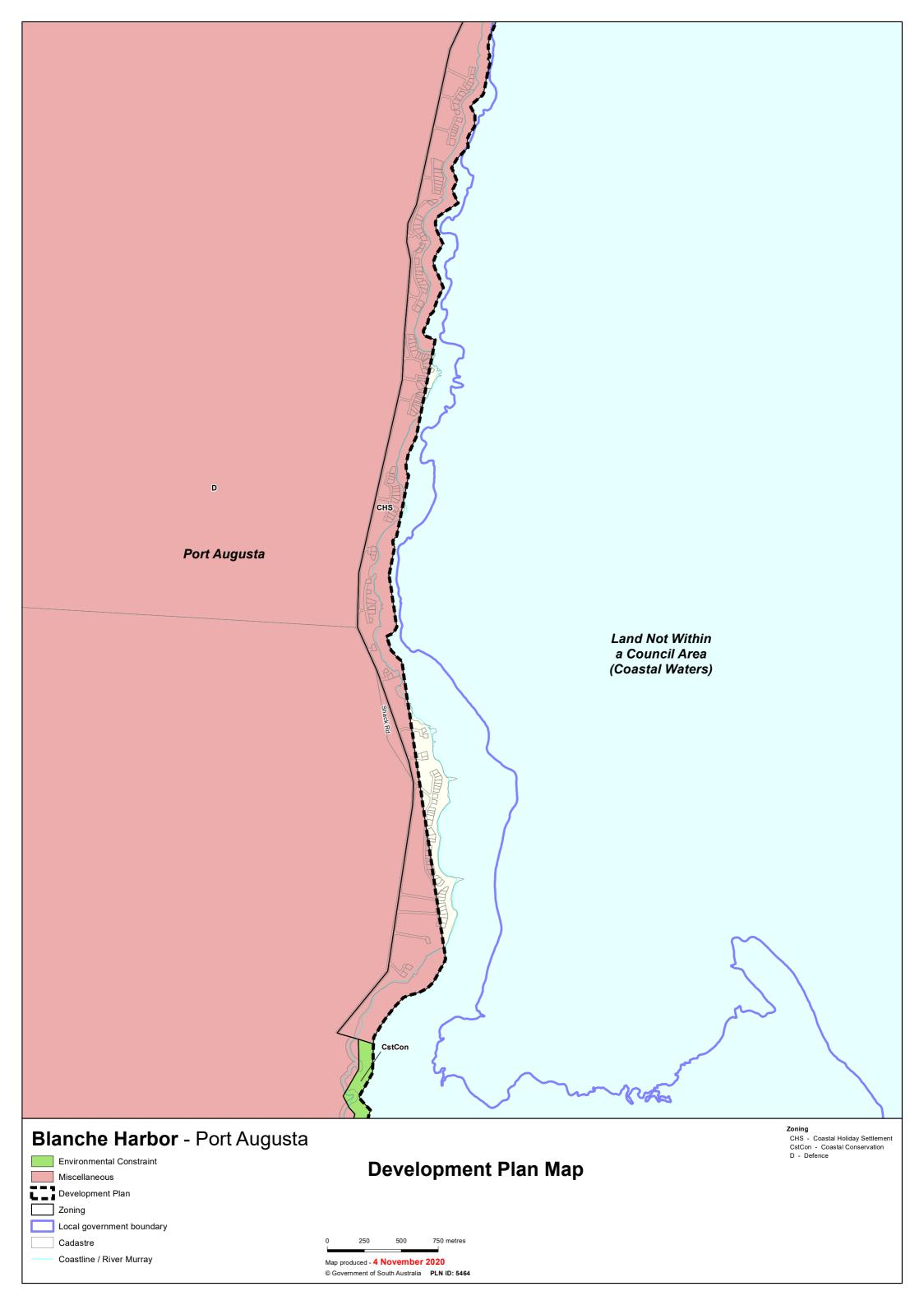


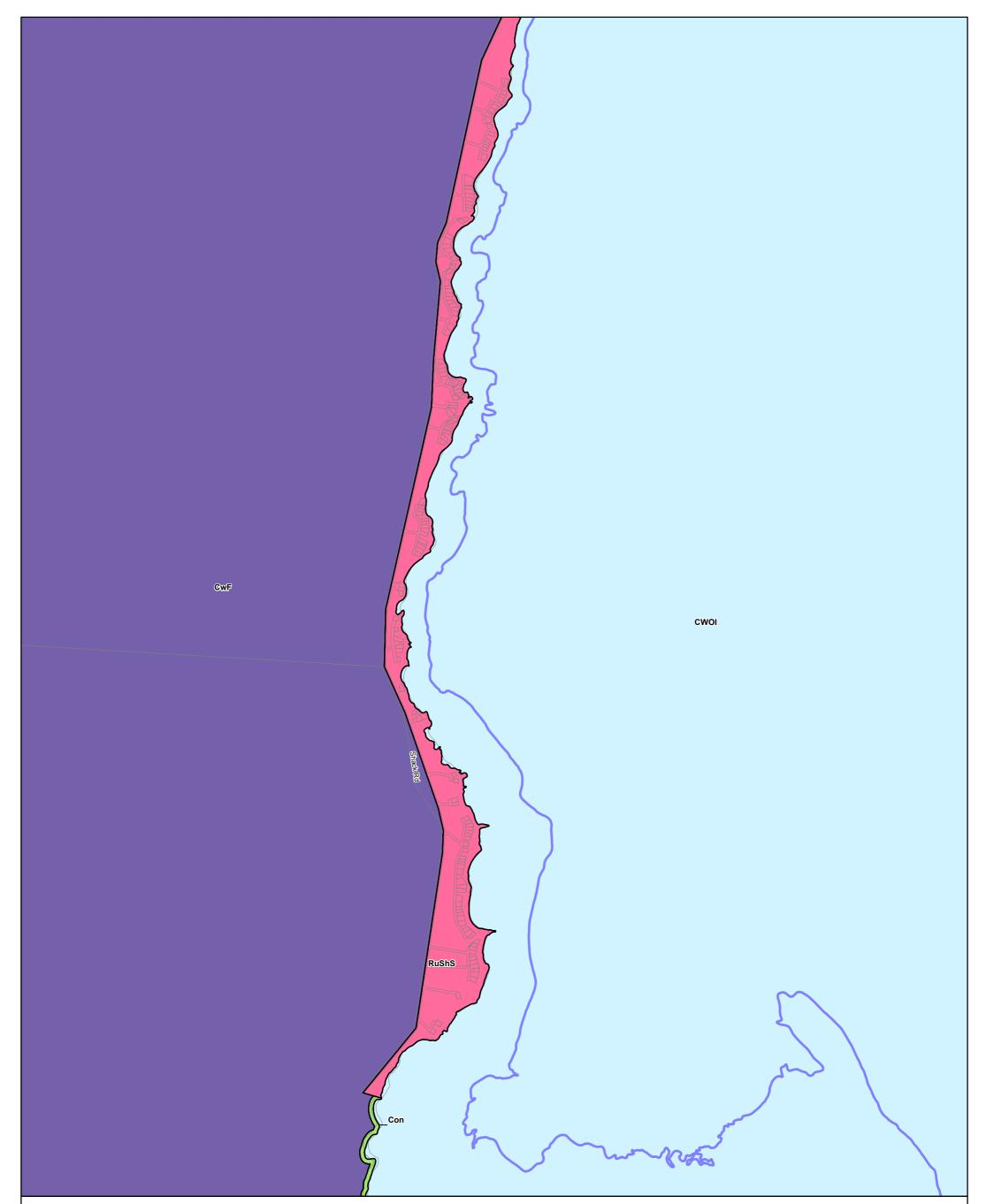
PLN ID: 5811

PlanSA TRANSITION TABLE – Port Augusta City Council				
Current Development Plan Zone	Current Development Plan Policy Area	Current Development Plan Precinct	Consultation November 2019 Code Proposal	Consultation Nov 2020 Code Prop
Airport			Infrastructure (Airfield)	Infrastructure (Airfield)
Bulky Goods			Suburban Employment	Employment
Coastal Conservation			Conservation	Conservation
Coastal Holiday Settlement			Rural Shack Settlement	Rural Shack Settlement
Commercial			Suburban Employment	Employment
Conservation			Conservation	Conservation
Defence			Commonwealth Facilities	Commonwealth Facilities
Deferred Urban			Deferred Urban	Deferred Urban
District Centre			Suburban Activity Centre	Suburban Activity Centre
Highway Services			Suburban Employment	Employment
Industry			Employment	Strategic Employment
Industry	Infrastructure Policy Area		Infrastructure	Infrastructure
Local Centre			Suburban Activity Centre	Local Activity Centre
Neighbourhood Centre			Suburban Activity Centre	Suburban Activity Centre
Primary Industry			Rural	Rural
Public Purpose			Community Facilities	Community Facilities
Recreation			Recreation	Recreation
Recreation	Equine Recreation		Recreation	Recreation
Residential			Suburban Neighbourhood	Suburban Neighbourhood
Residential (Davenport)			Suburban Neighbourhood	Suburban Neighbourhood
Residential (Stables)			Residential Neighbourhood	Rural Neighbourhood
Rural Landscape Protection			Rural	Rural
Rural Living			Rural Living	Rural Living
Urban Coastal			Open Space	Open Space



Planning & Design vember Code Subzone posal





Blanche Harbor - Port Augusta



Coastline HWM

Infrastructure & Movement Systems

Commonwealth Facilities

People & Neighbourhoods - Residential

Rural Shack Settlement

Resilient Communities & Environment



Coastal Waters and Offshore Islands

Local government boundary

Cadastre

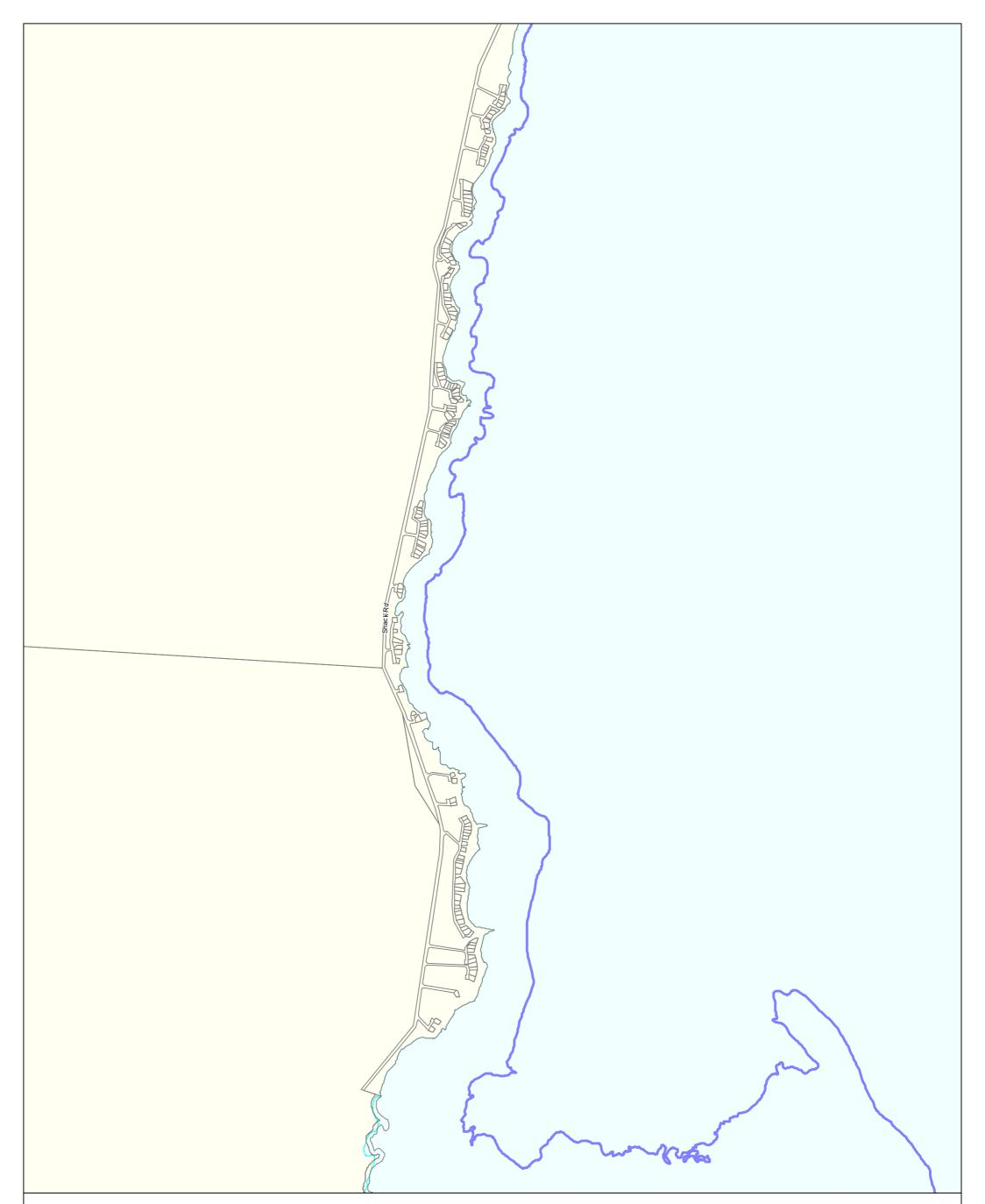
2019 Code Consultation Map



© Government of South Australia PLN ID: 5813

P&D Code Zones Abbreviations

CWOI - Coastal Waters and Offshore Islands Con - Conservation CwF - Commonwealth Facilities RuShS - Rural Shack Settlement



P&D Code Zones - Blanche Harbor - Port Augusta DRAFT

Local government boundary

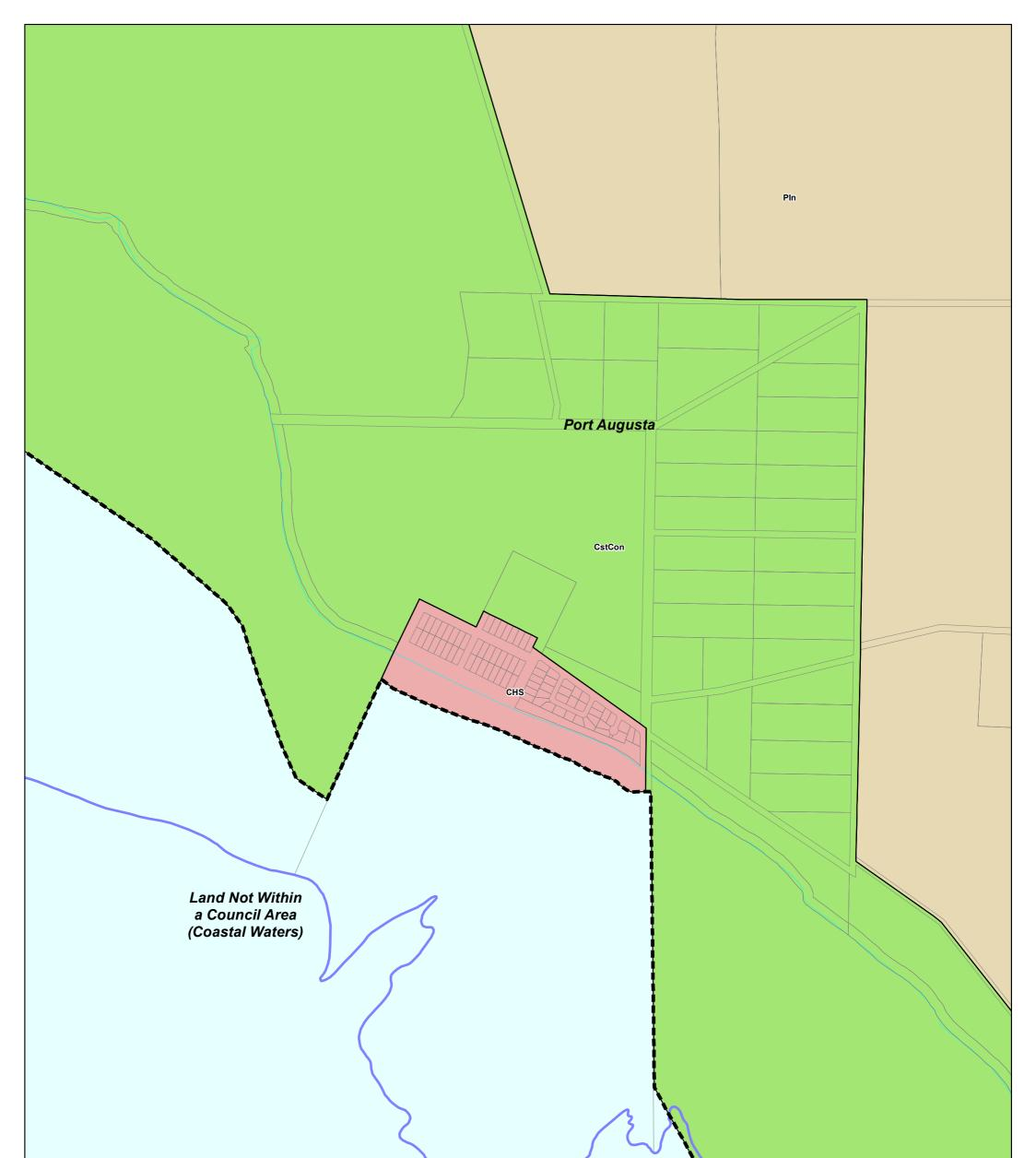
Cadastre

Coastline HWM

2020 Updated Code Consultation Map

0	250	500	750 metres
1			1

Map produced by AGD Planning and Land Use Services. Compiled 4 November 2020 © Government of South Australia PLN ID: 5813



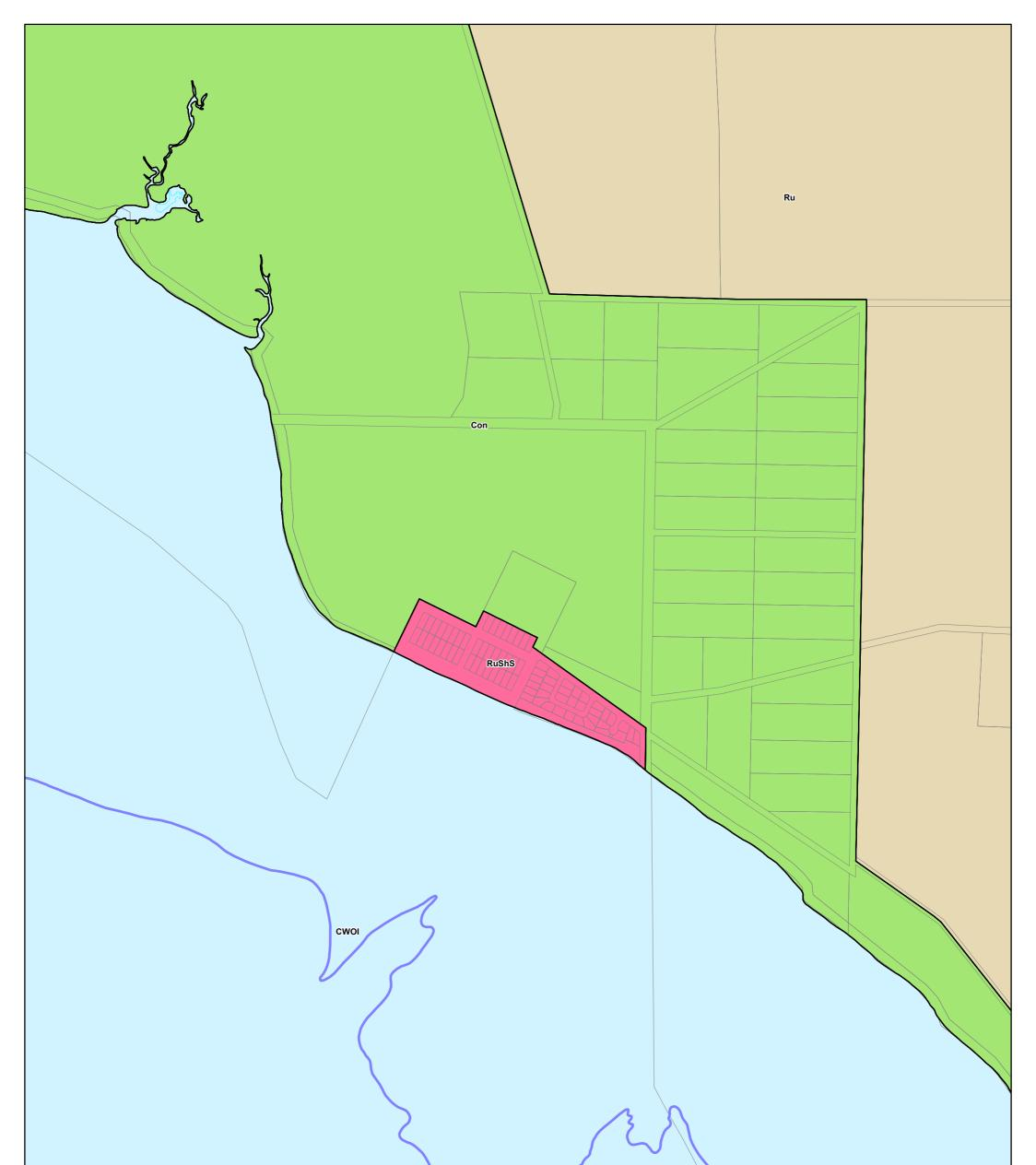




Development Plan Map



Zoning CHS - Coastal Holiday Settlement CstCon - Coastal Conservation Pln - Primary Industry







Coastline HWM

People & Neighbourhoods - Residential

Rural Shack Settlement

Productive Economy - Primary Industry

Rural

Resilient Communities & Environment



Coastal Waters and Offshore Islands

Local government boundary

Cadastre

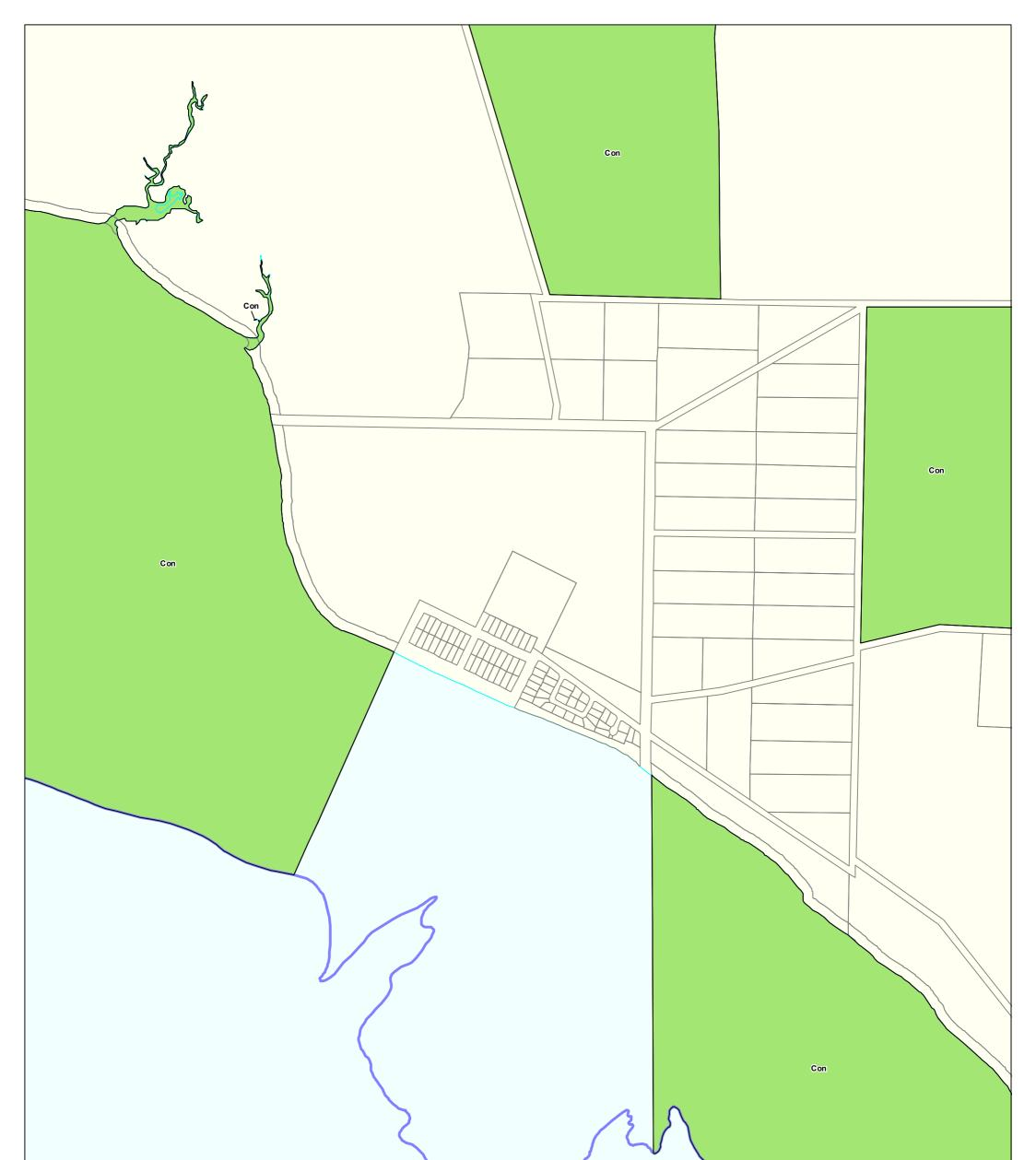
2019 Code Consultation Map



© Government of South Australia PLN ID: 5813

P&D Code Zones Abbreviations

CWOI - Coastal Waters and Offshore Islands Con - Conservation Ru - Rural RuShS - Rural Shack Settlement





P&D Code Zones Abbreviations Con - Conservation

P&D Code Zones

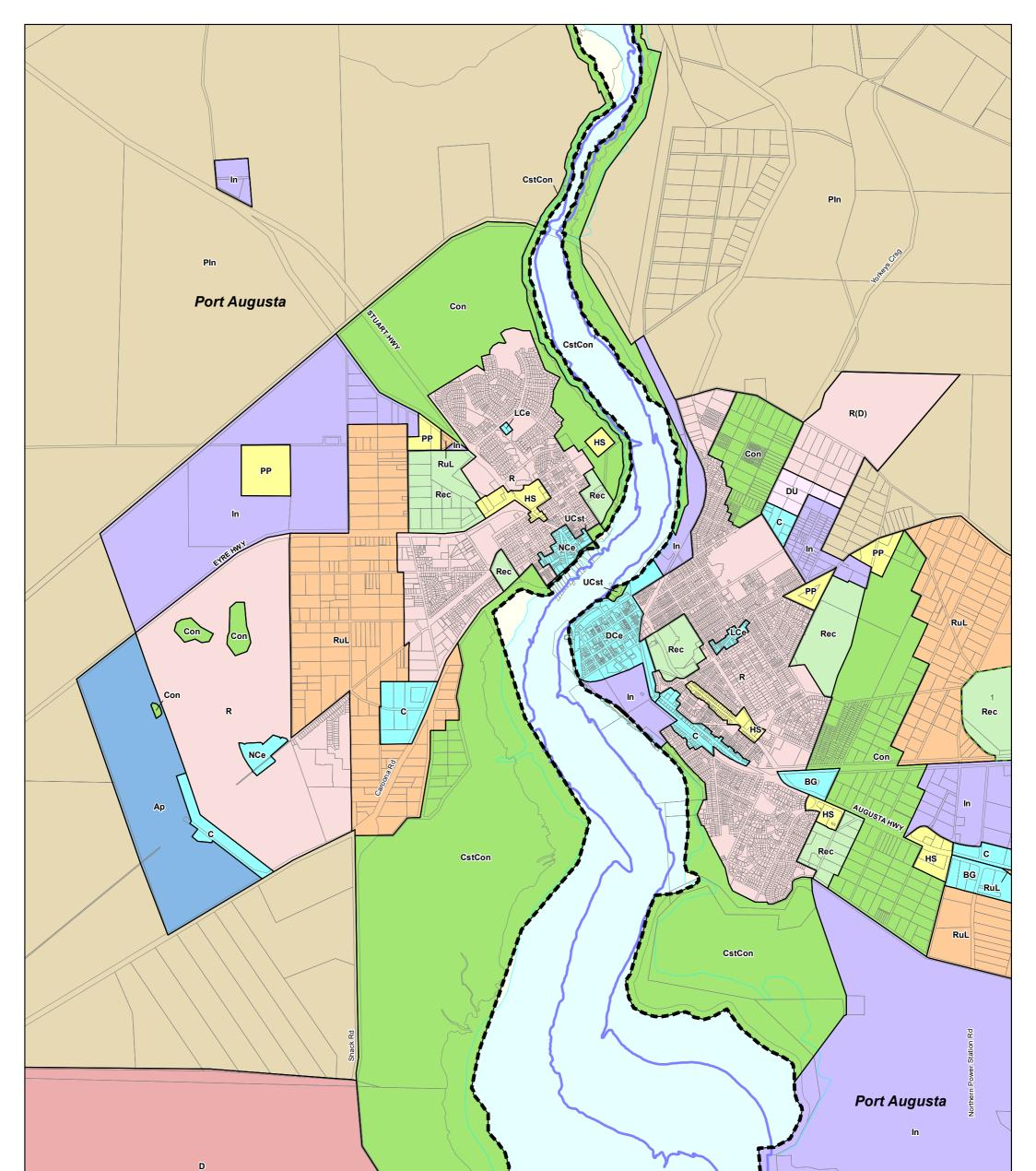
Resilient Communities & Environment

Conservation
Local government boundary
Cadastre
 Coastline HWM

2020 Updated Code Consultation Map



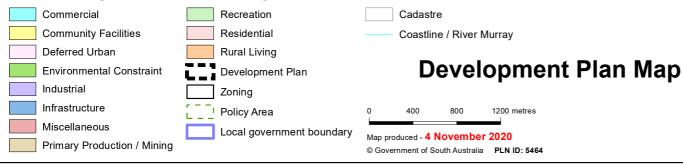
Map produced by AGD Planning and Land Use Services. Compiled 4 November 2020 © Government of South Australia PLN ID: 5813



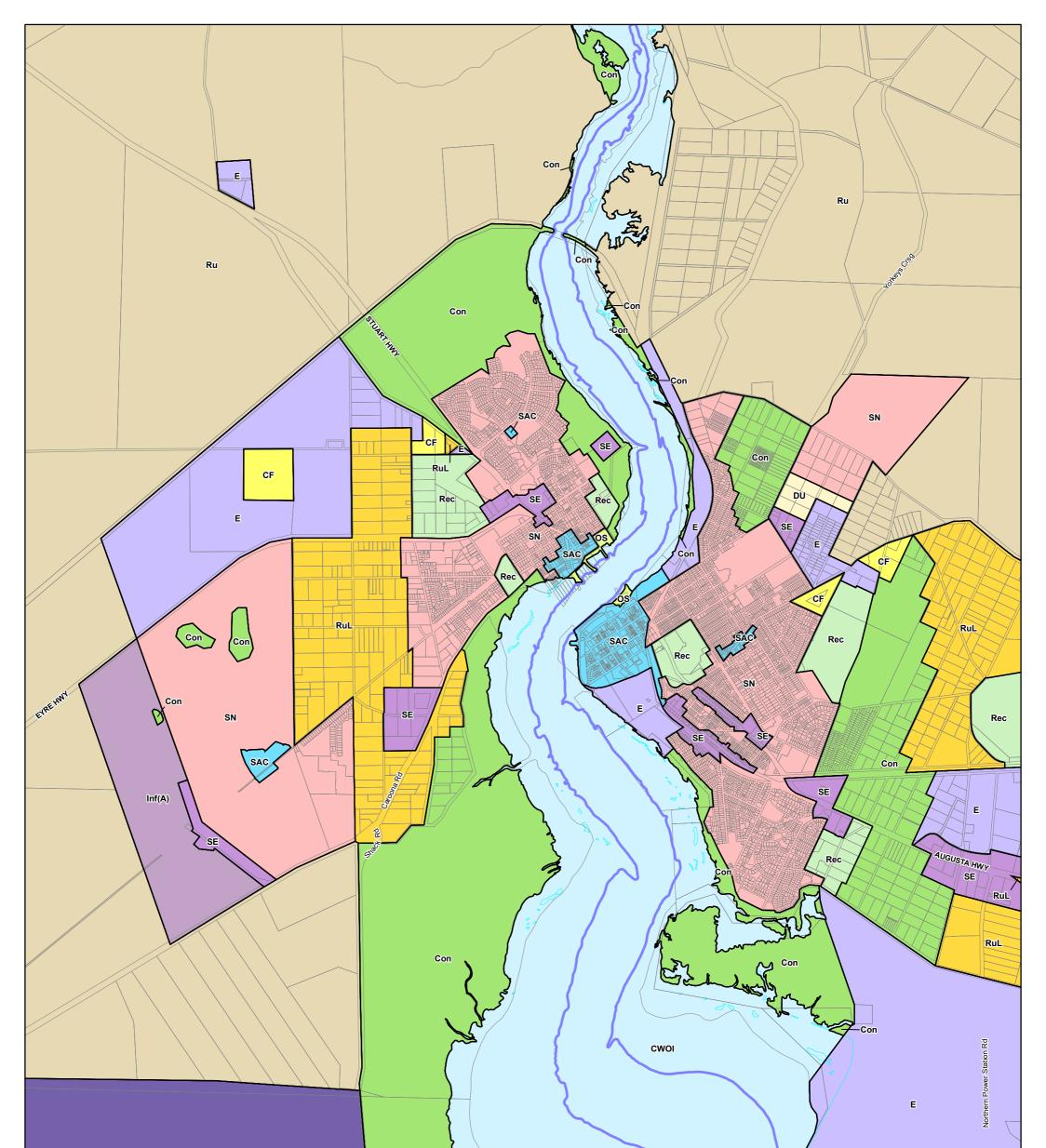
Land Not Within a Council Area (Coastal Waters)

1200 metres

Port Augusta - Port Augusta



RuL - Rural Living UCst - Urban Coastal Zoning Ap - Airport BG - Bulky Goods C - Commercial Con - Conservation CstCon - Coastal Conservation Policy Area 1 - Equine Recreation D - Defence DCe - District Centre DCe - District Centre DU - Deferred Urban HS - Highway Services In - Industry LCe - Local Centre NCe - Neighbourhood Centre PIn - Primary Industry PP - Public Purpose R - Residential R(D) - Residential (Davenport) Rec - Recreation





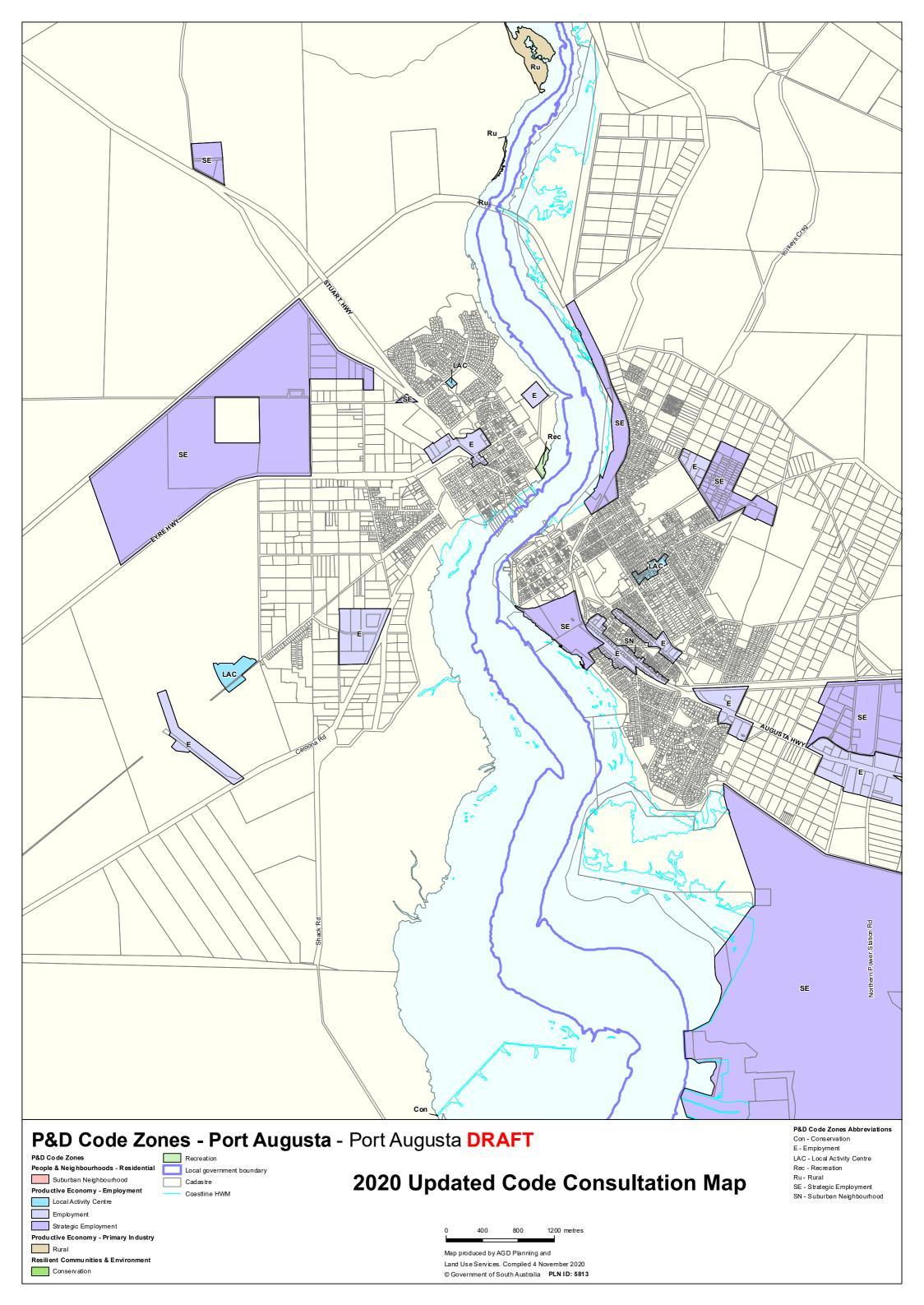
Port Augusta - Port Augusta

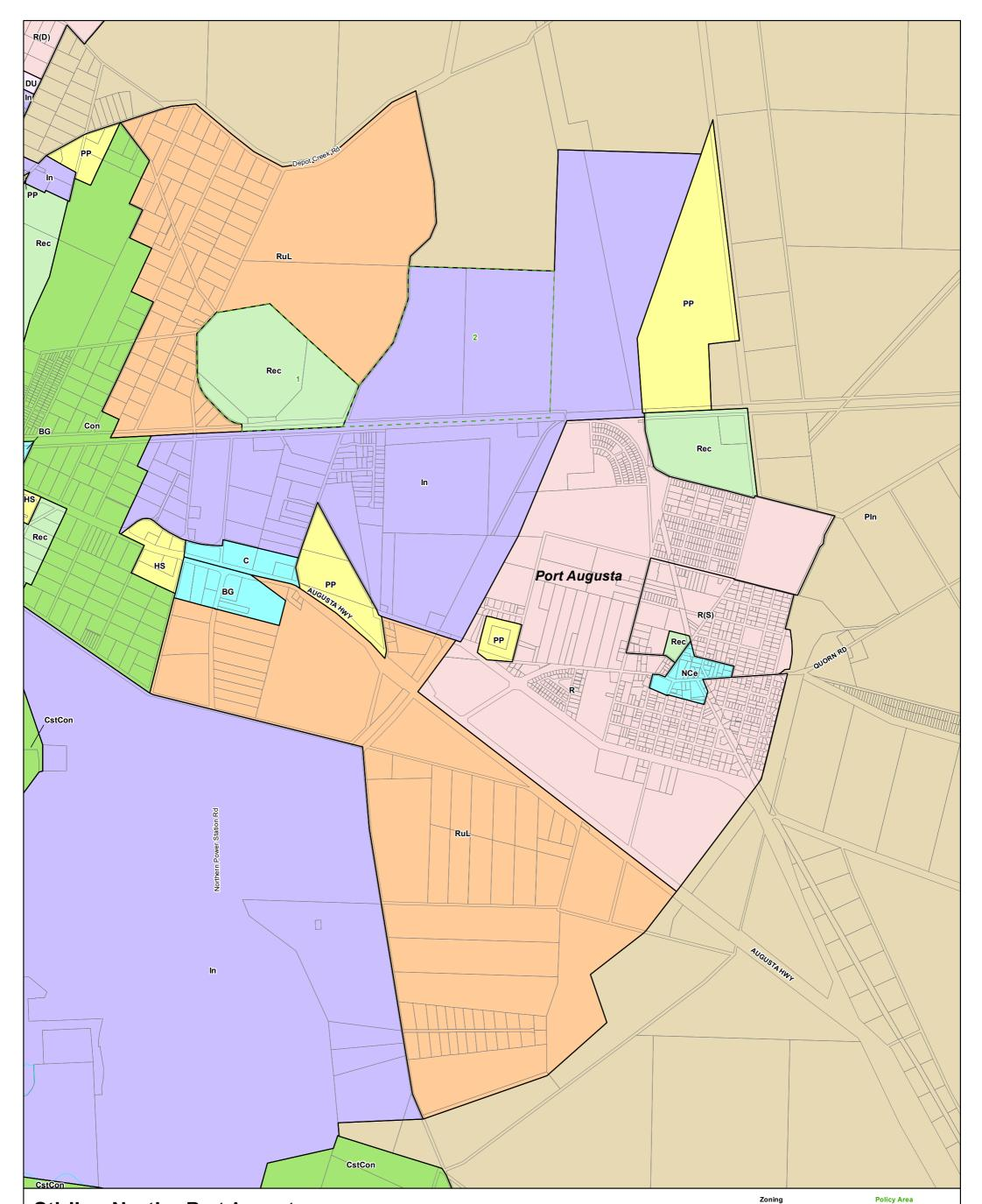
2019 Code Consultation Map

Con

P&D Code Zones	Productive Economy - Employment	Recreation				
Infrastructure & Movement Systems	Suburban Activity Centre	Coastal Waters and Offshore Islands				
Commonwealth Facilities	Employment	Local government boundary				
Infrastructure (Airfield)	Suburban Employment	Cadastre				
Community Facilities	Productive Economy - Primary Industry	 Coastline HWM				
People & Neighbourhoods - Residential	Rural					
Deferred Urban	Resilient Communities & Environment		0	400	800	1200 metres
Suburban Neighbourhood	Conservation		Ĺ			
People & Neighbourhoods - Rural	Open Space		Map pro	duced - 30	Septemb	oer 2019
Rural Living			© Gover	mment of So	uth Australia	PLN ID: 5813

P&D Code Zones Abbreviations CF - Community Facilities CWOI - Coastal Waters and Offshore Islands Con - Conservation CwF - Commonwealth Facilities DU - Deferred Urban E - Employment Inf(A) - Infrastructure (Airfield) OS - Open Space Rec - Recreation Ru - Rural Ruc - Suburban Activity Centre SE - Suburban Activity Centre SE - Suburban Neighbourhood





Stirling North - Port Augusta



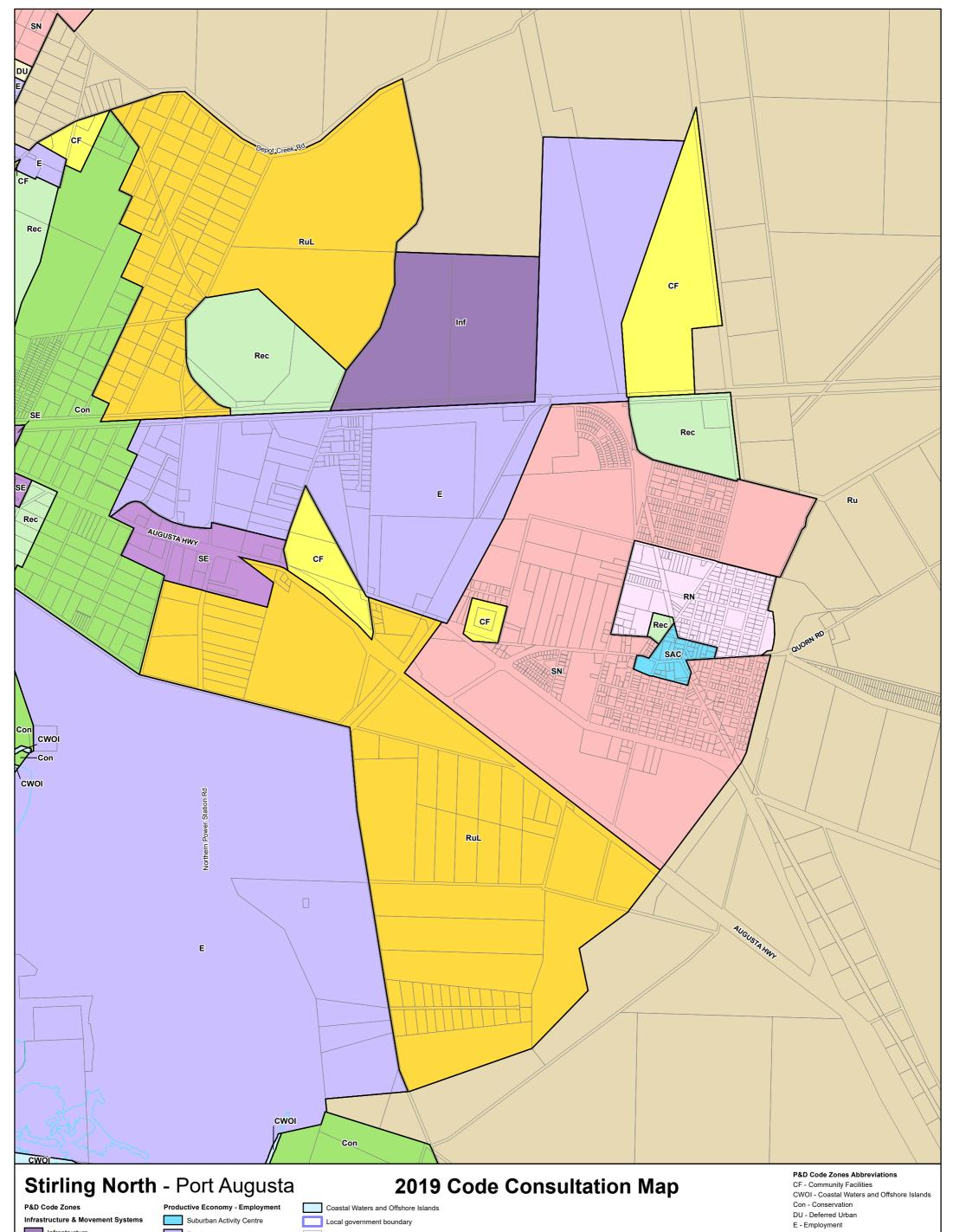
Development Plan Map

870 metres

Zoning BG - Bulky Goods C - Commercial Con - Conservation CstCon - Coastal Conservation DU - Deferred Urban HS - Highway Services HS - Highway Services In - Industry NCe - Neighbourhood Centre PIn - Primary Industry PP - Public Purpose R - Residential R(D) - Residential (Davenport) R(S) - Residential (Stables) Rec - Recreation Put - Purp Linder RuL - Rural Living

1 - Equine Recreation

2 - Infrastructure



Infrastructure Employment Community Facilities Suburban Employment People & Neighbourhoods - Residential Productive Economy - Primary Industry Deferred Urban Rural Residential Neighbourhood Suburban Neighbourhood Conservation People & Neighbourhoods - Rural

Rural Living

Cadastre

Coastline HWM

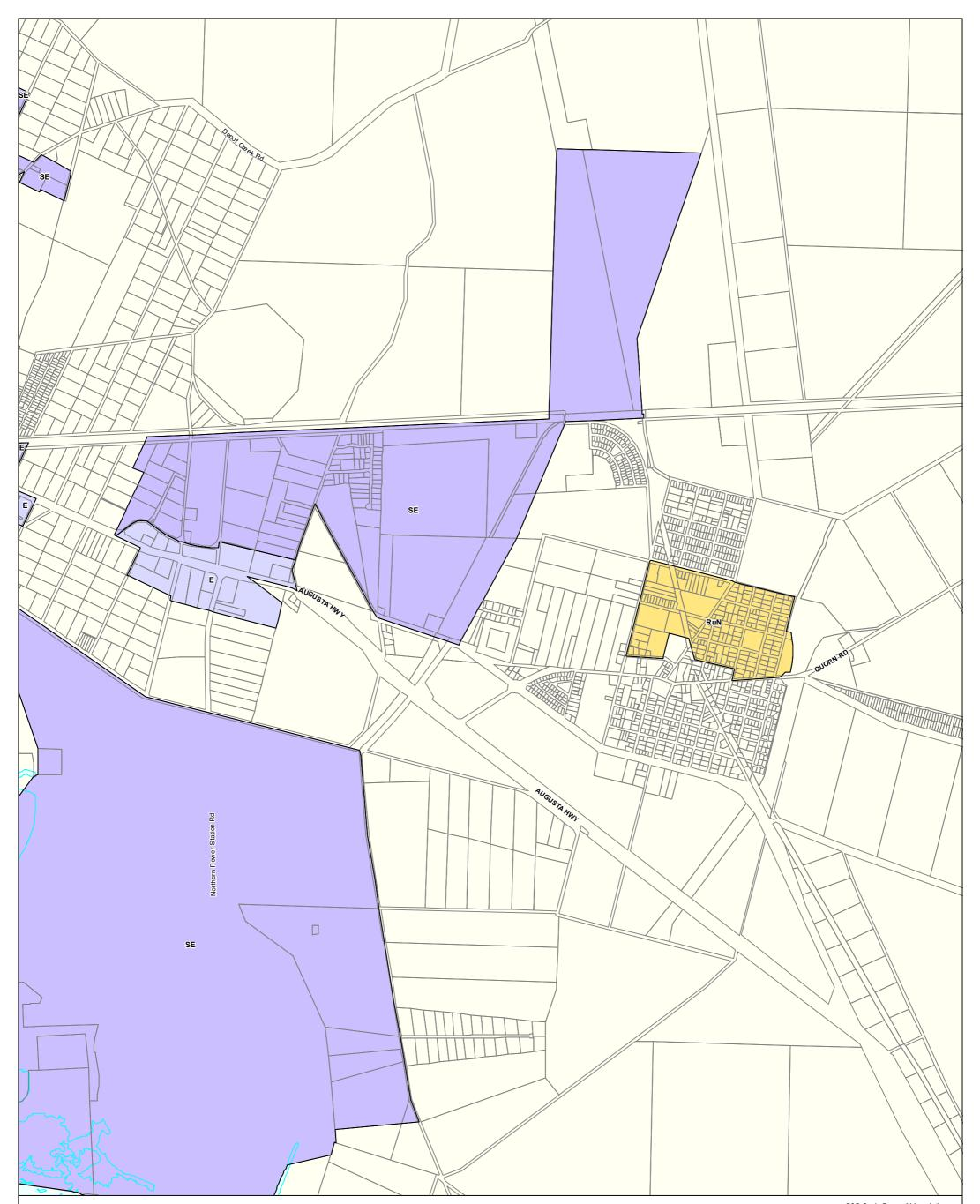
Resilient Communities & Environment

Recreation

0

0	290	580	870 metres
Map p	roduced - 30	Septembe	er 2019
© Gov	ernment of S	outh Australia	PLN ID: 5813

Inf - Infrastructure RN - Residential Neighbourhood Rec - Recreation Ru - Rural RuL - Rural Living SAC - Suburban Activity Centre SE - Suburban Employment SN - Suburban Neighbourhood



P&D Code Zones - Stirling North - Port Augusta DRAFT

P&D Code Zones

People & Neighbourhoods - Rural

	Rural Neighbourhood
--	---------------------

Productive Economy - Employment

Employment	
------------	--

Strategic Employment

Local government boundary

Cadastre

Coastline HWM

2020 Updated Code Consultation Map

0	290	580	870 metres

Map produced by AGD Planning and Land Use Services. Compiled 4 November 2020 © Government of South Australia PLN ID: 5813 P&D Code Zones Abbreviations E - Employment RuN - Rural Neighbourhood SE - Strategic Employment