PRELIMINARY SITE

Affected Area at 4 to 16 Banfield Road Goolwa North

Code Amendment and Future Expansion of Residential Park

Submitted to: Goolwa Tourist Resort ty Ltd C/- Lakeside Goolwa 1 Banfield Road Goolwa North SA 5214

Reference No: 22011J-001B

Date: 11 January 2024






TABLE OF CONTENTS

| 1.0 | INTRODUCTION | . 1 |
|-----|---|-----|
| 1.1 | Background | 1 |
| 1.2 | Objectives | 1 |
| 1.3 | Assessment Framework | 2 |
| 1.4 | Summary of scope | 2 |
| 1.5 | Reviewed and attached source data | 3 |
| 2.0 | LOCATION AND SETTING | .4 |
| 2.1 | Location of the Affected Area | 4 |
| 2.2 | Affected Area Details | 5 |
| 3.0 | WALKOVER OF THE AFFECTED AREA | .6 |
| 3.1 | Anecdotal Information | 6 |
| 3.2 | Walkover | 6 |
| 3.3 | Current land use features | 8 |
| 3.4 | Current surrounding land use features | 9 |
| 3.5 | Current land use summary | 10 |
| 4.0 | ADDITIONAL INFORMATION – ENVIRONMENTAL AUTHORITIES REGISTER | 11 |
| 4.1 | Summary of search results | 11 |
| 4.2 | Search Summary | 13 |
| 5.0 | HISTORICAL REVIEW | 14 |
| 5.1 | Historical imagery | 14 |
| 5.2 | Historical Business Directories | 15 |
| 5.3 | Certificates of Title | 15 |
| 5.4 | Site History Summary | 16 |
| 6.0 | ENVIRONMENTAL SETTING | 17 |

PSI FOR CODE AMENDMENT – 4 TO 16 BANFIELD RD, GOOLWA NORTH

| 7.0 | SUMMARY OF KEY FINDINGS |
|------|--|
| 7.1 | Current use of the Affected Area |
| 7.2 | Site history |
| 7.3 | Surrounding area use and history |
| 7.4 | Summary of PCAs |
| 8.0 | PRELIMINARY CONCEPTUAL SITE MODEL |
| 8.1 | On-site sources |
| 8.2 | Off-site sources within 60 m |
| 9.0 | CONCLUSIONS AND RECOMMENDATIONS |
| 9.1 | Code Amendment Considerations |
| 9.2 | Future assessment and Development Approval |
| 10.0 | LIMITATIONS |

APPENDICES

| Appendix A: Lotsearch EnviroPro Report LS051336 EP |
|--|
|--|

Appendix B: Lotsearch historical title search and summary

tc

1.0 INTRODUCTION

1.1 Background

Goolwa Tourist Resort Pty Ltd ('GTR') has engaged Ekistics Pty Ltd ('Ekistics') to prepare a proponent-initiated Code Amendment, seeking to rezone the land located at 4 to 16 Banfield Road, Goolwa North ('the Affected Area') to facilitate the proposed expansion of the Lakeside Goolwa Residential Park (a retirement living development) and support its ongoing operations. The Minister for Planning approved the 'Proposal to Initiate' on 5 December 2023. The Proposal to Initiate included (amongst other things) the following scope for investigation:

• A Preliminary Site Analysis will be undertaken to determine the likelihood of contamination, and whether any further investigations or measures are required to remediate the land so that it is suitable for the proposed residential use (as a more sensitive use is proposed).

Alexandrina Council also provided the following comment on the Proposal to Initiate:

 Potential Site Contamination: given the potential previous uses of the land, it is recommended that a site contamination report be prepared prior to rezoning the land to ensure that it is appropriate for the establishment of more sensitive land uses.

With the above in mind, and on the basis that the Code Amendment is successful, GTR will subsequently be required to obtain Development Approval for the proposed use. The current use of the Affected Area is (if not considered vacant) agricultural. In accordance with the Table 1 - Land Use Sensitivity Hierarchy ('Table 1') presented in Practice Direction 14 - Site Contamination Assessment ('the Practice Direction'), this would constitute an 'Item 6' and 'Primary Production' use, being *"farming, horticulture and intensive animal husbandry"*. The proposed use likely comprises an 'Item 1' use being 'Residential Class 1'. The Application, therefore, will propose a change to a more sensitive use.

In accordance with the *Planning, Development and Infrastructure Act* 2016 ('the PDI Act') and related Statutory Instruments, an application which proposes a change to a more sensitive use must include a Site Contamination Declaration Form (refer to Schedule 2 of the Practice Direction) substantiated and accompanied by (as a minimum) a PSI. GTR has therefore engaged Toby Carter Consulting (TCC) to prepare a PSI for the Affected Area.

1.2 Objectives

With the above in mind, the objective of the work is as follows:

- The ultimate objective of the investigation is to identify and report on contamination within the Affected Area (if any), and to determine whether it can be made suitable for future development in accordance with the desired outcomes of the proposed 'Residential Park' zone.
- Subject to the above, the objective is to highlight additional assessment that may be required in support of the Code Amendment and in turn, the approval pathway (as it relates to site contamination) for the Development Approval.
- Subject to the above, and if practical based on the findings of the PSI alone, the objective is to prepare a PSI
 that can be used to address the requirements of the Code Amendment and, with only minor revision and the
 addition of a Declaration, can also be lodged with the subsequent Development Application for use, should the
 Code Amendment be approved by the Minister.



1.3 Assessment Framework

1.3.1 Environment Protection Act 1994 and related Statutory Instruments and Guidance

In South Australia, the assessment, management and remediation of site contamination is legislated by the *Environment Protection Act* 1993 (the 'EP Act') and the *Environment Protection Regulations* 2009. The requirements of the EP Act have been considered in preparation of this PSI.

Further, the primary reference and guidance for the practical assessment and management of site contamination in South Australia is the SA EPA (2018) *Guidelines for the assessment and remediation of site contamination*, updated November 2019 (the 'GAR'). The requirements of the GAR has been considered in preparation of this DSI, and in particular the guidance included in the following, also referenced in the GAR:

The National Environment Protection (Assessment of Site Contamination) Measure ('ASC NEPM, 2013').

1.3.2 Planning, Development and Infrastructure Act 2016 and related Statutory Instruments

From 19 March 2021 and in general accordance with the PDI Act, the planning system in South Australia includes a standardised framework for the assessment and management of potential site contamination risks to better enable the safe development and use of land.

The PDI Act is supported by numerous statutory instruments including the *Planning, Development and Infrastructure (General) Regulations* 2017) ('the PDI Regs'), Planning and Design Code ('the Code') and the Practice Direction.

The requirements of the PDI Act and the related statutory instruments were considered in preparation of the PSI; in particular, the following:

- Part 1, Paragraph 3(1), which defines adjacent land as "...in relation to other land.... land that is no more than 60 metres from the other land...".
- The Practice Direction (Version 4, published 20 October 2023) and notably the Class 1, Class 2 and Class 3 activities included in Schedule 1.

1.4 Summary of scope

The scope of work included the following:

| Activity | Data obtained / comment | | |
|---|--|--|--|
| Site walkover | Field observations of the Affected Area and surrounding land use | | |
| Review of Lotsearch Enviro Pro | Amongst other things, the following key data sets: | | |
| report (Appendix A) obtained for the Affected Area. | The SA EPA Site Contamination Index, Environmental Protection Orders, Authorisations and Assessment Areas | | |
| | Historical aerial imagery and maps | | |
| | Where available, business directory listings | | |
| | Environmental setting data including soil, geology and hydrogeological information | | |
| | A complete list of data sets is included in the Lotsearch report. | | |
| Review of historical Titles and | Summary of historical Title reference | | |
| summary (Appendix B) | Summary of name of owner and occupation (if listed and an individual) | | |
| Research anecdotal information | Seek additional information from persons with relevant historical knowledge of the Affected Area | | |
| Report preparation | Documentation and interpretation of the findings relative to the assessment objectives outlined previously | | |
| 11 January 2024 | Paga 12 Poference No. 220111.0018 | | |



1.5 Reviewed and attached source data

The Lotsearch environmental risk and planning report included in Appendix A (ref: LS051336 EP) and historical Title search documents in Appendix B have been optimised to reduce file size to that more easily transmitted via email. This optimisation, has, however, resulted in a reduction in image quality. A copy of the original reports with higher resolution imagery can be provided on request.



2.0 LOCATION AND SETTING

2.1 Location of the Affected Area

The Affected Area is located in Goolwa North, approximately 40 km southeast of the Adelaide CBD. It has frontage to both Banfield Road and Fidock Road, with vehicle access provided via both street frontages to the various allotments. The Affected Area comprises a number of large, semi-rural lifestyle allotments and currently contains a dwelling, various outbuildings, water tanks and some vegetation. The Affected Area location and layout are presented in the images¹ shown below and highlighted by the pink and red boundaries.



Figure 2: Approximate location of Affected Area

¹ Site location plans and imagery supplied by Lotsearch Pty Ltd as presented in Appendix A

tc

2.2 Affected Area Details

| Address | 12 Banfield Road, Goolwa North | 4 Banfield Road, Goolwa North | 6 to 8 Banfield Road, Goolwa North | 16 Banfield Road, Goolwa North |
|---------|-----------------------------------|----------------------------------|---------------------------------------|-----------------------------------|
| Parcel | D13542AL106 | D89165AL54 | D13542AL107 | D13542AL103 |
| Title | CT5692/583 | CT6095/954 | CT5062/315 | CT5693/461 |

The Affected Area comprises the following four individual properties.

General details are also presented below.

| Approximate area of the Affected Area | 8 na |
|---|--|
| Current Planning Policy | Rural Living (RuL) |
| Local Government Authority | Alexandrina Council |
| Current use | Residential, agriculture and vacant |
| Current Land Use Sensitivity ² | Item 1 – Residential Class 1 and Item 6 – Primary Production or 'no current use' |
| Proposed future use | Item 1 – Residential Class 1 |

Approximate area of the Affected Area 8 ha

² In accordance with State Planning Commission Practice Direction 14



3.0 WALKOVER OF THE AFFECTED AREA

3.1 Anecdotal Information

Mr Andy Ward or GTR provided the following information to TCC over the phone on 9 January 2024:

- Lakeside Goolwa, the existing 'Residential Park' located to the south of the Affected Area, is owned and operated by Goolwa Lifestyle Village Pty Ltd which shares all common Directors as GTR (i.e. they are related entities).
- Lakeside Goolwa has been operating on the adjacent land since 2010. Since that time, Mr Ward stated there had been no 'agricultural use' occurring at the Affected Area, other than some growing of vegetables by the private persons residing in the residential dwelling located at the Affected Area.
- GTR acquired the Affected Area in 2022. Since that time it has maintained the Affected Area through slashing of grass and vegetation and has also moved some small piles of rocks in to a single larger stockpile on the northern boundary.

3.2 Walkover

A site walkover was completed by a representative of TCC on 2 January 2024. The site walkover comprised a walk around of the Affected Area. Key observations are provided below.

| Summary of item | Observation | Photo |
|---------------------------------|---|-------|
| General condition and use | The majority of the Affected Area comprises of vacant land with the exception of a residential dwelling located on the southern boundary. The vacant areas comprised of vegetated land – primarily grassed and scrub - with some areas of more heavily vegetated areas. There was no obvious evidence of recent agricultural use. | |
| Existing residence | An existing residence is located on the southern boundary of the Affected Area. It comprised an existing, occupied brick exterior residence. It was not possible to enter the residence at the time of the site walkover, but based on observations made from the adjacent land, the outdoor areas appeared to be tidy and well kept. | |

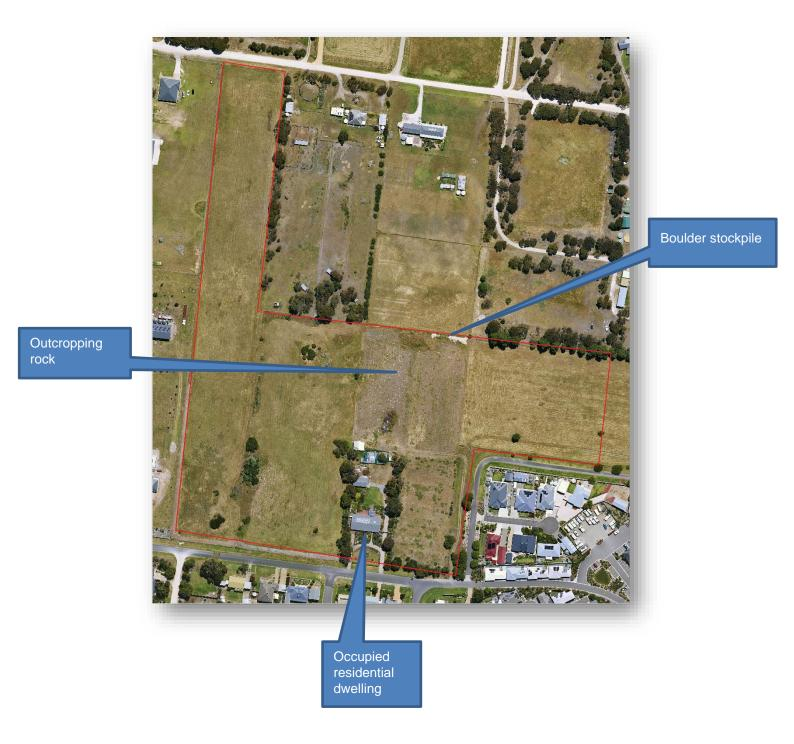
PSI FOR CODE AMENDMENT – 4 TO 16 BANFIELD RD, GOOLWA NORTH



| Summary of item | Observation | Photo |
|---------------------|---|-------|
| Outcropping rock | Rock was observed to be at surface across portions of the Affected Area, assumed to be calcreted calcarenite of the Bridgewater Formation which underlies the majority of the Affected Area (refer Section 6). | |
| Stockpile | There were a number of stockpiles located across the Affected Area, the largest appearing to be boulders of calcreted calcarenite. Other stockpiles appeared to comprise of waste vegetation. | |

tc

3.3 Current land use features

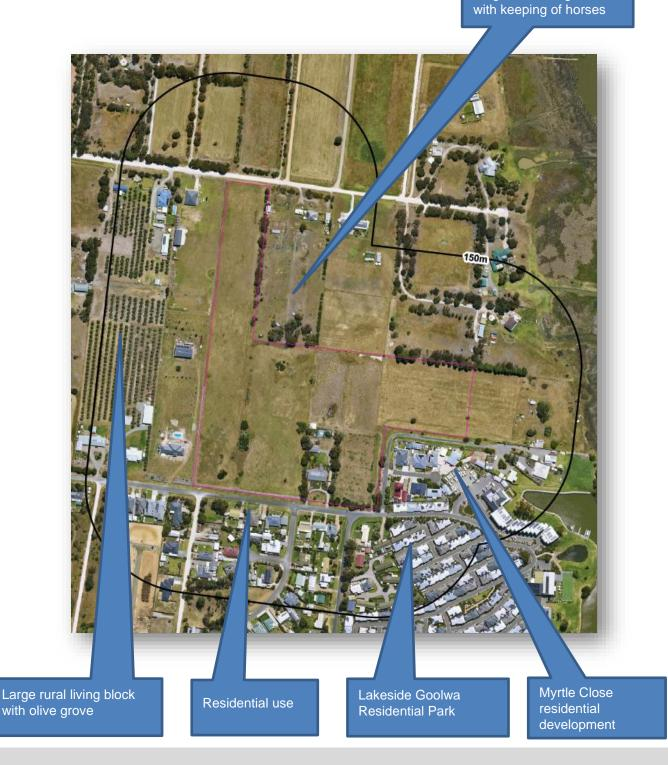




Large rural living block

3.4 Current surrounding land use features

- As shown in the figure below, properties within 150 metres of the Affected Area to the north, east and west are
 primarily large, rural residential blocks typically with some agricultural activity occurring also. This included an
 olive grove (approximately 70 m west of the Affected Area) and keeping of horses (immediately adjacent the
 Affected Area).
- Land to the south of the Affected Area comprises of denser residential dwellings including 'Myrtle Close', a community titled, low rise residential development, and Lakeside Goolwa Residential Park, a retirement living village.





3.5 Current land use summary

3.5.1 Practice Direction Schedule 1 Activities – On-site

The table below summarises the PCAs, and where relevant the Class 1, Class 2 and Class 3 activities (as per Schedule 1 of the Practice Direction) identified as a result of the walkover, as occurring or having the potential to have occurred on the Affected Area.

| Class of activity (Schedule 1 of the Practice Direction or other) | On-site use observed |
|--|----------------------|
| Class 1 | Nil |
| Class 2 | Nil |
| Class 3 | Nil |
| Other | Nil |

3.5.2 Practice Direction Schedule 1 Activities – Off-site

The table below summarises the PCAs, and where relevant the Class 1, 2 and 3 activities (as per Schedule 1 of the Practice Direction) positively identified as occurring in the surrounding land uses and specifically within 60 m of the Affected Area (i.e., on adjacent land), as a result of the walkover.

| Class of activity (Schedule 1 of the Practice Direction or other) | Within 60 m or less (i.e., on adjacent land) | Noted beyond 60 m |
|---|---|---|
| Class 1 | Nil | Nil |
| Class 2 | Nil | Nil |
| Class 3 | Nil | Nil |
| Other | Agricultural use (including horticulture) | Agricultural use (including horticulture) |



4.0 ADDITIONAL INFORMATION – ENVIRONMENTAL AUTHORITIES REGISTER

4.1 Summary of search results

A search of the Environmental Authorities Register was completed by Lotsearch, the findings of which are presented in the Lotsearch report in Appendix A. A summary is presented below.

| Category | Item | On-site | Off-site 60 m or less (i.e., adjacent land) | Off-site and within 1 km of the site |
|--|---|--|---|--|
| EPA Public Register | Site Contamination Index | Not included in the register / database | Not included in the register / database | Not included in the register / database |
| EPA Public Register | EPA Environment Protection and Clean Up Orders | Not included in the register / database | Not included in the register / database | Not included in the register / database |
| EPA Public Register | EPA Authorisations and Applications | Not included in the register / database | Not included in the register / database | Not included in the register / database |
| EPA Assessment Areas | N/A | Not included in the register / database | Not included in the register / database | Not included in the register / database |
| Groundwater Prohibition Areas (GPAs) | N/A | Not included in the register / database | Not included in the register / database | Not included in the register / database |
| PFAS Investigation and Management Programs | Defence PFAS Investigation and Management Program - Investigation Sites | Not included in the register / database | Not included in the register / database | Not included in the register / database |
| PFAS Investigation and Management Programs | Defence PFAS Investigation and Management Program - Management Sites | Not included in the register / database | Not included in the register / database | Not included in the register / database |

PSI FOR CODE AMENDMENT – 4 TO 16 BANFIELD RD, GOOLWA NORTH



| Category | Item | On-site | Off-site 60 m or less (i.e., adjacent land) | Off-site and within 1 km of the site | |
|---|---|--|--|--|--|
| PFAS Investigation and Management Programs | Airservices Australia National PFAS Management Program | Not included in the register / database | Not included in the register / database | Not included in the register / database | |
| Defence Sites | Defence 3 Year Regional Contamination Investigation Program | Not included in the register / database | Not included in the register / database | Not included in the register / database | |
| Waste Management and Liquid Fuel Facilities | National Waste Management Site Database | Not included in the register / database | Not included in the register / database | Not included in the register / database | |
| Waste Management and Liquid Fuel Facilities | EPA Approved Container Collection Depots | Not included in the register / database | Not included in the register / database | Not included in the register / database | |
| Waste Management and Liquid Fuel Facilities | National Liquid Fuel Facilities | Not included in the register / database | Not included in the register / database | Not included in the register / database | |



4.2 Search Summary

4.2.1 Practice Direction Schedule 1 Activities – On-site

The table below summarises the PCAs, and where relevant the Class 1, Class 2 and Class 3 activities (as per Schedule 1 of the Practice Direction) identified as a result of the register search only, as occurring or having the potential to have occurred on the Affected Area.

| Class of activity (Schedule 1 of the Practice Direction) | On-site use observed |
|---|----------------------|
| Class 1 | Nil |
| Class 2 | Nil |
| Class 3 | Nil |
| Other | Nil |

4.2.2 Practice Direction Schedule 1 Activities – Off-site

The table below summarises the PCAs, and where relevant the Class 1, 2 and 3 activities (as per Schedule 1 of the Practice Direction) positively identified as occurring in the surrounding land uses, including within 60 m of the Affected Area (i.e., on adjacent land), as a result of the register search.

| Class of activity (Schedule 1 of the Practice Direction) | Within 60 m or less (i.e., on adjacent land) | Greater than 60 m and up to 200 m |
|--|---|-----------------------------------|
| Class 1 | Nil | Nil |
| Class 2 | Nil | Nil |
| Class 3 | Nil | Nil |
| Other | Nil | Nil |



5.0 HISTORICAL REVIEW

5.1 Historical imagery

Primary data provided by Lotsearch (as summarised below) is presented in Appendix A.

| Item | On-site | Off-site |
|--|---|---|
| Historical aerial photos ³ | The earliest aerial photograph (1945) shows the Affected Area to be vacant, with no structures and no obvious signs of agriculture (i.e. plough lines etc). | The earliest aerial photograph (1945) shows the surrounding area to be vacant, with no notable structures and no obvious signs of agriculture (i.e. no plough lines etc). |
| | There is little to no obvious change from 1945 to 1967 other than that some vehicle tracks can be seen. | There is little to no notable change from 1945 to 1956. |
| | The 1976 aerial photograph shows the majority of the Affected Area continues to be vacant, other than the eastern most portion where there is evidence of planting of trees (likely olives or fruit trees). | In the 1967 aerial photograph, there is evidence of what is likely ploughing of the land or earthworks immediately to the north of the Affected Area, with some occasional structures (sheds and |
| | The 1986-1989 aerial photograph clearly shows olive or fruit trees as present in the eastern portion of the Affected Area, evident from the regular planting and size of the vegetation. The remainder of the Affected remains vacant. | dwellings) located in the surrounding area. The 1976 aerial photograph shows earthworks associated with construction of a road immediately south of the Affected Area, along with evidence of |
| | A residential dwelling (along with outbuildings) can be observed in the 1997 aerial photograph, located on the southern boundary of the Affected Area. The remainder of the Affected Area remains unchanged other than it now appears to be four individual lots (based on distinct differences in the vegetation cover). | planting of trees (likely olives or fruit trees) immediately to the east. The 1986-1989 aerial photograph clear shows olive or fruit trees as present to the east of the Affected Area. Residenti dwellings are also now evident to the south and southeast. Between 1997 and 2004 there is |
| | The 2004 aerial photograph shows a number of regular 'patches' of heavier vegetation located on the western portion of the Affected Area. The 2010 aerial photograph shows that the | evidence of ongoing residential development, denser to the south of th Affected Area and on larger, rural block to the east, west and north of the Affected Area. |
| | The 2010 aerial photograph shows that the olive or fruit trees in the eastern portion of the Affected Area have been removed. Plough lines are now evident over the majority of the Affected Area. | Olive trees (confirmed through the site visit) are evident approximately 70 m west of the Affected Area in the 2010 aerial. |
| | There is little to no change until present, other than a few small 'polytunnels' being evident in the southern portion of the Affected Area, immediately east of the residential dwelling, in 2018 and 2020. | Development of residential dwellings continues through to present with no other notable changes in the surrounding area. |

³ Aerial imagery available from 1945, 1949, 1956, 1967, 1976, 1986-1989, 1997, 2004, 2010, 2014, 2018, 2020, 2023



| Item | On-site | Off-site | |
|-----------------|---|--|--|
| Historical maps | Historical maps provide no notable information regarding the Affected Area. | Historical maps provide no notable information regarding the surrounding land use. | |

5.2 Historical Business Directories

5.2.1 On-site businesses

The Lotsearch EnviroPro report did not return any business listings for the Affected Area.

5.2.2 Off-site businesses

A number of historical businesses were identified off-site; however, none were of note and none would constitute an activity as described in Schedule 1 of the Practice Direction.

5.3 Certificates of Title

Historical Titles relating to the Affected Area were obtained and reviewed, copies of which are included in Appendix B along with a tabulated list of ownership history. A summary is presented below:

- Record of ownership extended back to 1878.
- Ownership history from 1878 to 1950 was the same across the Affected Area, comprising largely of ownership by individuals being farmers and graziers.
- Beyond 1950 the land appears to have been subdivided with various owners across the various Lots created; however, none are of note and comprise largely private individuals.
- GTR acquired all the Affected Area in 2022.



5.4 Site History Summary

5.4.1 Practice Direction Schedule 1 Activities – On-site

The table below summarises the PCAs, and where relevant the Class 1, Class 2 and Class 3 activities (as per Schedule 1 of the Practice Direction) identified as a result of the historical review, as occurring or having the potential to have occurred on the Affected Area.

| Class of activity (Schedule 1 of the Practice Direction) | On-site use observed |
|---|---|
| Class 1 | Nil |
| Class 2 | Nil |
| Class 3 | Nil |
| Other | Agricultural use (including horticulture) |

5.4.2 Practice Direction Schedule 1 Activities – Off-site

The table below summarises the PCAs, and where relevant the Class 1, 2 and 3 activities (as per Schedule 1 of the Practice Direction) positively identified as occurring in the surrounding land uses, including within 60 m of the Affected Area (i.e., on adjacent land), as a result of the historical review.

| Class of activity (Schedule 1 of the Practice Direction) | Within 60 m or less (i.e., on adjacent land) | Greater than 60 m and within 200 m |
|--|---|---|
| Class 1 | Nil | Nil |
| Class 2 | Nil | Nil |
| Class 3 | Nil | Nil |
| Other | Agricultural use (including horticulture) | Agricultural use (including horticulture) |



6.0 ENVIRONMENTAL SETTING

Primary data provided by Lotsearch (as marked below) is presented in Appendix A. Additional sources of data are noted where relevant.

| Item and source | Short description | Further description | | | |
|---|--------------------------------------|--|--|--|--|
| Topography (site walkover) | Flat and between 0 m and 10 m AHD | The Affected Area was observed to be low lying and very flat, potentially with a very slight slope from the northwest down to the southeast towards Currency Creek. The Affected Area is likely between 0 m AHD and 10 m AHD. | | | |
| Surface water (LocationSA Viewer ⁴) | Currency Creek 150 m east | Surface water runoff is likely to be to the south / southeast towards Currency Creek (150 m east) and in turn the Lower Murray. Currency Creek feeds into the Goolwa or Lower Murray river approximately 700 m southeast of the Affected Area. | | | |
| Surface geology Calcreted calcarenite of the (Lotsearch) Bridgewater Formation with some Blanchetown Clay | | The majority of the Affected Area is likely underlain by the Bridgewater Formation, which at this location would likely comprise calcreted calcarenite (i.e. limestone). This can be seen to be outcropping at surface in parts of the Affected Area. Stockpiles of limestone boulders were also present at the Affected Area. | | | |
| | | Some parts of the Affected Area may also be underlain by Blanchetown Clay. | | | |
| Presence of PASS and AASS (Lotsearch) | Low probability of PASS or AASS | There is a low probability of occurrence of PASS or AASS at the Affected Area (5% to 70% chance of occurrence). | | | |
| Depth to groundwater (Lotsearch and DEW) | Likely 5 m depth or less | Groundwater beneath the Affected Area is likely to be encountered in the calcrete of the Bridgewater Formation and will likely be at 5 m depth or less and hydraulicly connected to the adjacent Currency Creek. | | | |
| Groundwater flow direction | Likely east-southeast | Groundwater flow direction is likely to be towards Currency Creek and / or the Goolwa or Lower Murray river. | | | |
| Groundwater use (Lotsearch) | Low use and varied salinity | There are only eight registered wells within 2 km of the Affected Area, indicating that groundwater is not a well-used resource in the area. Only two wells are listed as operational, the nearest being >500m northeast and listed as an irrigation well. | | | |
| | | TDS levels in the wells within 2 km varies between <1000 mg/L up to >6,000 mg/L indicating variable groundwater quality. | | | |



7.0 SUMMARY OF KEY FINDINGS

7.1 Current use of the Affected Area

- The Affected Area comprises vacant, former agricultural land including a single residential dwelling.
- No current PCAs listed in Schedule 1 of the Practice Direction were observed at the Affected Area.

7.2 Site history

- The history of the Affected Area is relatively well understood.
- The Affected Area is likely to have been vacant land and/or potentially used for broadacre agriculture or grazing of livestock until the late 1970s. A portion of the Affected Area was used for the growing of fruit or olive trees from this time potentially until 2010. Since 2010 the Affected Area appears to have been vacant (with the exception of the residential dwelling).
- The residential dwelling was constructed at the Affected Area in the 1990s.
- There is no evidence to suggest that any activities have historically occurred at the Affected Area that would warrant consideration as a Class 2 Agricultural activity as described in Schedule 1 of the Practice Direction.
- While the historic growing of fruit or olive trees at the Affected Area can be considered a PCA, based on the update to Version 2 of the Practice Direction (June 2022) and removal of "...agricultural activities (including horticulture)... " from the Class 3 list of activities, it is not considered to be a PCA for the purpose of the Practice Direction.

7.3 Surrounding area use and history

- The area surrounding the Affected Area (and within 200 m) was observed to have been largely vacant land and/or potentially used for broadacre agriculture or grazing of livestock, similar to the Affected Area. This has included the occasional growing of olive or fruit trees from the 1970s.
- Residential development commenced in the surrounding area in the 1970s and this has continued to current day, with denser housing to the south of the Affected Area.
- In particular, no PCAs listed in Schedule 1 of the Practice Direction were identified on adjacent land (i.e. within 60 m) or within 200 m of the Affected Area.



7.4 Summary of PCAs

7.4.1 Practice Direction Schedule 1 Activities – On-site

The table below summarises the PCAs, and where relevant the Class 1, Class 2 and Class 3 activities (as per Schedule 1 of the Practice Direction) identified.

| Class of activity (Schedule 1 of the Practice Direction) | On-site use observed |
|---|---|
| Class 1 | Nil |
| Class 2 | Nil |
| Class 3 | Nil |
| Other | Agricultural use (including horticulture) |

7.4.2 Practice Direction Schedule 1 Activities – Off-site

The table below summarises the PCAs, and where relevant the Class 1, 2 and 3 activities (as per Schedule 1 of the Practice Direction) positively identified.

| Class of activity (Schedule 1 of the Practice Direction) | Within 60 m or less (i.e., on adjacent land) | on adjacent Of note greater than 60 m | | |
|--|---|---|--|--|
| Class 1 | Nil | Nil | | |
| Class 2 | Nil | Nil | | |
| Class 3 | Nil | Nil | | |
| Other | Agricultural use (including horticulture) | Agricultural use (including horticulture) | | |

8.0 PRELIMINARY CONCEPTUAL SITE MODEL

This preliminary site-specific conceptual site model (CSM) summarises and links the various findings of the PSI as they relate to the sources, pathways and receptors (if any) and to activities located on the Affected Area or on adjacent land only. The intention is to simplify and assist in understanding whether, through potential or actual source-pathway-receptor linkages, site contamination may exist at the Affected Area due to on- and off-site historical activities and current practices. It also intends to highlight key gaps that may inform additional investigation.

8.1 On-site sources

| On-site Activity | Potentially contaminating activity in Practice Direction? | Known or potential? (i.e., impact confirmed through detailed investigation)? | Affected media | Key chemicals of concern | Pathways | Receptors | Likelihood of complete receptor linkage |
|------------------------------------|--|--|----------------|--------------------------|--|---|--|
| Agricultural use (horticulture) | No | Potential | Shallow soil | Metals and pesticides | Direct exposure (i.e., ingestion, inhalation and absorption) | Construction workers Maintenance workers Future site occupants | Low given the following No evidence of store No evidence of interapplication of agriculation of agriculation in accordance instructions – if used The period of time of may have been used chemicals are not type |

8.2 Off-site sources within 60 m

| Off-site Activity | Potentially contaminating activity in Practice Direction? | Known or potential? (i.e., impact confirmed through detailed investigation)? | Affected media | Key chemicals of concern | Pathways | Receptors | Likelihood of complete receptor linkage |
|---|--|--|----------------|--------------------------|--|--------------------------|--|
| Agricultural use (low risk activities only) | No | Potential | Shallow soil | Metals and pesticides | Indirect exposure (i.e., ingestion, inhalation and absorption of groundwater impacted by the activity) | Future site occupants | Risk to groundwater low groundwater at the Affe |



| te source-pathway- | Risks associated with site contamination |
|---|--|
| ıg: | Low |
| orage of chemicals on site. | |
| tensive or inappropriate cultural chemicals beyond ce with manufacturer's ed at all. | |
| e over which the chemicals ed and given that these typically persistent. | |

| e source-pathway- | Risks associated with site contamination |
|--|--|
| ow, plus likelihood of use of fected Area is low. | Low |



9.0 CONCLUSIONS AND RECOMMENDATIONS

9.1 Code Amendment Considerations

9.1.1 Suitability of the Affected Area

- While the PSI has highlighted prior activities at the Affected Area (agricultural use) that represent potentially contaminating activities (PCAs), these PCAs are considered to be of low risk with respect to site contamination.
- With the above in mind, the land is considered suitable for a Code Amendment that supports the proposed Residential Park policy and associated uses.

9.1.2 Conditions for approval of the Code Amendment

- As described in more detail below (refer Section 11.2.2), the introduction of the *Planning, Development and Infrastructure Act* 2016 and related statutory instruments (including the Practice Direction) have resulted in a formalised process for assessing site contamination at Development Application stage for both land division and/or a change in use.
- In light of conclusions regarding suitability of the Affected Area for the proposed Code Amendment (Section 9.1.1) and that contamination will be considered in accordance with the above referenced 'formalised process' at Development Application stage, no further contamination investigations are proposed in support of the Code Amendment.

9.2 Future assessment and Development Approval

- Assuming the Code Amendment is successful, GTR will need to obtain Development Approval for both land division (if required) and/or the change in use.
- If not considered vacant, the current use of the Affected Area would be considered *Item 6: Primary Production* in accordance with the Table 1 in the Practice Direction. The proposed Residential Park use, in accordance with the Practice Direction, would be considered *Item 1: Residential Class 1*. Further, *Item 1: Residential Class 1* is considered a 'sensitive use' in accordance with the Practice Direction.
- On the basis of the above and in accordance with the requirements of the PDI Act 2016 and its related Statutory Instruments, for lodgement the Development Application may propose both:
 - o a change in the use of land to a more sensitive use; and
 - o in the case of land division, a sensitive use.

Lodgement documents will therefore need to include a Site Contamination Declaration Form (Schedule 2 of Practice Direction 14) substantiated and accompanied by (as a minimum) a Preliminary Site Investigation Reports ('PSI).

- The information included herein (with minor revision) can be used for lodgement if accompanied by a Site Contamination Declaration form. Further, should any further investigation be undertaken in the meantime (e.g. a geotechnical assessment), the results of this information could be used to supplement the findings of the PSI and further substantiate the Site Contamination Declaration.
- No issues have been identified that would result in referral of the Application to SA EPA with respect to a
 proposed change in land use or land division.



10.0 LIMITATIONS

- This report is provided for use solely by Toby Carter Consulting's Client and persons acting on their behalf. Toby
 Carter Consulting has no responsibility and offers no reliance to any other person who relies or makes decisions
 based upon this report or who makes any other use of this report.
- This report has been prepared in the context of meeting the objectives described in it. Toby Carter Consulting accepts no responsibility for use of the report to meet any other objectives.
- The passage of time may affect the accuracy and applicability of the assessment and advice documented in this report. The report is based upon the information and other circumstances that existed and were known when the assessment was undertaken, and this report was prepared.



APPENDIX A

Lotsearch EnviroPro Report LS051336 EP



Date: 28 Dec 2023 15:48:40 Reference: LS051336 EP Address: 4-16 Banfield Road, Goolwa North, SA 5214

Disclaimer:

The purpose of this report is to provide an overview of some of the site history, environmental risk and planning information available, affecting an individual address or geographical area in which the property is located. It is not a substitute for an on-site inspection or review of other available reports and records. It is not intended to be, and should not be taken to be, a rating or assessment of the desirability or market value of the property or its features. You should obtain independent advice before you make any decision based on the information within the report. The detailed terms applicable to use of this report are set out at the end of this report.

Dataset Listing

Datasets contained within this report, detailing their source and data currency:

| Dataset Name | Custodian | Supply Date | Currency Date | Update Frequency | Dataset Buffer (m) | | No. Features within 100m | No. Features within Buffer |
|--|--|----------------|------------------|---------------------|--------------------------|---|-----------------------------------|-------------------------------------|
| Cadastre Boundaries | Precisely | 23/03/2023 | 23/03/2023 | Quarterly | - | - | - | - |
| EPA Site Contamination Index | EPA South Australia | 27/11/2023 | 27/11/2023 | Monthly | 1000m | 0 | 0 | 0 |
| EPA Environmental Protection Orders | EPA South Australia | 24/11/2023 | 24/11/2023 | Monthly | 1000m | 0 | 0 | 0 |
| EPA Environmental Authorisations | EPA South Australia | 24/11/2023 | 24/11/2023 | Monthly | 1000m | 0 | 0 | 0 |
| Contamination Assessment Areas | EPA South Australia | 27/11/2023 | 27/11/2023 | Quarterly | 1000m | 0 | 0 | 0 |
| EPA Groundwater Prohibition Areas | EPA South Australia | 27/11/2023 | 20/08/2022 | Monthly | 1000m | 0 | 0 | 0 |
| | | 27/11/2023 | 22/08/2023 | Monthly | 2000m | 0 | 0 | 0 |
| Defence PFAS Investigation & Department of Defence Management Program - Investigation Sites | | 28/11/2023 | 28/11/2023 | Monthly | 2000m | 0 | 0 | 0 |
| Defence PFAS Investigation & Department of Defence Management Program - Management Sites | | 28/11/2023 | 28/11/2023 | Monthly | 2000m | 0 | 0 | 0 |
| Airservices Australia National PFAS Management Program | Airservices Australia | 28/11/2023 | 28/11/2023 | Monthly | 2000m | 0 | 0 | 0 |
| Defence Controlled Areas | efence Controlled Areas Department of Defence | | 10/10/2023 | Quarterly | 2000m | 0 | 0 | 0 |
| Defence 3 Year Regional Contamination Investigation Program | Department of Defence | 19/10/2023 | 02/09/2022 | Quarterly | 2000m | 0 | 0 | 0 |
| National Unexploded Ordnance (UXO) | Department of Defence | 10/10/2023 | 10/10/2023 | Quarterly | 2000m | 0 | 0 | 0 |
| National Waste Management Facilities Database | | | 07/03/2017 | Annually | 1000m | 0 | 0 | 0 |
| EPA Collection Depots | EPA South Australia | 27/11/2023 | 20/08/2022 | Quarterly | 1000m | 0 | 0 | 0 |
| National Liquid Fuel Facilities | Geoscience Australia | 20/09/2023 | 07/09/2020 | Annually | 1000m | 0 | 0 | 0 |
| Historical Business Directories (Premise & Intersection Matches) | Hardie Grant, Sands & McDougall | | | Not required | 150m | 0 | 2 | 2 |
| Historical Business Directories (Road & Area Matches) | Hardie Grant, Sands & McDougall | | | Not required | 150m | - | 3 | 3 |
| UBD Business Directory Dry Cleaners & Motor Garages/Service Stations (Premise & Intersection Matches) | Hardie Grant, Sands & McDougall | | | Not required | 500m | 0 | 0 | 0 |
| UBD Business Directory Dry Cleaners & Motor Garages/Service Stations (Road & Area Matches) | Hardie Grant, Sands & McDougall | | | Not required | 500m | - | 0 | 0 |
| Mines and Mineral Deposits | Department for Energy and Mining | 18/10/2023 | 18/10/2023 | Quarterly | 1000m | 0 | 0 | 0 |
| Hydrogeology Map of Australia | Commonwealth of Australia (Geoscience Australia) | 20/03/2023 | 19/08/2019 | Annually | 1000m | 1 | 1 | 1 |
| Groundwater Aquifers | Department for Environment and Water | 16/06/2023 | 01/01/2008 | Annually | 1000m | 1 | 2 | 2 |
| Drillholes | Department for Environment and Water | 18/10/2023 | 18/07/2023 | Quarterly | 2000m | 0 | 0 | 8 |
| Surface Geology 1:100,000 | Department for Energy and Mining | 12/07/2018 | 01/07/2018 | Annually | 1000m | 2 | 3 | 3 |
| Geological Linear Structures 1:100,000 | Department for Energy and Mining | 12/07/2018 | 01/07/2018 | Annually | 1000m | 0 | 0 | 0 |
| Atlas of Australian Soils | ABARES | 19/05/2017 | 17/02/2011 | Annually | 1000m | 0 | 1 | 3 |
| Soil Types | Department for Environment and Water | 12/07/2018 | 01/07/2009 | Annually | 1000m | 4 | 5 | 8 |
| Atlas of Australian Acid Sulfate Soils | CSIRO | 19/01/2017 | 21/02/2013 | Annually | 1000m | 1 | 2 | 2 |

| Dataset Name | Custodian | Supply Date | Currency Date | Update Frequency | Dataset Buffer (m) | No. Features On-site | No. Features within 100m | No. Features within Buffer |
|--|--|----------------|------------------|---------------------|--------------------------|----------------------------|-----------------------------------|-------------------------------------|
| Acid Sulfate Soil Potential | Department for Environment and Water | 25/05/2023 | 18/02/2020 | Annually | 1000m | 1 | 1 | 2 |
| Soil Salinity - Watertable Induced | Department for Environment and Water | 06/12/2023 | 18/02/2020 | Annually | 1000m | 2 | 3 | 4 |
| Soil Salinity - Non-watertable | Department for Environment and Water | 06/12/2023 | 18/02/2020 | Annually | 1000m | 2 | 3 | 4 |
| Soil Salinity - Non-watertable (magnesia patches) | Department for Environment and Water | 06/12/2023 | 18/02/2020 | Annually | 1000m | 1 | 1 | 2 |
| Planning and Design Code - Zones | Attorney-General's Department | 30/11/2023 | 12/10/2023 | Monthly | 1000m | 2 | 5 | 6 |
| Planning and Design Code - Subzones | Attorney-General's Department | 30/11/2023 | 29/06/2023 | Monthly | 1000m | 0 | 1 | 1 |
| Land Use Generalised 2020 | Department of Planning, Transport and Infrastructure | 04/12/2023 | 05/05/2023 | Annually | 1000m | 3 | 5 | 11 |
| Commonwealth Heritage List | Australian Government Department of Agriculture, Water and the Environment | 20/10/2023 | 13/04/2022 | Annually | 1000m | 0 | 0 | 0 |
| National Heritage List | Australian Government Department of Agriculture, Water and the Environment | 20/10/2023 | 13/04/2022 | Annually | 1000m | 0 | 0 | 0 |
| State Heritage Areas | Department for Environment and Water | 26/05/2023 | 18/02/2020 | Annually | 1000m | 0 | 0 | 0 |
| SA Heritage Places | Department for Environment and Water | 20/11/2023 | 23/09/2021 | Quarterly | 1000m | 0 | 0 | 0 |
| Aboriginal Land | Department for Energy and Mining | 26/05/2023 | 26/09/2022 | Annually | 1000m | 0 | 0 | 0 |
| Planning and Design Code - Overlays - Bushfire | Attorney-General's Department | 30/11/2023 | 30/11/2023 | Monthly | 1000m | 2 | 2 | 2 |
| Bushfires and Prescribed Burns History | Department for Environment and Water | 25/05/2023 | 24/02/2020 | Annually | 1000m | 0 | 0 | 0 |
| Planning and Design Code - Overlays - Flooding | Attorney-General's Department | 30/11/2023 | 30/11/2023 | Monthly | 1000m | 2 | 2 | 2 |
| Native Vegetation Floristic Areas - NVIS - State-wide | Department for Environment and Water | 21/03/2023 | 14/02/2022 | Annually | 1000m | 0 | 0 | 14 |
| Groundwater Dependent Ecosystems Atlas | Bureau of Meteorology | 05/06/2023 | 01/06/2023 | Annually | 1000m | 0 | 0 | 5 |
| Inflow Dependent Ecosystems Likelihood | Bureau of Meteorology | 05/06/2023 | 01/06/2023 | Annually | 1000m | 0 | 0 | 13 |
| Ramsar Wetland Areas | Department for Environment and Water | 09/05/2023 | 01/11/2022 | Annually | 1000m | 0 | 0 | 1 |

Site Diagram

4-16 Banfield Road, Goolwa North, SA 5214





Topographic Features

4-16 Banfield Road, Goolwa North, SA 5214

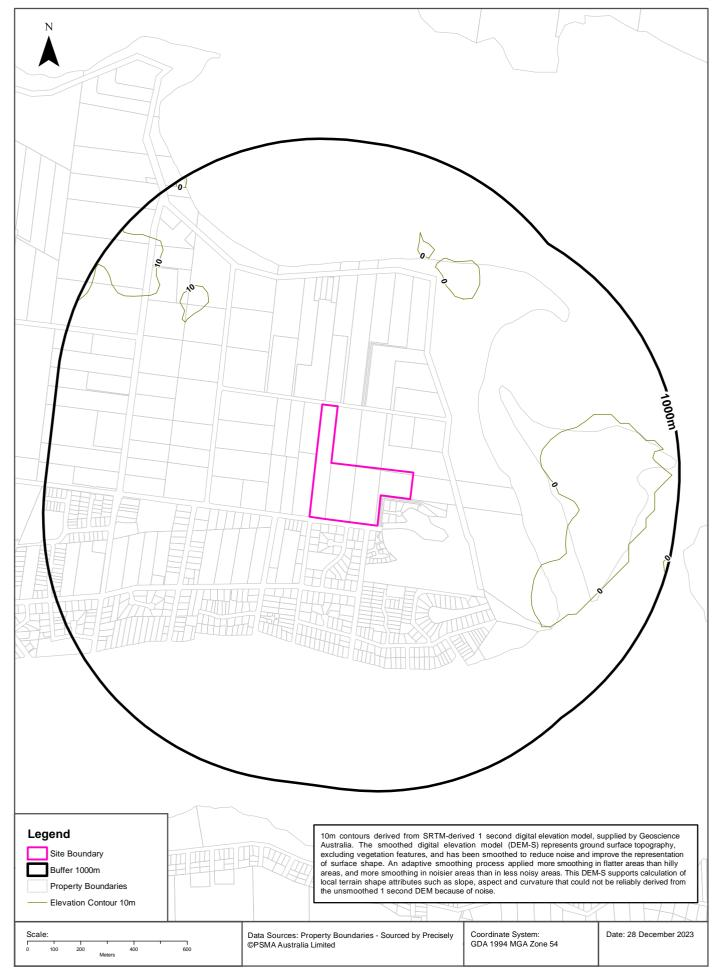




Elevation Contours

4-16 Banfield Road, Goolwa North, SA 5214





EPA Contaminated Land

4-16 Banfield Road, Goolwa North, SA 5214

EPA Site Contamination Index

Sites on the EPA Contamination Index within the dataset buffer:

| Notification No | Туре | Address | Activity | Status | LocConf | Dist | Dir |
|--------------------|----------------------|---------|----------|--------|---------|------|-----|
| N/A | No records in buffer | | | | | | |

Site Contamination Index Data Source: EPA South Australia

EPA Public Register

4-16 Banfield Road, Goolwa North, SA 5214

EPA Environment Protection and Clean Up Orders

EPA Environment Protection and Clean Up Orders, within the dataset buffer:

| Record No. | Record Type | Record Status | Entity | Site Address | Activity | EPA Register Status | LocConf | Dist | Dir |
|---------------|-------------------------|------------------|--------|--------------|----------|---------------------------|---------|------|-----|
| N/A | No records in buffer | | | | | | | | |

Authorisations Data Source: EPA South Australia

EPA Public Register

4-16 Banfield Road, Goolwa North, SA 5214

EPA Authorisations and Applications

EPA Authorisations and Authorisation Applications within the dataset buffer:

| Record No. | Record Type | Record Status | Entity | Site Address | Activity | EPA Register Status | LocConf | Dist | Dir |
|---------------|-------------------------|------------------|--------|--------------|----------|---------------------------|---------|------|-----|
| N/A | No records in buffer | | | | | | | | |

Authorisations Data Source: EPA South Australia

Contamination Assessment and Groundwater Prohibition Areas

4-16 Banfield Road, Goolwa North, SA 5214

Contamination Assessment Areas

Contamination Assessment Areas published by the EPA within the dataset buffer:

| Map Id | Area Name | Map Link | Status | Location Confidence | Distance | Direction |
|--------|-----------|----------|--------|------------------------|----------|-----------|
| N/A | | | | | | |

Assessment Areas Data Source: EPA South Australia

Contamination Assessment and Groundwater Prohibition Areas

4-16 Banfield Road, Goolwa North, SA 5214

EPA Groundwater Prohibition Areas

EPA Groundwater Prohibition Areas within the dataset buffer:

| Map Id | Site Name | Location Confidence | Distance | Direction |
|--------|----------------------|------------------------|----------|-----------|
| N/A | No records in buffer | | | |

Groundwater ProhibitionAreas Data Source: EPA South Australia

PFAS Investigation & Management Programs

4-16 Banfield Road, Goolwa North, SA 5214

EPA PFAS Site Investigations

Sites identified by the EPA as requiring PFAS contamination investigation within the dataset buffer:

| Record ID | Site Name | Document Link | Location Confidence | Distance | Direction |
|-----------|----------------------|---------------|------------------------|----------|-----------|
| N/A | No records in buffer | | | | |

EPA PFAS Site Investigations Custodian: EPA South Australia

Defence PFAS Investigation & Management Program Investigation Sites

Sites being investigated by the Department of Defence for PFAS contamination within the dataset buffer:

| Map ID | Base Name | Address | Location Confidence | Distance | Direction |
|--------|----------------------|---------|------------------------|----------|-----------|
| N/A | No records in buffer | | | | |

Defence PFAS Investigation & Management Program Data Custodian: Department of Defence, Australian Government

Defence PFAS Investigation & Management Program Management Sites

Sites being managed by the Department of Defence for PFAS contamination within the dataset buffer:

| Map ID | Base Name | Address | Location Confidence | Distance | Direction |
|--------|----------------------|---------|------------------------|----------|-----------|
| N/A | No records in buffer | | | | |

Defence PFAS Investigation & Management Program Data Custodian: Department of Defence, Australian Government

Airservices Australia National PFAS Management Program

Sites being investigated or managed by Airservices Australia for PFAS contamination within the dataset buffer:

| Map ID | Site Name | Impacts | Location Confidence | Distance | Direction |
|--------|----------------------|---------|------------------------|----------|-----------|
| N/A | No records in buffer | | | | |

Airservices Australia National PFAS Management Program Data Custodian: Airservices Australia

Defence Sites and Unexploded Ordnance

4-16 Banfield Road, Goolwa North, SA 5214

Defence Controlled Areas (DCA)

Defence Controlled Areas provided by the Department of Defence within the dataset buffer:

| Site ID | Location Name | Loc Conf | Dist | Dir |
|---------|----------------------|----------|------|-----|
| N/A | No records in buffer | | | |

Defence Controlled Areas, Data Custodian: Department of Defence, Australian Government

Defence 3 Year Regional Contamination Investigation Program (RCIP)

Sites which have been assessed as part of the Defence 3 Year Regional Contamination Investigation Program within the dataset buffer:

| Property ID | Base Name | Address | Known Contamination | Loc Conf | Dist | Dir |
|-------------|----------------------|---------|------------------------|-------------|------|-----|
| N/A | No records in buffer | | | | | |

Defence 3 Year Regional Contamination Investigation Program, Data Custodian: Department of Defence, Australian Government

National Unexploded Ordnance (UXO)

Sites which have been assessed by the Department of Defence for the potential presence of unexploded ordnance within the dataset buffer:

| Site ID | Location Name | Category | Area Description | Additional Information | Commonwealth | Loc Conf | Dist | Dir |
|---------|----------------------|----------|---------------------|---------------------------|--------------|-------------|------|-----|
| N/A | No records in buffer | | | | | | | |

National Unexploded Ordnance (UXO), Data Custodian: Department of Defence, Australian Government

Waste Management and Liquid Fuel Facilities

4-16 Banfield Road, Goolwa North, SA 5214

National Waste Management Site Database

Sites on the National Waste Management Site Database within the dataset buffer:

| Site Id | Owner | Name | Address | Suburb | Class | Revised Date | Location Confidence | Distance | Direction |
|------------|-------------------------|------|---------|--------|-------|-----------------|------------------------|----------|-----------|
| N/A | No records in buffer | | | | | | | | |

Waste Management Facilities Data Source: Australian Government Geoscience Australia Creative Commons 3.0 © Commonwealth of Australia http://creativecommons.org/licenses/by/3.0/au/deed.en

EPA Approved Container Collection Depots

EPA approved container collection depots within the dataset buffer:

| MapId | Name | Address | Suburb | Loc Conf | Distance | Direction |
|-------|----------------------|---------|--------|----------|----------|-----------|
| N/A | No records in buffer | | | | | |

Collection Depot Data Source: EPA South Australia

National Liquid Fuel Facilities

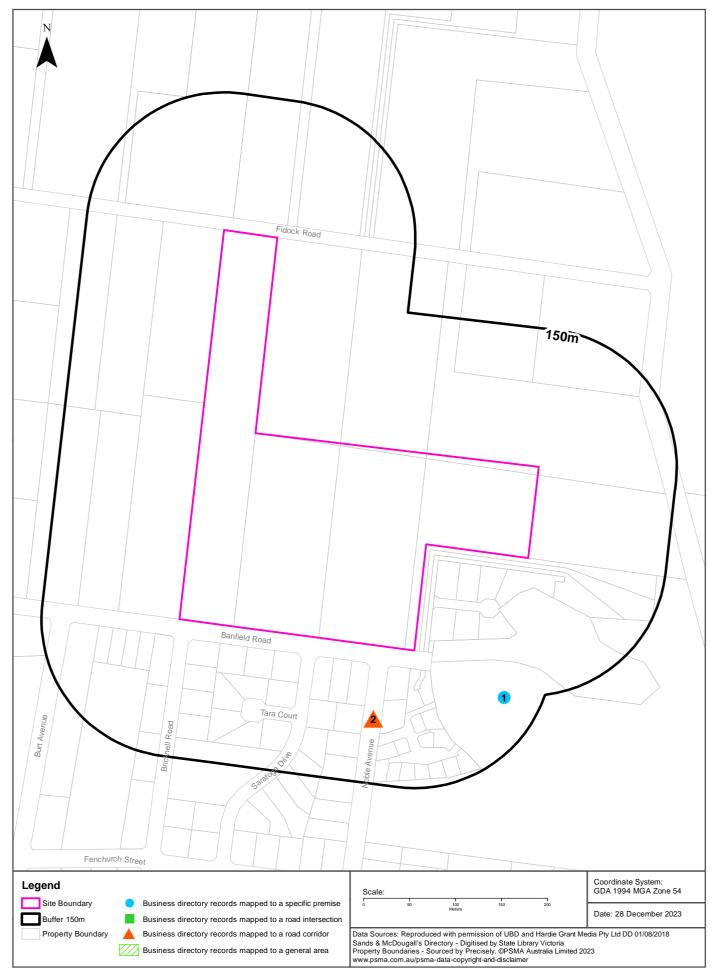
National Liquid Fuel Facilties within the dataset buffer:

| Map Id | Owner | Name | Address | Suburb | Class | Operational Status | Operator | Revision Date | Loc Conf | Dist | Dir |
|-----------|-------------------------|------|---------|--------|-------|-----------------------|----------|------------------|-------------|------|-----|
| N/A | No records in buffer | | | | | | | | | | |

National Liquid Fuel Facilities Data Source: Geoscience Australia Creative Commons 3.0 © Commonwealth of Australia http://creativecommons.org/licenses/by/3.0/au/deed.en

Historical Business Directories





Historical Business Directories

4-16 Banfield Road, Goolwa North, SA 5214

Business Directory Records 1910-1991 Premise or Road Intersection Matches

Universal Business Directory and Sands & McDougall Directory records, from years 1991, 1973, 1965, 1955, 1950, 1940, 1930, 1920 & 1910, mapped to a premise or road intersection within the dataset buffer:

| Map Id | Business Activity | Premise | Ref No. | Year | Location Confidence | Distance to Property Boundary or Road Intersection | Direction |
|--------|--|--|---------|------|------------------------|--|------------|
| 1 | FISH BAIT SUPPLIERS. | Goolwa Caravan Park, Noble Ave. Goolwa | 4534 | 1991 | Premise Match | 22m | South East |
| | CAMPING GROUNDS &/OR CARAVAN PARKS. | Goolwa Caravan Park, Noble Ave., Goolwa | 4492 | 1991 | Premise Match | 22m | South East |

Business Directory Records 1910-1991 Road or Area Matches

Universal Business Directory and Sands & McDougall Directory records, from years 1991, 1973, 1965, 1955, 1950, 1940, 1930, 1920 & 1910, mapped to a road or an area, within the dataset buffer. Records are mapped to the road when a building number is not supplied, cannot be found, or the road has been renumbered since the directory was published:

| Map Id | Business Activity | Premise | Ref No. | Year | Location Confidence | Distance to Road Corridor or Area |
|--------|--------------------------------------|---|---------|------|------------------------|--|
| 2 | 2 CONVENTION & CONFERENCE VENUES. | Rivers End Resort Motel, Noble Ave . Goolwa | 4507 | 1991 | Road Match | 9m |
| | MOTELS. | Rivers End Resort Motel, Noble Ave. Goolwa | 4592 | 1991 | Road Match | 9m |
| | RESTAURANTS | Rivers End Restaurant, Noble Ave., Goolwa | 4685 | 1991 | Road Match | 9m |

Historical Business Directories

4-16 Banfield Road, Goolwa North, SA 5214

Dry Cleaners, Motor Garages & Service Stations 1930-1991 Premise or Road Intersection Matches

Dry Cleaners, Motor Garages & Service Stations from UBD Business Directories and Sands & McDougall's Directories, from years 1991, 1973, 1965, 1955, 1950, 1940 & 1930, mapped to a premise or road intersection, within the dataset buffer.

| Map Id | Business Activity | Premise | Ref No. | Year | Location Confidence | Distance to Property Boundary or Road Intersection | Direction |
|--------|----------------------|---------|---------|------|------------------------|--|-----------|
| N/A | No records in buffer | | | | | | |

Dry Cleaners, Motor Garages & Service Stations 1930-1991 Road or Area Matches

Dry Cleaners, Motor Garages & Service Stations from UBD Business Directories and Sands & McDougall's Directories, from years 1991, 1973, 1965, 1955, 1950, 1940 & 1930, mapped to a road or an area, within the dataset buffer. Records are mapped to the road when a building number is not supplied, cannot be found, or the road has been renumbered since the directory was published.

| Map Id | Business Activity | Premise | Ref No. | Year | Location Confidence | Distance to Road Corridor or Area |
|--------|----------------------|---------|---------|------|------------------------|--|
| N/A | No records in buffer | | | | | |





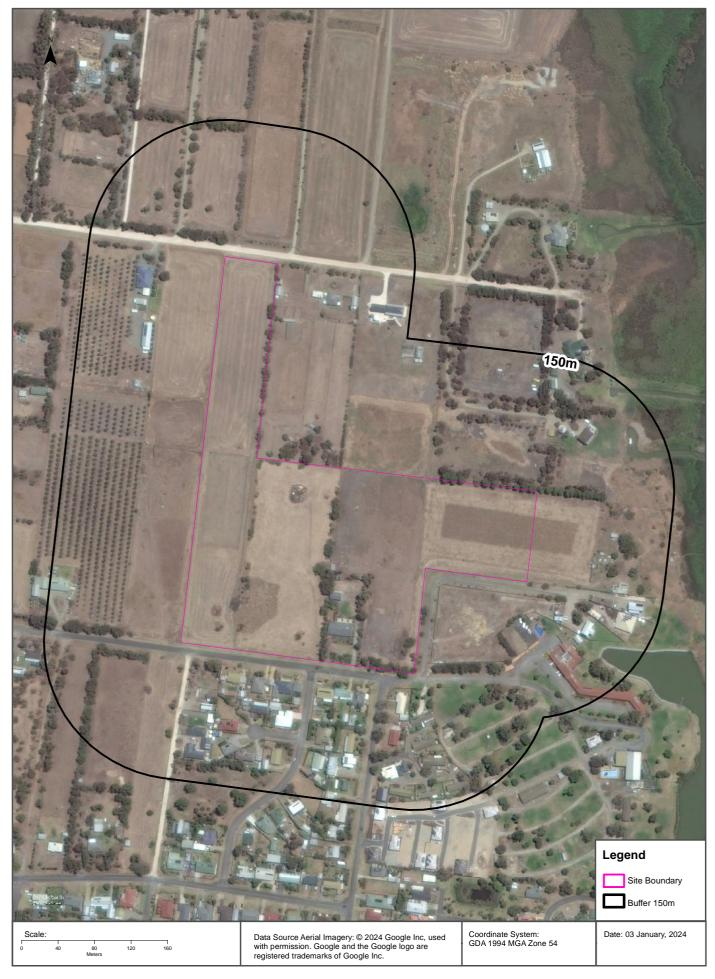
























Aerial Imagery 1986-1989 4-16 Banfield Road, Goolwa North, SA 5214




















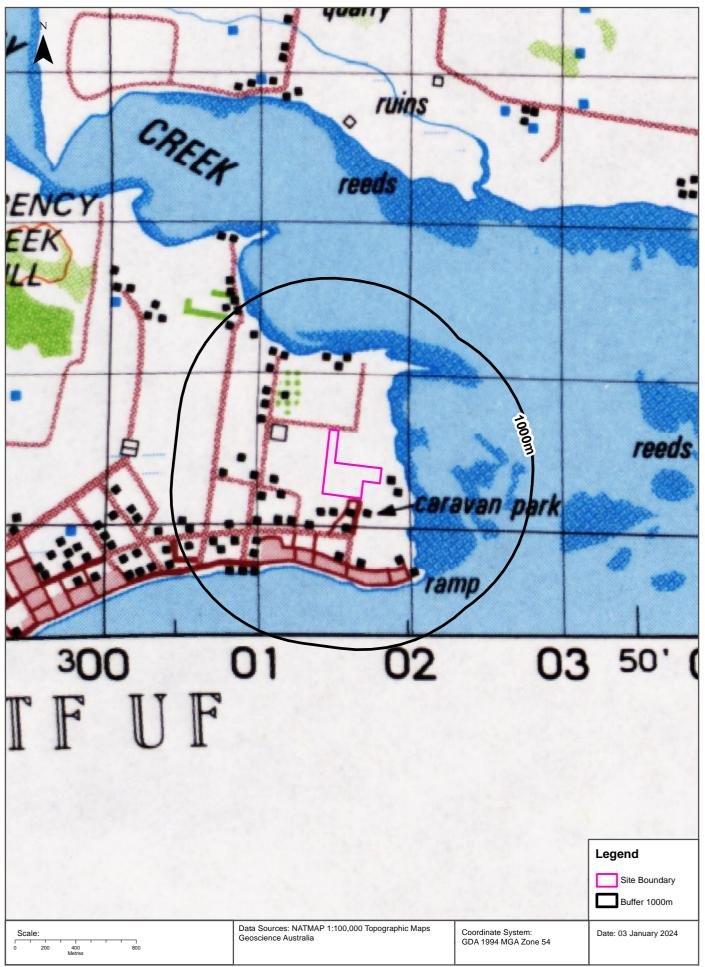






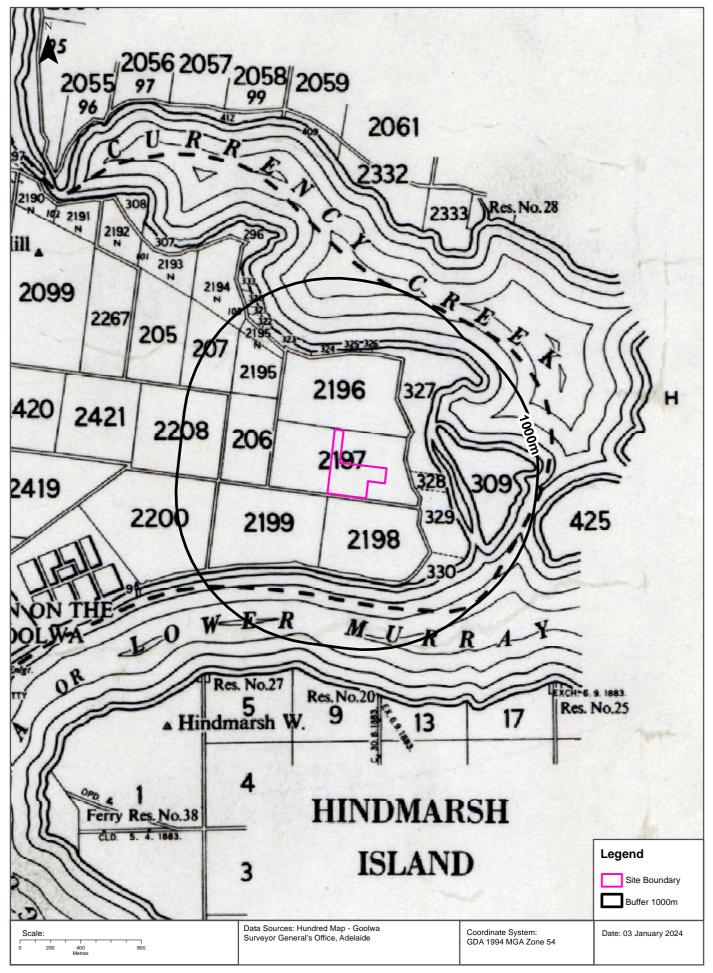
Historical Map 1982





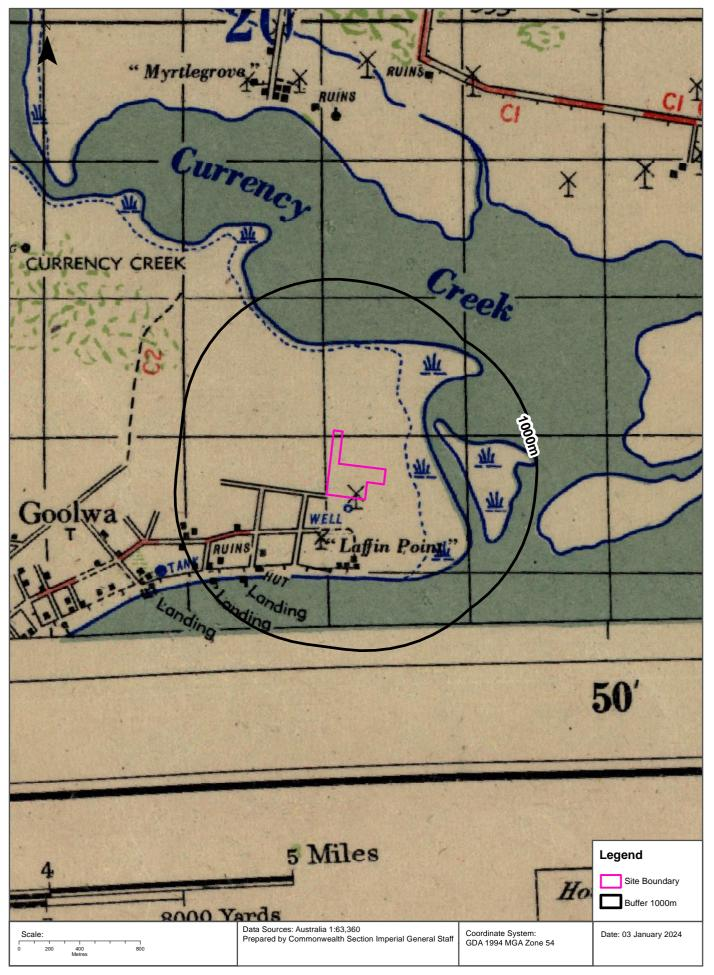
Historical Map 1961



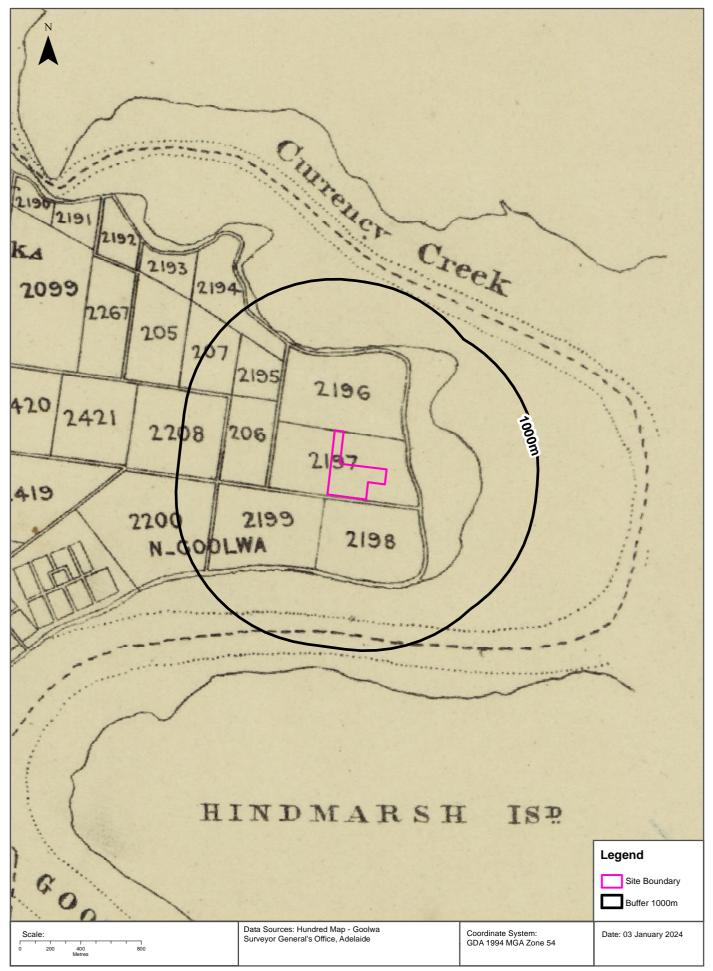


Historical Map c.1942









Mining

4-16 Banfield Road, Goolwa North, SA 5214

Mines and Mineral Deposits

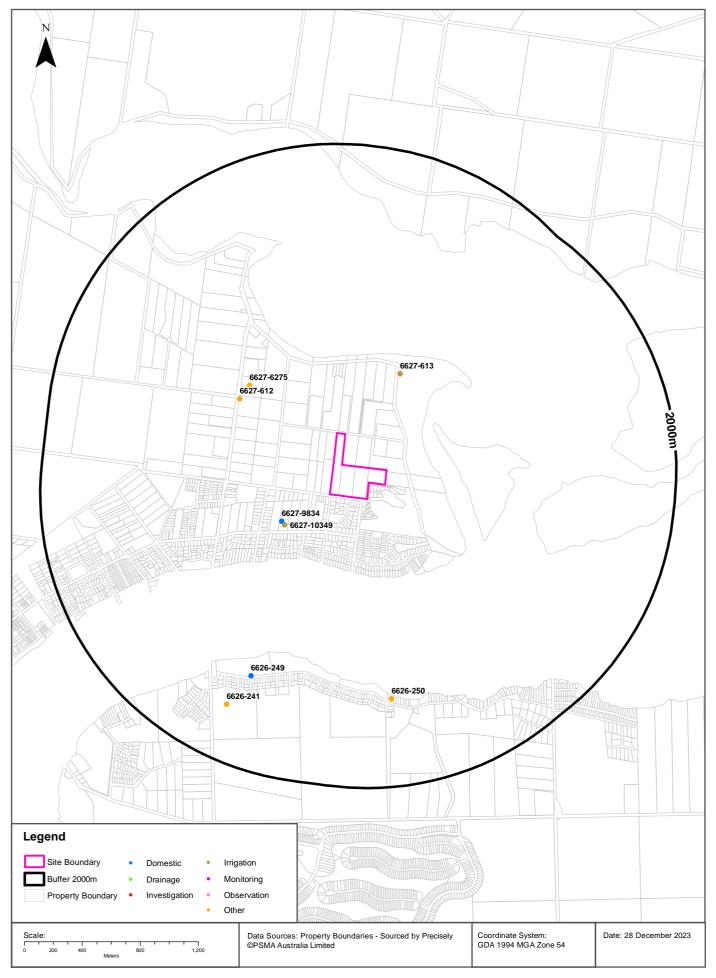
Mines and mineral deposits within the dataset buffer:

| Deposit No. | Name | Class | Status | Commodity | Year | Description | Dist | Dir |
|----------------|-------------------------|-------|--------|-----------|------|-------------|------|-----|
| N/A | No records in buffer | | | | | | | |

All Mines and Mineral Deposits Data Source: Dept. of State Development, Resources and Energy - South Australia Creative Commons 3.0 © Commonwealth of Australia http://creativecommons.org/licenses/by/3.0/au/deed.en

Drillholes





Hydrogeology & Groundwater

4-16 Banfield Road, Goolwa North, SA 5214

Hydrogeology

Description of aquifers within the dataset buffer:

| Description | Distance | Direction |
|--|----------|-----------|
| Porous, extensive aquifers of low to moderate productivity | 0m | On-site |

Hydrogeology Map of Australia : Commonwealth of Australia (Geoscience Australia) Creative Commons 4.0 © Commonwealth of Australia http://creativecommons.org/licenses/by/4.0

Groundwater Aquifers

Groundwater aquifers within the dataset buffer:

| Aquifer Code | Description | Distance | Direction |
|-----------------|---|----------|---------------|
| 20 | Sedimentary Rocks - basins include limestone, often cavernous, sandstone, sand shale and clay | 0m | On-site |
| 100 | ocean | 30m | South East |

Groundwater Aquifers Data Source: Dept. of Environment, Water and Natural Resources - South Australia Creative Commons 3.0 © Commonwealth of Australia http://creativecommons.org/licenses/by/3.0/au/deed.en

Drillholes

Drillholes within the dataset buffer:

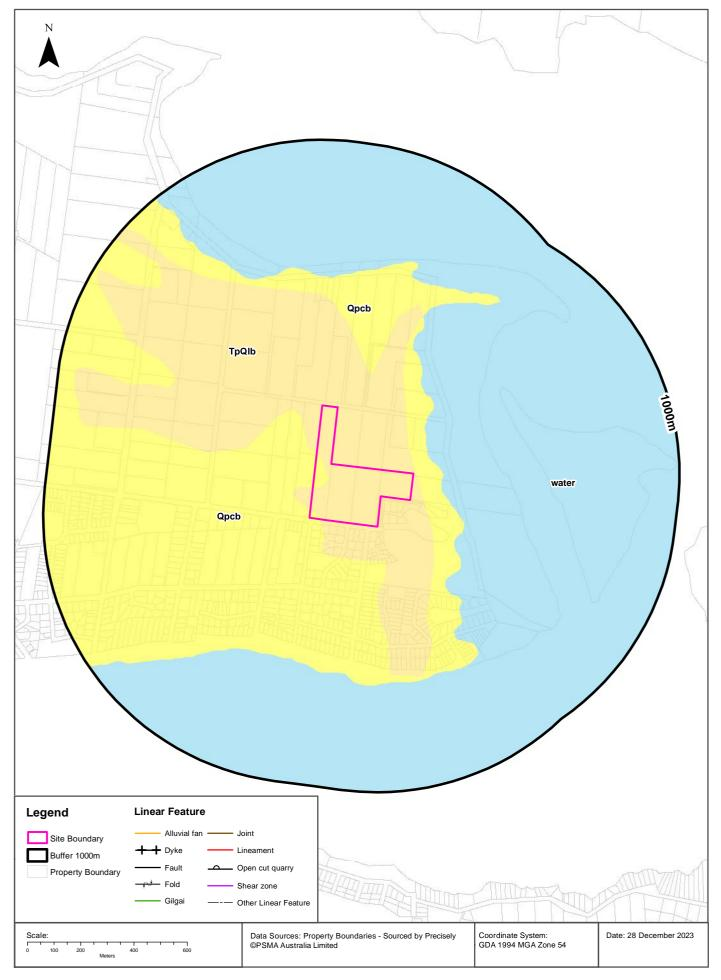
| Unit No | Drillhole No | Name | Status | Purpose | Drill Date | Max Depth | Ref Elev | Groun d Elev | PH | TDS | EC | Yield | DTW | SWL | RSWL | Dist | Dir |
|----------------|-----------------|------|-------------|--------------------|------------|--------------|-------------|-----------------|------|-----------|-----------|------------|-------|-------|--------|-----------|---------------|
| 6627- 10349 | 182198 | | | Irrigation | 1996-12-16 | 18.00 | | 3.03 | | 2966 3 | 4600 0 | 1.500 0 | 4.00 | 4.00 | -0.97 | 378m | South West |
| 6627- 9834 | 169375 | | | Domestic | 1998-06-10 | 9.00 | | 2.83 | | 6481 | 1131 0 | 0.500 0 | 2.50 | 2.50 | 0.33 | 383m | South West |
| 6627- 613 | 39033 | | Operational | Irrigation | | 60.96 | | 4.18 | | 1571 | 2834 | | | | | 563m | North East |
| 6627- 6275 | 44695 | | | | 1978-03-13 | 20.00 | | 6.66 | | | | 1.250 0 | 3.50 | 3.50 | 3.16 | 686m | North West |
| 6627- 612 | 39032 | | | | | 1.83 | | 5.04 | 6.50 | 855 | 1551 | | | | | 712m | North West |
| 6626- 249 | 38329 | | Operational | Domestic; Stock | 1985-04-03 | 17.00 | | 3.58 | 7.30 | 3758 | 6678 | 0.750 0 | 14.40 | 14.40 | -10.82 | 1371 m | South West |
| 6626- 250 | 38330 | | Backfilled | | 1984-12-13 | 12.20 | | 5.85 | | | | | 7.00 | 7.00 | -1.15 | 1394 m | South |
| 6626- 241 | 38321 | | | | 1984-12-12 | 6.00 | | 8.38 | 7.30 | 5039 | 8880 | 0.200 0 | 2.50 | 2.50 | 5.88 | 1622 m | South West |

Drillholes Data Source: Dept of Environment, Water and Natural Resources - South Australia

 $Creative\ Commons\ 4.0\ \Circle Commonwealth\ of\ Australia\ https://creativecommons.org/licenses/by/4.0/$

Geology 1:100,000





Geology

4-16 Banfield Road, Goolwa North, SA 5214

Surface Geology 1:100,000

Surface Geology Units within the dataset buffer:

| Map Unit Code | Name | Description | Parent Name | Province | Age | Min Age | Max Age | Dist | Dir |
|------------------|--------------------------|---|---|-----------------------|--------------------------|-------------|----------------|------|-------------|
| Qpcb | Bridgewater Formation | Coastal barrier and shallow sub-tidal sediments: bioclastic and aeolian cross-bedded calcarenite, palaeosol horizons, often capped by calcrete. | Unnamed GIS Unit - see description | COASTAL QUATERNARY | PLEISTOCENE | Pleistocene | Pleistocene | 0m | On- site |
| TpQlb | Blanchetown Clay | Clay, greenish grey, sandy; limestone, thin; and quartz sand; clay, green- grey, mottled, sandy. | Unnamed GIS Unit - see description | MURRAY BASIN | PLIOCENE- PLEISTOCENE | Pleistocene | Pliocene, Late | 0m | On- site |
| water | | | | | | | | 81m | East |

Geology Data Source: Dept of Environment, Water and Natural Resources - South Australia Creative Commons 4.0 © Commonwealth of Australia https://creativecommons.org/licenses/by/4.0/

Linear Structures 1:100,000

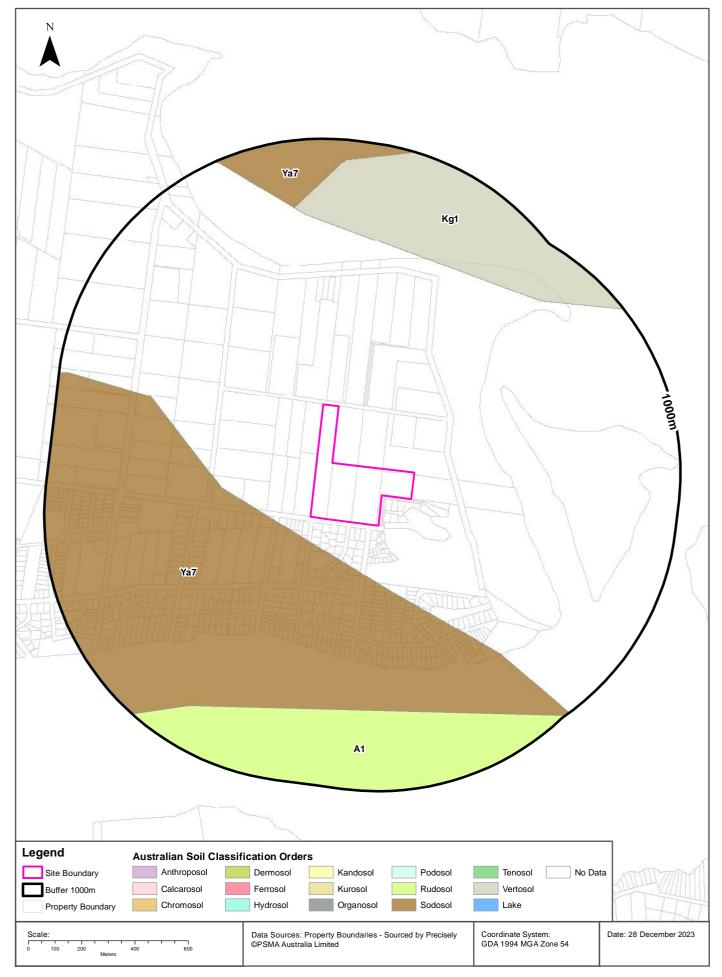
Linear geological structures within the dataset buffer:

| Map Code | Description | Distance | Direction |
|----------|----------------------|----------|-----------|
| N/A | No records in buffer | | |

Geology Data Source: Dept of Environment, Water and Natural Resources - South Australia Creative Commons 4.0 © Commonwealth of Australia https://creativecommons.org/licenses/by/4.0/

Atlas of Australian Soils





Soils

4-16 Banfield Road, Goolwa North, SA 5214

Atlas of Australian Soils

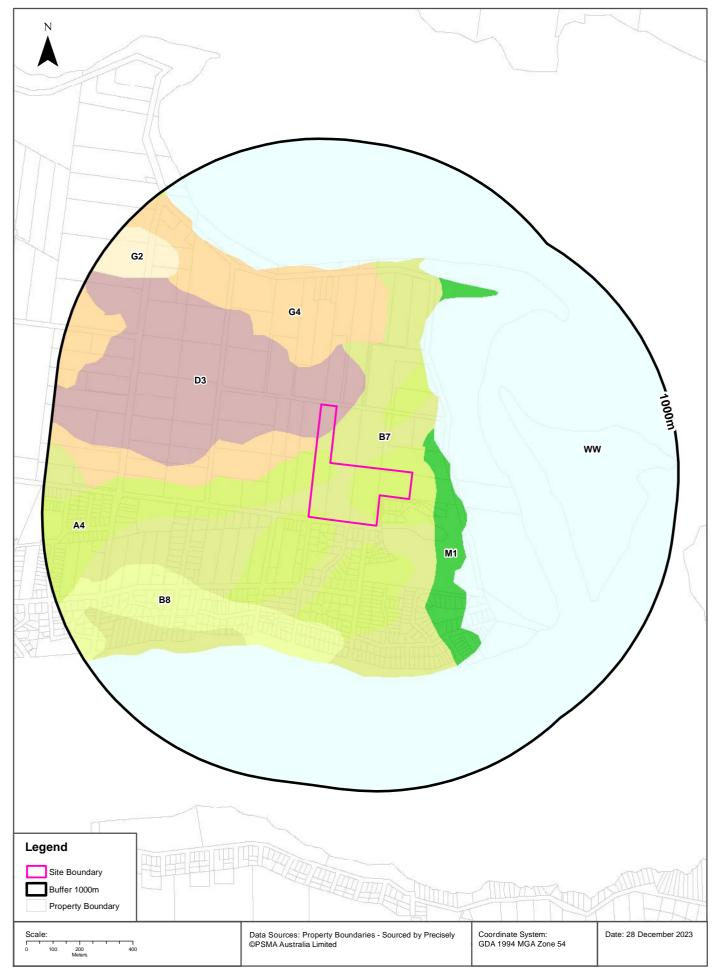
Soil mapping units and Australian Soil Classification orders within the dataset buffer:

| Map Unit Code | Soil Order | Map Unit Description | Distance | Direction |
|------------------|------------|--|----------|------------|
| Ya7 | Sodosol | Plains with tracts of dunes: plains of sandy alkaline yellow mottled soils (Dy5.43) and related soils (Dy5) and (Dy3.4) with small areas of (Dr2.23 and Dr2.33), (Gc1.12), (Uc6.13), and (Ug5.2) with various saline (unclassified) in the lower-lying situations; dunes of leached sands (Uc2.2) and (Uc6.13). Area has substrata of both limestone and clay. | 83m | South West |
| Kg1 | Vertosol | Lakeside plains: saline dark clays (Ug5.17) below which buried soil materials occur at shallow depths. Includes also small areas of soils common to adjacent soil areas (map units). | 634m | North |
| A1 | Rudosol | Coastal dune formations with small plains: dunes of deep calcareous sands (Uc1.11)drifting and non-drifting phases; smaller areas of shallow red-brown sandy soils (Uc6.13) on dune limestones; small areas of siliceous sands (Uc1.22) and plains of deep calcareous sands (Uc1.11) some of which have peaty surfaces in favoured low-lying situations. | 695m | South |

Atlas of Australian Soils Data Source: CSIRO

Creative Commons 4.0 © Commonwealth of Australia http://creativecommons.org/licenses/by/4.0/au/deed.en





Soils

4-16 Banfield Road, Goolwa North, SA 5214

Soil Types

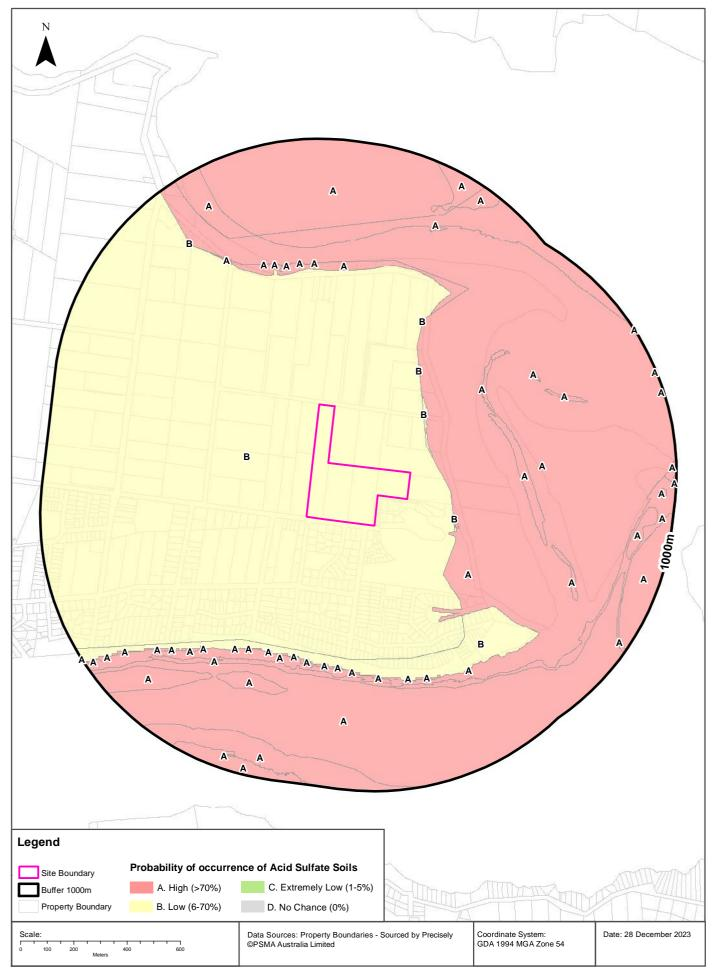
Soil types within the dataset buffer:

| Map category code | Soil type description | Distance | Direction |
|-------------------|--------------------------------------|----------|------------|
| A4 | Calcareous loam | 0m | On-site |
| В7 | Shallow sand over clay on calcrete | 0m | On-site |
| D3 | Loam over poorly structured red clay | 0m | On-site |
| G4 | Sand over poorly structured clay | 0m | On-site |
| M1 | Deep sandy loam | 61m | South East |
| WW | Water | 132m | East |
| B8 | Shallow sand on calcrete | 373m | South West |
| G2 | Bleached sand over sandy clay loam | 735m | North West |

Soil Types Data Source: Dept of Environment, Water and Natural Resources - South Australia Creative Commons 3.0 © Commonwealth of Australia http://creativecommons.org/licenses/by/3.0/au/deed.en

Atlas of Australian Acid Sulfate Soils





Acid Sulfate Soils

4-16 Banfield Road, Goolwa North, SA 5214

Atlas of Australian Acid Sulfate Soils

Atlas of Australian Acid Sulfate Soil categories within the dataset buffer:

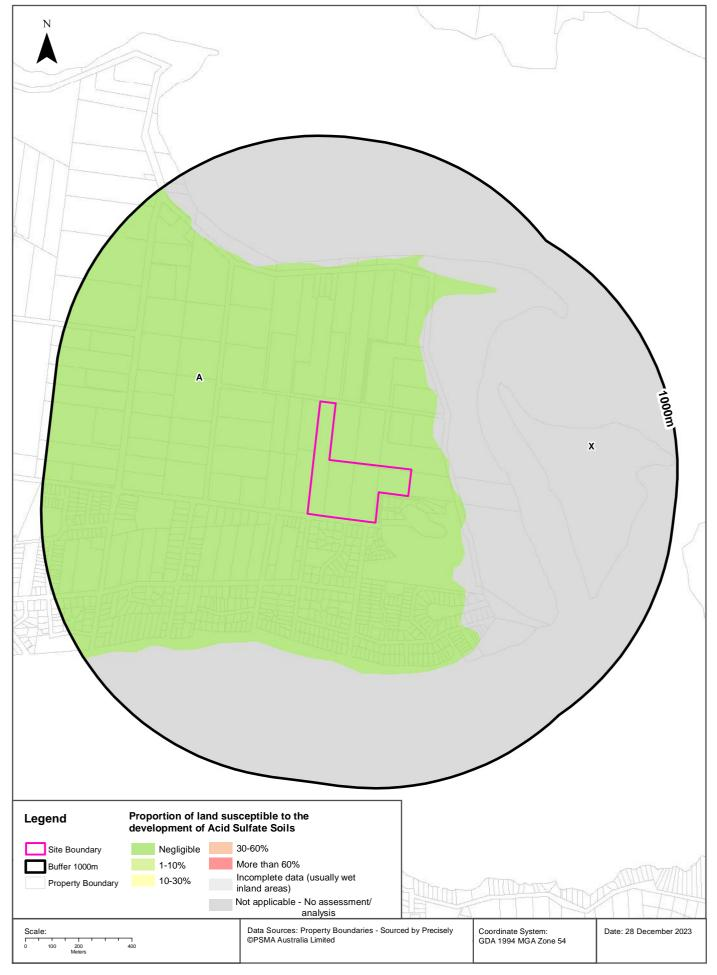
| Class | Description | Distance | Direction |
|-------|--|----------|-----------|
| В | Low Probability of occurrence. 6-70% chance of occurrence. | 0m | On-site |
| A | High Probability of occurrence. >70% chance of occurrence. | 98m | East |

Atlas of Australian Acid Sulfate Soils Data Source: CSIRO

Creative Commons 3.0 © Commonwealth of Australia http://creativecommons.org/licenses/by/3.0/au/deed.en

Acid Sulfate Soils Potential





Acid Sulfate Soils

4-16 Banfield Road, Goolwa North, SA 5214

Acid Sulfate Soil Potential

Acid sulfate soil potential within the dataset buffer:

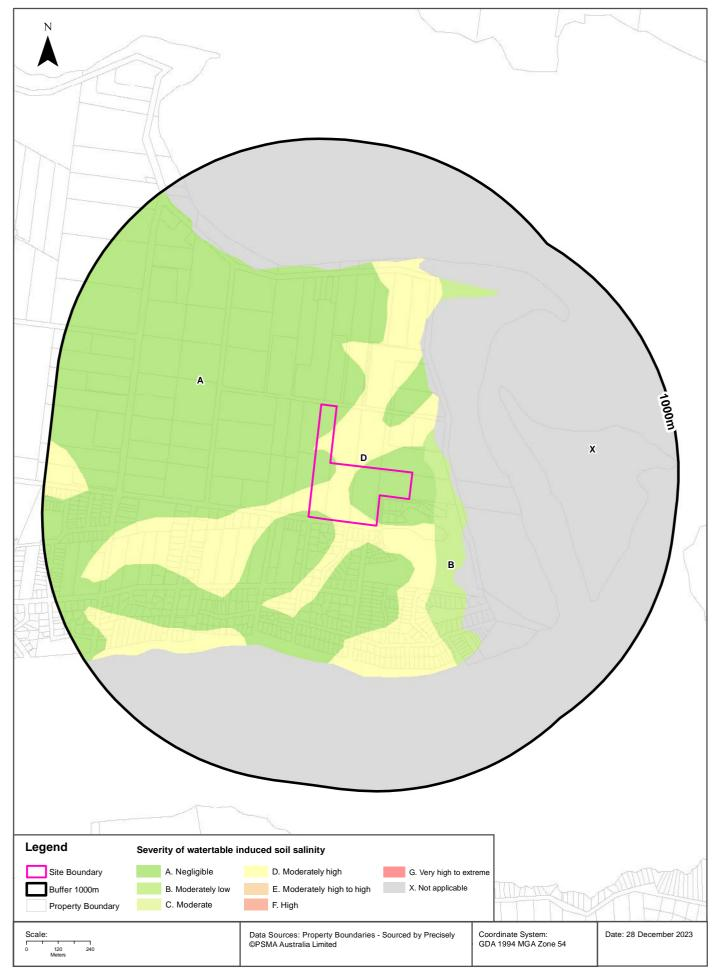
| Map category code | Proportion of land susceptible to the development of acid sulfate soils | Distance | Direction |
|-------------------|---|----------|-----------|
| A | Negligible | 0m | On-site |
| х | Not applicable - No assessment/analysis undertaken | 132m | East |

Acid Sulfate Soils Data Source: Dept of Environment, Water and Natural Resources - South Australia

Creative Commons 3.0 © Commonwealth of Australia http://creativecommons.org/licenses/by/3.0/au/deed.en

Soil Salinity - Watertable Induced 4-16 Banfield Road, Goolwa North, SA 5214





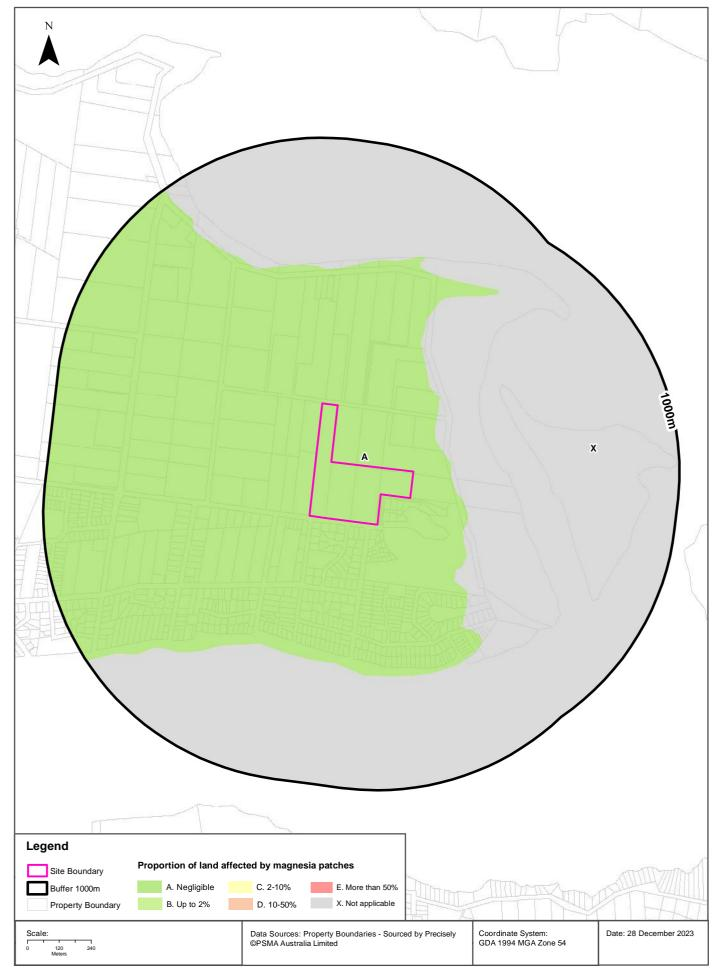
Soil Salinity - Non-watertable





Soil Salinity - Non-watertable (Magnesia Patches)





Soil Salinity

4-16 Banfield Road, Goolwa North, SA 5214

Soil Salinity - Watertable Induced

Watertable induced soil salinity within the dataset buffer:

| Map category code | Severity description | Distance | Direction |
|-------------------|--|----------|------------|
| A | Negligible | 0m | On-site |
| D | Moderately high salinity, or 10-30% of land affected by highly saline seepage | 0m | On-site |
| В | Moderately low salinity, or less than 2% of land affected by highly saline seepage | 61m | South East |
| х | Not applicable - No assessment/analysis undertaken | 132m | East |

Salinity Watertable Induced Data Source: Dept of Environment, Water and Natural Resources - South Australia Creative Commons 3.0 © Commonwealth of Australia http://creativecommons.org/licenses/by/3.0/au/deed.en

Soil Salinity - Non-Watertable

Non-watertable soil salinity within the dataset buffer:

| Map category code | Severity description | Surface ECe (dS/m) | Subsoil ECe (dS/m) | Distance | Direction |
|-------------------|--|--------------------|--------------------|----------|------------|
| В | Moderately low | 2-4 | 4-8 | 0m | On-site |
| С | Moderate | 4-8 | 8-16 | 0m | On-site |
| A | Low | <2 | <4 | 61m | South East |
| Х | Not applicable - No assessment/analysis undertaken | | | 132m | East |

Salinity Non-Watertable Data Source: Dept of Environment, Water and Natural Resources - South Australia Creative Commons 3.0 © Commonwealth of Australia http://creativecommons.org/licenses/by/3.0/au/deed.en

Soil Salinity - Non-Watertable (Magnesia Patches)

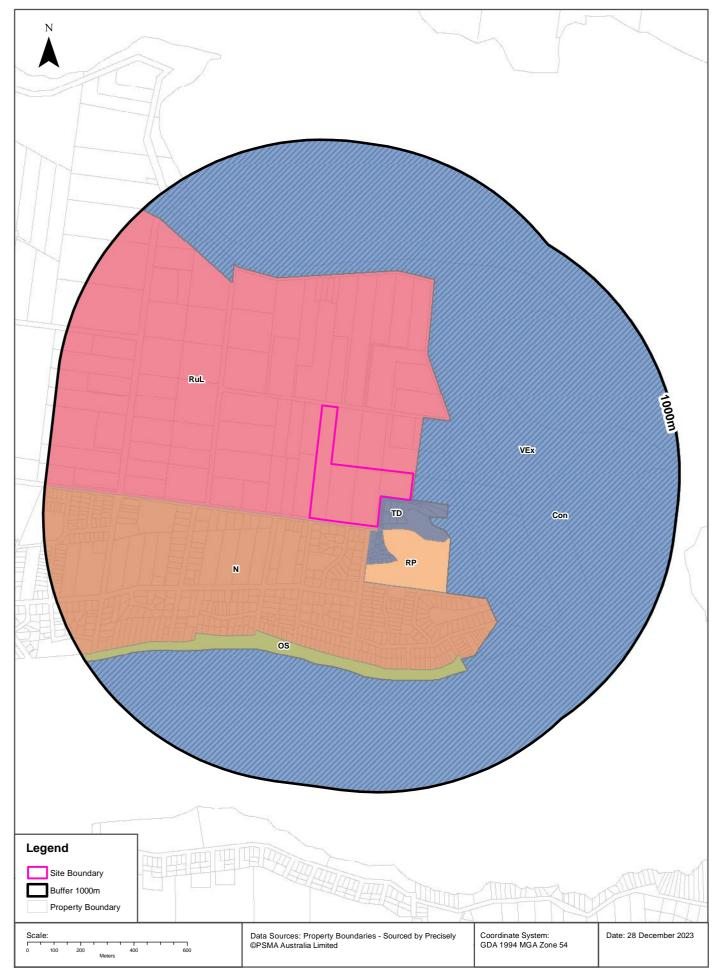
Magnesia patches within the dataset buffer:

| Map category code | Proportion of land affected by magnesia patches | Distance | Direction |
|-------------------|--|----------|-----------|
| A | Negligible | 0m | On-site |
| x | Not applicable - No assessment/analysis undertaken | 132m | East |

Salinity Non-Watertable (Magnesia Patches) Data Source: Dept of Environment, Water and Natural Resources - South Australia Creative Commons 3.0 © Commonwealth of Australia http://creativecommons.org/licenses/by/3.0/au/deed.en

Planning and Design Code Zones 4-16 Banfield Road, Goolwa North, SA 5214





Planning

4-16 Banfield Road, Goolwa North, SA 5214

Planning and Design Code - Zones

Planning and Design Code zones within the dataset buffer:

| Map Id | Zone Code | Zone Name | Legal Start Date | Status | Distance | Direction |
|--------|-----------|---------------------|------------------|--------|----------|------------|
| RuL | Z5405 | Rural Living | 19/03/2021 | 0 | 0m | On-site |
| TD | Z6004 | Tourism Development | 19/03/2021 | 0 | 0m | On-site |
| Con | Z0904 | Conservation | 19/03/2021 | 0 | 3m | East |
| N | Z4201 | Neighbourhood | 19/03/2021 | 0 | 11m | South West |
| RP | Z5403 | Residential Park | 19/03/2021 | 0 | 22m | South East |
| OS | Z4501 | Open Space | 19/03/2021 | 0 | 467m | South |

Planning and Design Code Zones Data Source: Attorney-General's Department - South Australia Creative Commons 3.0 © Commonwealth of Australia http://creativecommons.org/licenses/by/3.0/au/deed.en

Planning and Design Code - Subzones

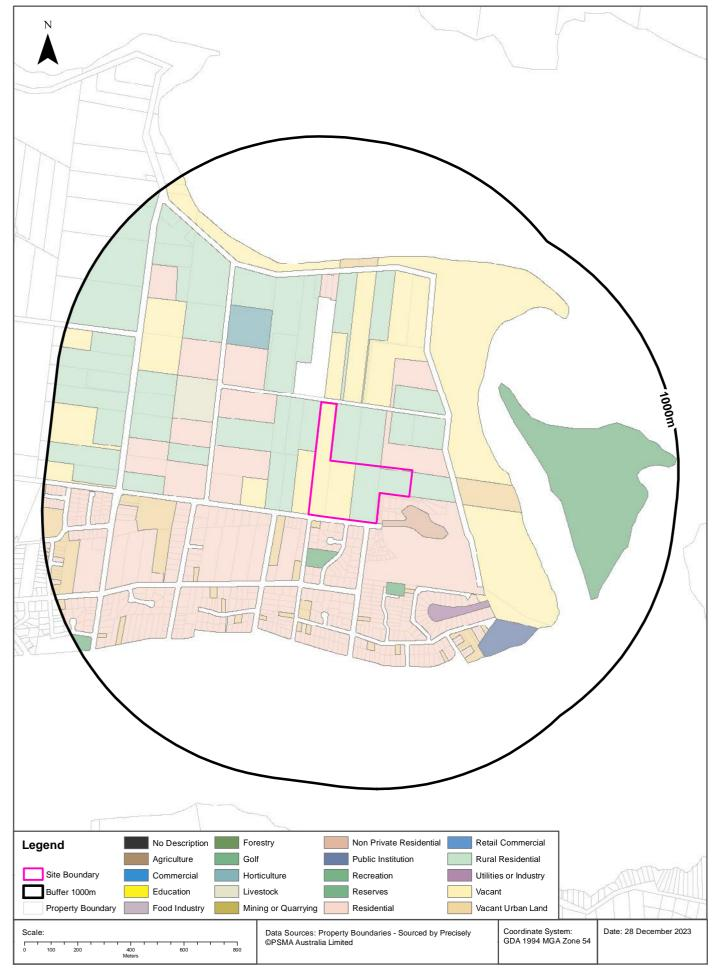
Planning and Design Code subzones within the dataset buffer:

| Map Id | Subzone Code | Subzone Name | Legal Start Date | Status | Distance | Direction |
|--------|--------------|--------------------|------------------|--------|----------|-----------|
| VEx | S6601 | Visitor Experience | 19/03/2021 | 0 | 3m | East |

Planning and Design Code Subzones Data Source: Attorney-General's Department - South Australia Creative Commons 3.0 © Commonwealth of Australia http://creativecommons.org/licenses/by/3.0/au/deed.en

Land Use Generalised





Planning

4-16 Banfield Road, Goolwa North, SA 5214

Land Use Generalised

Land use classes within the dataset buffer:

| Description | Distance | Direction |
|-------------------------|----------|------------|
| Vacant | 0m | On-site |
| Rural Residential | 0m | On-site |
| Residential | 0m | On-site |
| Non Private Residential | 20m | South East |
| Vacant Urban Land | 20m | South West |
| Recreation | 128m | South |
| Reserves | 224m | South |
| Horticulture | 282m | North West |
| Utilities or Industry | 367m | South East |
| Livestock | 399m | North West |
| Public Institution | 563m | South East |

Land Use Generalised Data Source: Dept of Planning, Transport and Infrastructure - South Australia Creative Commons 4.0 © Commonwealth of Australia http://creativecommons.org/licenses/by/4.0/au/deed.en

Heritage

4-16 Banfield Road, Goolwa North, SA 5214

Commonwealth Heritage List

What are the Commonwealth Heritage List Items located within the dataset buffer?

| Place Id | Name | Address | Place File No | Class | Status | Register Date | Distance | Direction |
|----------|----------------------|---------|---------------|-------|--------|------------------|----------|-----------|
| N/A | No records in buffer | | | | | | | |

Heritage Data Source: Australian Government Department of the Environment and Energy - Heritage Branch Creative Commons 3.0 © Commonwealth of Australia https://creativecommons.org/licenses/by/3.0/au/deed.en

National Heritage List

What are the National Heritage List Items located within the dataset buffer? Note. Please click on Place Id to activate a hyperlink to online website.

| Place Id | Name | Address | Place File No | Class | Status | Register Date | Distance | Direction |
|----------|----------------------|---------|---------------|-------|--------|------------------|----------|-----------|
| N/A | No records in buffer | | | | | | | |

Heritage Data Source: Australian Government Department of the Environment and Energy - Heritage Branch Creative Commons 3.0 © Commonwealth of Australia https://creativecommons.org/licenses/by/3.0/au/deed.en

State Heritage Areas

State Heritage Areas within the dataset buffer:

| Heritage Id | Name | Distance | Direction |
|-------------|----------------------|----------|-----------|
| N/A | No records in buffer | | |

Heritage Areas Data Source: Dept of Environment, Water and Natural Resources - South Australia Creative Commons 3.0 © Commonwealth of Australia http://creativecommons.org/licenses/by/3.0/au/deed.en

SA Heritage Places

SA Heritage Places within the dataset buffer:

| Heritage No | Location | Heritage Class | Australian Class | Details | Auth Date | Distance | Direction |
|----------------|-------------------------|-------------------|------------------|---------|-----------|----------|-----------|
| N/A | No records in buffer | | | | | | |

Heritage Places Data Source: Dept of Environment, Water and Natural Resources - South Australia Creative Commons 3.0 © Commonwealth of Australia http://creativecommons.org/licenses/by/3.0/au/deed.en

Aboriginal Land

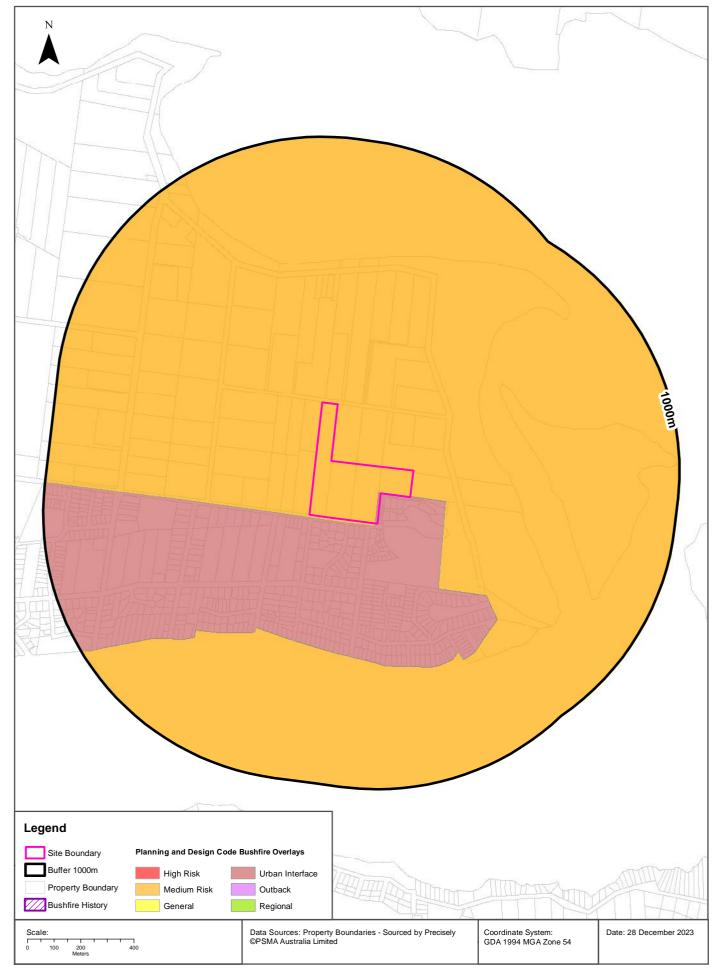
Aboriginal Land within the dataset buffer:

| Map Id | Grant Date | Address | Locality | Description | Title | Distance | Direction |
|--------|-------------------------|---------|----------|-------------|-------|----------|-----------|
| N/A | No records in buffer | | | | | | |

Aboriginal Land Data Source: Department of State Development, Resources and Energy - South Australia

Natural Hazards - Bushfire





Natural Hazards

4-16 Banfield Road, Goolwa North, SA 5214

Bushfire Overlays

Bushfire Overlays from the Planning and Design Code within the dataset buffer:

| Overlay Id | Name | Description | Legal Start Date | Legal End Date | Distance | Direction |
|---------------|--------------------------------------|---|---------------------|-------------------|----------|-----------|
| O2408 | Hazards (Bushfire - Medium Risk) | The Hazards (Bushfire - Medium Risk) Overlay seeks to ensure development responds to the medium level of bushfire risk by siting and designing buildings to mitigate threat and impact of bushfires on life and property and facilitating access for emergency | 19/03/2021 | | 0m | On-site |
| O2408 | Hazards (Bushfire - Urban Interface) | The Hazards (Bushfire - Urban Interface) Overlay seeks to ensure urban neighbourhoods adjoining bushfire risk areas allow access through to bushfire risk areas, are designed to protect life and property from the threat of bushfire and facilitate evacuati | 19/03/2021 | | 0m | On-site |

Bushfire Overlays Data Source: Attorney-General's Department - South Australia

Creative Commons 4.0 © Commonwealth of Australia http://creativecommons.org/licenses/by/4.0/au/deed.en

Bushfires and Prescribed Burns History

Bushfires and prescribed burns within the dataset buffer:

| Map Id | Incident No. | Incident Name | Incident Type | Date of Fire | Area of Fire (ha) | Distance | Direction |
|--------|-------------------------|---------------|---------------|--------------|----------------------|----------|-----------|
| N/A | No records in buffer | | | | | | |

Bushfires and Prescribed Burns History Data Source: Dept of Environment, Water and Natural Resources - South Australia Creative Commons 3.0 © Commonwealth of Australia http://creativecommons.org/licenses/by/3.0/au/deed.en

Natural Hazards - Flood





Natural Hazards

4-16 Banfield Road, Goolwa North, SA 5214

Flooding Overlays

Flooding Overlays from the Planning and Design Code within the dataset buffer:

| Overlay Id | Name | Description | Legal Start | Legal End | Distance | Direction |
|---------------|--|---|-------------|-----------|----------|-----------|
| O2416 | Hazards (Flooding - Evidence Required) | The Hazards (Flooding - Evidence Required) Overlay adopts a precautionary approach to mitigate potential impacts of potential flood risk through appropriate siting and design of development. | 10/11/2022 | | 0m | On-site |
| O5402 | River Murray Flood Plain Protection Area | The River Murray Flood Plain Protection Area Overlay seeks to conserve and enhance the riverine environment, provide for environmental water flows, protect life and property against flood risk and recognise the riverine environment as an important touris | 19/03/2021 | | 0m | On-site |

Flooding Overlays Data Source: Attorney-General's Department - South Australia

Creative Commons 4.0 © Commonwealth of Australia http://creativecommons.org/licenses/by/4.0/au/deed.en

Ecological Constraints - Native Vegetation 4-16 Banfield Road, Goolwa North, SA 5214





Ecological Constraints

4-16 Banfield Road, Goolwa North, SA 5214

Native Vegetation

| Record ID | Vegetation Group | Vegetation Group Percentage | Structural Formation Description | Species and Stratum Details | Description of the Environment | Ground Truth Methodology | Capture Scale | Distance | Direction |
|-----------|---------------------|-----------------------------------|--|---|---|-----------------------------|------------------|----------|---------------|
| 49335 | RM2902 | 60 | grassland | Phragmites australis +/-Typha domingensis +/-Schoenoplectus validus tall closed grassland | Swamps, lakes and plains; variety of soils, all including clay and/or loam | Not Visited | 20000 | 111m | North East |
| | RM3501 | 40 | rushland/sedgel and | Gahnia filum+/-Gahnia trifida+/-Juncus kraussii mid sedgeland | Data from 4 sites: swamp, plain, open and drainage depressions; soils medium clays, sandy clay loam and clay loam sandy | Not Visited | 20000 | 111m | North East |
| 137649 | RM2902 | 100 | grassland | Phragmites australis +/-Typha domingensis +/-Schoenoplectus validus tall closed grassland | Swamps, lakes and plains; variety of soils, all including clay and/or loam | Not Visited | 20000 | 408m | North East |
| 49717 | RM2902 | 100 | grassland | Phragmites australis +/-Typha domingensis +/-Schoenoplectus validus tall closed grassland | Swamps, lakes and plains; variety of soils, all including clay and/or loam | Not Visited | 20000 | 412m | East |
| 142450 | RM2902 | 100 | grassland | Phragmites australis +/-Typha domingensis +/-Schoenoplectus validus tall closed grassland | Swamps, lakes and plains; variety of soils, all including clay and/or loam | Not Visited | 20000 | 434m | East |
| 41981 | RM2902 | 60 | grassland | Phragmites australis +/-Typha domingensis +/-Schoenoplectus validus tall closed grassland | Swamps, lakes and plains; variety of soils, all including clay and/or loam | Not Visited | 20000 | 451m | East |
| | RM3501 | 40 | rushland/sedgel and | Gahnia filum+/-Gahnia trifida+/-Juncus kraussii mid sedgeland | Data from 4 sites: swamp, plain, open and drainage depressions; soils medium clays, sandy clay loam and clay loam sandy | Not Visited | 20000 | 451m | East |
| 25072 | RM2902 | 100 | grassland | Phragmites australis +/-Typha domingensis +/-Schoenoplectus validus tall closed grassland | Swamps, lakes and plains; variety of soils, all including clay and/or loam | Not Visited | 20000 | 481m | North East |
| 33786 | RM2902 | 100 | grassland | Phragmites australis +/-Typha domingensis +/-Schoenoplectus validus tall closed grassland | Swamps, lakes and plains; variety of soils, all including clay and/or loam | Not Visited | 20000 | 482m | North East |
| 106787 | RM3501 | 100 | rushland/sedgel and | Gahnia filum+/-Gahnia trifida+/-Juncus kraussii mid sedgeland | Data from 4 sites: swamp, plain, open and drainage depressions; soils medium clays, sandy clay loam and clay loam sandy | Not Visited | 20000 | 503m | North West |
| 32520 | RM3701 | 100 | rushland/sedgel and | Typha domingensis tall open sedgeland | Swamps; soils mostly silty clay loams, all soils recorded include clay and/or loam | Not Visited | 20000 | 518m | North |
| 26686 | RM2902 | 100 | grassland | Phragmites australis +/-Typha domingensis +/-Schoenoplectus validus tall closed grassland | Swamps, lakes and plains; variety of soils, all including clay and/or loam | Not Visited | 20000 | 519m | East |

| Record ID | Vegetation Group | Vegetation Group Percentage | Structural Formation Description | Species and Stratum Details | Description of the Environment | Ground Truth Methodology | Capture Scale | Distance | Direction |
|-----------|---------------------|-----------------------------------|--|---|--|-----------------------------|------------------|----------|---------------|
| 25146 | RM2902 | 100 | grassland | Phragmites australis +/-Typha domingensis +/-Schoenoplectus validus tall closed grassland | Swamps, lakes and plains; variety of soils, all including clay and/or loam | Not Visited | 20000 | 522m | East |
| 121903 | RM3701 | 100 | rushland/sedgel and | Typha domingensis tall open sedgeland | Swamps; soils mostly silty clay loams, all soils recorded include clay and/or loam | Not Visited | 20000 | 526m | North West |

Department for Environment and Water Data Source: Native Vegetation Floristic Areas - NVIS - State-wide Creative Commons 3.0 © Commonwealth of Australia http://creativecommons.org/licenses/by/3.0/au/deed.en

Ecological Constraints - Groundwater Dependent Ecosystems Atlas





Ecological Constraints

4-16 Banfield Road, Goolwa North, SA 5214

Groundwater Dependent Ecosystems Atlas

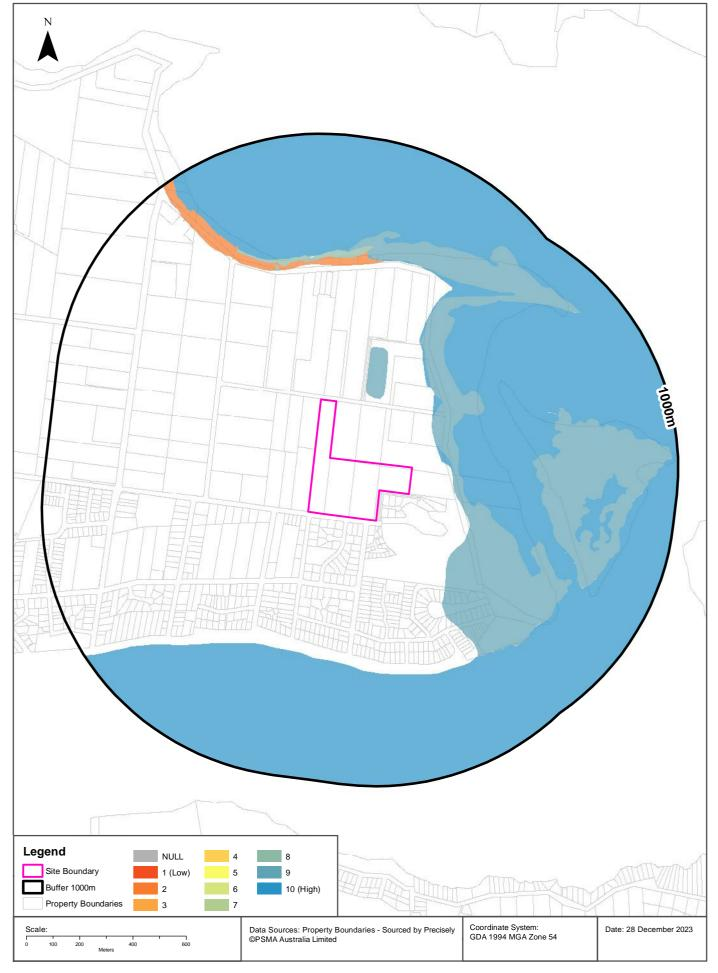
| Туре | Name | GDE Potential | Geomorphology | Ecosystem Type | Aquifer Geology | Distance | Direction |
|-------------|------|--|---|-------------------|--------------------------------------|----------|------------|
| Terrestrial | | High potential GDE - from national assessment | Coastal barrier, lagoons and limestone dunes. | Vegetation | | 111m | North East |
| Aquatic | | High potential GDE - from national assessment | Coastal barrier, lagoons and limestone dunes. | Wetland | | 115m | North |
| Aquatic | | Known GDE - from regional studies | Coastal barrier, lagoons and limestone dunes. | River | Fractured rock | 124m | East |
| Aquatic | | Known GDE - from regional studies | Coastal barrier, lagoons and limestone dunes. | River | Fractured & consolidated sedimentary | 408m | East |
| Aquatic | | High potential GDE - from national assessment | Coastal barrier, lagoons and limestone dunes. | River | | 763m | South |

Groundwater Dependent Ecosystems Atlas Data Source: The Bureau of Meteorology

Creative Commons 3.0 © Commonwealth of Australia http://creativecommons.org/licenses/by/3.0/au/deed.en

Ecological Constraints - Inflow Dependent Ecosystems Likelihood





Ecological Constraints

4-16 Banfield Road, Goolwa North, SA 5214

Inflow Dependent Ecosystems Likelihood

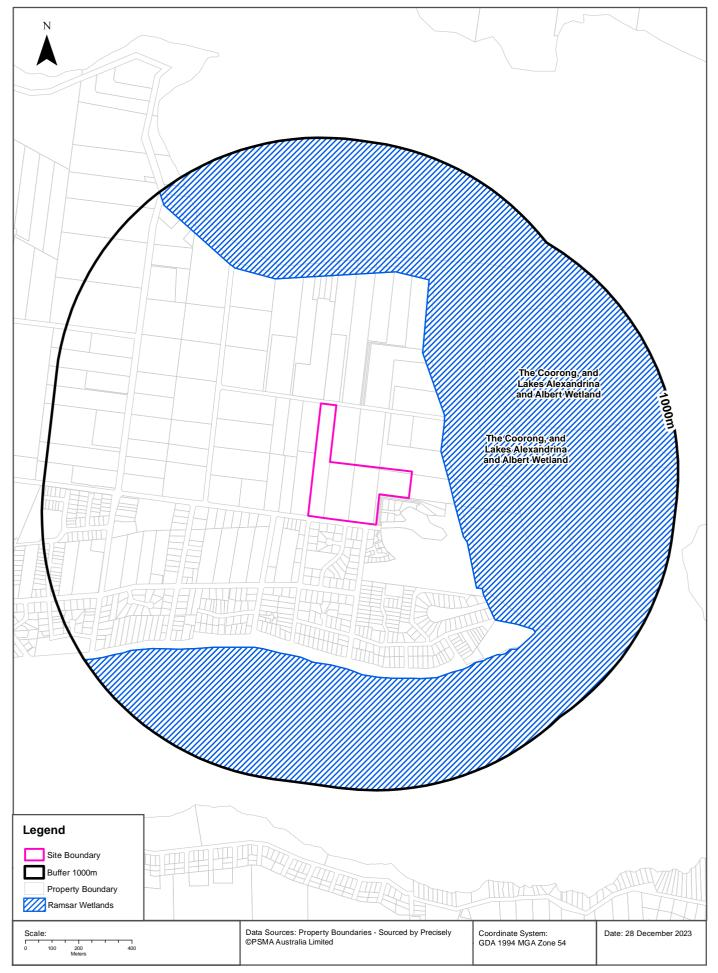
| Туре | Name | IDE Likelihood | Geomorphology | Ecosystem Type | Aquifer Geology | Distance | Direction |
|-------------|------|-------------------|---|-------------------|--|----------|------------|
| Terrestrial | | 10 | Coastal barrier, lagoons and limestone dunes. | Vegetation | | 111m | North East |
| Aquatic | | 9 | Coastal barrier, lagoons and limestone dunes. | Wetland | | 115m | North |
| Aquatic | | 9 | Coastal barrier, lagoons and limestone dunes. | River | Fractured rock | 124m | East |
| Aquatic | | 10 | Coastal barrier, lagoons and limestone dunes. | River | Fractured rock | 170m | North East |
| Aquatic | | 10 | Coastal barrier, lagoons and limestone dunes. | River | Fractured & consolidated sedimentary | 408m | East |
| Terrestrial | | 9 | Coastal barrier, lagoons and limestone dunes. | Vegetation | | 451m | East |
| Aquatic | | 8 | Coastal barrier, lagoons and limestone dunes. | River | Fractured rock | 503m | North |
| Terrestrial | | 2 | Coastal barrier, lagoons and limestone dunes. | Vegetation | | 503m | North West |
| Terrestrial | | 8 | Coastal barrier, lagoons and limestone dunes. | Vegetation | | 518m | North |
| Aquatic | | 10 | Coastal barrier, lagoons and limestone dunes. | Wetland | | 527m | South |
| Aquatic | | 2 | Coastal barrier, lagoons and limestone dunes. | River | Fractured rock | 620m | North West |
| Aquatic | | 10 | Coastal barrier, lagoons and limestone dunes. | River | | 763m | South |
| Aquatic | | 2 | Coastal barrier, lagoons and limestone dunes. | River | Fractured & consolidated sedimentary | 805m | North West |

Inflow Dependent Ecosystems Likelihood Data Source: The Bureau of Meteorology

Creative Commons 3.0 © Commonwealth of Australia http://creativecommons.org/licenses/by/3.0/au/deed.en

Ecological Constraints - Ramsar Wetlands





Ecological Constraints

4-16 Banfield Road, Goolwa North, SA 5214

Ramsar Wetlands

What Ramsar wetland areas exist within the dataset buffer?

| Wetland | Distance | Direction |
|---|----------|-----------|
| The Coorong, and Lakes Alexandrina and Albert Wetland | 125m | East |

Ramsar Wetlands Data Source: Dept of Environment, Water and Natural Resources - South Australia Creative Commons 3.0 © Commonwealth of Australia http://creativecommons.org/licenses/by/3.0/au/deed.en

Location Confidences

Where Lotsearch has had to georeference features from supplied addresses, a location confidence has been assigned to the data record. This indicates a confidence to the positional accuracy of the feature. Where applicable, a code is given under the field heading "LC" or "LocConf". These codes lookup to the following location confidences:

| LC Code | Location Confidence |
|---------------------|--|
| Premise Match | Georeferenced to the site location / premise or part of site |
| Area Match | Georeferenced to an approximate or general area |
| Road Match | Georeferenced to a road or rail corridor |
| Road Intersection | Georeferenced to a road intersection |
| Buffered Point | A point feature buffered to x metres |
| Adjacent Match | Land adjacent to a georeferenced feature |
| Network of Features | Georeferenced to a network of features |
| Suburb Match | Georeferenced to a suburb boundary |
| As Supplied | Spatial data supplied by provider |

USE OF REPORT - APPLICABLE TERMS

The following terms apply to any person (End User) who is given the Report by the person who purchased the Report from Lotsearch Pty Ltd (ABN: 89 600 168 018) (Lotsearch) or who otherwise has access to the Report (Terms). The contract terms that apply between Lotsearch and the purchaser of the Report are specified in the order form pursuant to which the Report was ordered and the terms set out below are of no effect as between Lotsearch and the purchaser of the Runch are specified.

- 1. End User acknowledges and agrees that:
 - (a) the Report is compiled from or using content (**Third Party Content**) which is comprised of:
 - (i) content provided to Lotsearch by third party content suppliers with whom Lotsearch has contractual arrangements or content which is freely available or methodologies licensed to Lotsearch by third parties with whom Lotsearch has contractual arrangements (**Third Party Content Suppliers**); and
 - (ii) content which is derived from content described in paragraph (i);
 - (b) Neither Lotsearch nor Third Party Content Suppliers takes any responsibility for or give any warranty in relation to the accuracy or completeness of any Third Party Content included in the Report including any contaminated land assessment or other assessment included as part of a Report;
 - (c) the Third Party Content Suppliers do not constitute an exhaustive set of all repositories or sources of information available in relation to the property which is the subject of the Report (**Property**) and accordingly neither Lotsearch nor Third Party Content Suppliers gives any warranty in relation to the accuracy or completeness of the Third Party Content incorporated into the report including any contaminated land assessment or other assessment included as part of a Report;
 - (d) Reports are generated at a point in time (as specified by the date/time stamp appearing on the Report) and accordingly the Report is based on the information available at that point in time and Lotsearch is not obliged to undertake any additional reporting to take into consideration any information that may become available between the point in time specified by the date/time stamp and the date on which the Report was provided by Lotsearch to the purchaser of the Report;
 - (e) Reports must be used or reproduced in their entirety and End User must not reproduce or make available to other persons only parts of the Report;
 - (f) Lotsearch has not undertaken any physical inspection of the property;
 - (g) neither Lotsearch nor Third Party Content Suppliers warrants that all land uses or features whether past or current are identified in the Report;
 - (h) the Report does not include any information relating to the actual state or condition of the Property;
 - (i) the Report should not be used or taken to indicate or exclude actual fitness or unfitness of Land or Property for any particular purpose
 - (j) the Report should not be relied upon for determining saleability or value or making any other decisions in relation to the Property and in particular should not be taken to be a rating or assessment of the desirability or market value of the property or its features; and
 - (k) the End User should undertake its own inspections of the Land or Property to satisfy itself that there are no defects or failures
- 2. The End User may not make the Report or any copies or extracts of the report or any part of it available to any other person. If End User wishes to provide the Report to any other person or make extracts or copies of the Report, it must contact the purchaser of the Report before doing so to ensure the proposed use is consistent with the contract terms between Lotsearch and the purchaser.
- 3. Neither Lotsearch (nor any of its officers, employees or agents) nor any of its Third Party Content Suppliers will have any liability to End User or any person to whom End User provides the Report and End User must not represent that Lotsearch or any of its Third Party Content Suppliers accepts liability to any such person or make any other representation to any such person on behalf of Lotsearch or any Third Party Content Supplier.
- 4. The End User hereby to the maximum extent permitted by law:
 - (a) acknowledges that the Lotsearch (nor any of its officers, employees or agents), nor any of its Third Party Content Supplier have any liability to it under or in connection with the

Report or these Terms;

- (b) waives any right it may have to claim against Third Party Content Supplier in connection with the Report, or the negotiation of, entry into, performance of, or termination of these Terms; and
- (c) releases each Third Party Content Supplier from any claim it may have otherwise had in connection with the Report, or the negotiation of, entry into, performance of, or termination of these Terms.
- 5. The End User acknowledges that any Third Party Supplier shall be entitled to plead the benefits conferred on it under clause 4, despite not being a party to these terms.
- 6. End User must not remove any copyright notices, trade marks, digital rights management information, other embedded information, disclaimers or limitations from the Report or authorise any person to do so.
- 7. End User acknowledges and agrees that Lotsearch and Third Party Content Suppliers retain ownership of all copyright, patent, design right (registered or unregistered), trade marks (registered or unregistered), database right or other data right, moral right or know how or any other intellectual property right in any Report or any other item, information or data included in or provided as part of a Report.
- 8. To the extent permitted by law and subject to paragraph 9, all implied terms, representations and warranties whether statutory or otherwise relating to the subject matter of these Terms other than as expressly set out in these Terms are excluded.
- 9. Subject to paragraph 6, Lotsearch excludes liability to End User for loss or damage of any kind, however caused, due to Lotsearch's negligence, breach of contract, breach of any law, in equity, under indemnities or otherwise, arising out of all acts, omissions and events whenever occurring.
- 10. Lotsearch acknowledges that if, under applicable State, Territory or Commonwealth law, End User is a consumer certain rights may be conferred on End User which cannot be excluded, restricted or modified. If so, and if that law applies to Lotsearch, then, Lotsearch's liability is limited to the greater of an amount equal to the cost of resupplying the Report and the maximum extent permitted under applicable laws.
- 11. Subject to paragraph 9, neither Lotsearch nor the End User is liable to the other for:
 - (a) any indirect, incidental, consequential, special or exemplary damages arising out of or in relation to the Report or these Terms; or
 - (b) any loss of profit, loss of revenue, loss of interest, loss of data, loss of goodwill or loss of business opportunities, business interruption arising directly or indirectly out of or in relation to the Report or these Terms,

irrespective of how that liability arises including in contract or tort, liability under indemnity or for any other common law, equitable or statutory cause of action or otherwise.

12. These Terms are subject to New South Wales law.



APPENDIX B

Historical Title search and summary



Level 14, 135 King Street, Sydney Sydney 2000 GPO Box 4103 Sydney NSW 2001 DX 967 Sydney

Summary of Owners Report

Re: - LS051336 EP - 4-16 Banfield Road, Goolwa North, SA 5214

Description: - Allotment 54 D.P. 6095, Allotments 107 & 106 D.P. 13542

As regards the whole of the subject lands

| Date of Acquisition and term held | Registered Proprietor(s) & Occupations where available | Reference to Title at Acquisition and sale |
|--|--|---|
| 13.05.1878 & 31.10.1878 (1878 to 1878) | Thomas Allen (Farmer) Samuel Allen (Farmer) Guy Allen (Farmer) | Volume 279 Folio 25 & Volume 292 Folio 97 |
| 20.12.1878 (1878 to 1888) | Stephen Cole (Stockowner) | Volume 279 Folio 25 & Volume 292 Folio 97 |
| 25.06.1888 (1888 to 1899) | Anne Frances Lilburn Cole (Married Woman) (& her deceased estate) | Volume 279 Folio 25 & Volume 292 Folio 97 |
| 18.04.1899 (1899 to 1912) | Charles Albert Pitt (Farmer) | Volume 279 Folio 25 & Volume 292 Folio 97 Now Volume 774 Folio 4 |
| 13.03.1912 (1912 to 1919) | Eliezer Hainsworth Dodd (Trader) | Volume 774 Folio 4 |
| 05.05.1919 (1919 to 1924) | Hugo Charles Cave (Grazier) | Volume 774 Folio 4 |
| 06.04.1924 (1924 to 1927) | Carl Friedrich Fiedler (Farmer) | Volume 774 Folio 4 |
| 12.07.1927 (1927 to 1929) | William Pexton Pexton (Grazier) | Volume 774 Folio 4 |
| 15.02.1929 (1929 to 1931) | Henry Clements (Farmer) | Volume 774 Folio 4 Now Volume 1571 Folio 75 |
| 12.06.1931 (1931 to 1950) | Hugo Charles Cave (Grazier) | Volume 1571 Folio 75 |
| 22.03.1950 (1950 to 1950) | Pastures Limited | Volume 1571 Folio 75 |



Level 14, 135 King Street, Sydney Sydney 2000 GPO Box 4103 Sydney NSW 2001 DX 967 Sydney

Continued as regards Allotment 54 D.P. 6095 - 4 Banfield Street

| Date of Acquisition and term held | Registered Proprietor(s) & Occupations where available | Reference to Title at Acquisition and sale |
|--------------------------------------|--|---|
| 04.07.1950 (1950 to 1959) | Percy Edward Clarence Daniel (Farmer & Grazier) | Volume 1571 Folio 75 Then Volume 2181 Folio 25 Now Volume 2627 Folio 157 |
| 18.06.1959 (1959 to 2000) | George Morcombe Raven (Salesman) | Volume 2627 Folio 157 Then Volume 2681 Folio 81 Volume 4220 Folio 84 Now Volume 5468 Folio 408 |
| 28.08.2000 (2000 to 2022) | Silvestro Capurso Meredith Ann Capurso | Volume 5468 Folio 408 Now Volume 6095 Folio 954 |
| 10.02.2022 (2022 to 2022) | Meredith Ann Capurso | Volume 6095 Folio 954 |
| 30.03.2022 (2022 to date) | # Goolwa Tourist Resort Pty Ltd | Volume 6095 Folio 954 |

Denotes current registered proprietor

Leases: -

• Various leases were found from 1st January 1889 that have since expired or have been surrendered – not investigated.

Easements: -

- 20.10.1983 Subject to easement(s) over the land marked B (T 5123553).
- Subject to easement(s) over the land marked T for the Transmission of Electricity by underground cable (RTC 11764021).

Continued as regards Allotment 107 D.P. 13542 - 6 to 8 Banfield Street

| Date of Acquisition and term held | Registered Proprietor(s) & Occupations where available | Reference to Title at Acquisition and sale |
|--------------------------------------|--|--|
| 04.07.1950 (1950 to 1958) | Percy Edward Clarence Daniel (Farmer & Grazier) | Volume 1571 Folio 75 Then Volume 2181 Folio 25 Now Volume 2627 Folio 157 |
| 14.03.1958 (1958 to 1967) | Horace Clement McCauley (Grazier) (& his deceased estate) Ivy Melva McCauley (Married Woman) | Volume 2627 Folio 157 Now Volume 2671 Folio 8 |
| 30.06.1967 (1967 to 1973) | John William Wheeler (Farmer) Gwenda Wheeler (Married Woman) | Volume 2671 Folio 8 Then Volume 3535 Folio 78 Now Volume 3608 Folio 134 |



Level 14, 135 King Street, Sydney Sydney 2000 GPO Box 4103 Sydney NSW 2001 DX 967 Sydney

Continued as regards Allotment 107 D.P. 13542 - 6 to 8 Banfield Street

| Date of Acquisition and term held | Registered Proprietor(s) & Occupations where available | Reference to Title at Acquisition and sale |
|--------------------------------------|--|---|
| 03.07.1973 (1973 to 1980) | Richard Sydney Henley (Accountant) (& his deceased estate) Patricia John Henley (Married Woman, now Widow) | Volume 3608 Folio 134 Now Volume 4021 Folio 451 |
| 01.05.1980 (1980 to 1984) | P.J, Henely Nominees Pty Ltd (Pursuant to the Trustee Act 1936 to 1974) Patricia John Henley (Widow) | Volume 4021 Folio 451 Then Volume 4212 Folio 397 Now Volume 4220 Folio 86 |
| 08.12.1984 (1984 to 1992) | Donald George Byrnes (Pastoral Inspector) Beverley Grace Byrnes (Teacher) | Volume 4220 Folio 86 Then Volume 4238 Folio 809 Now Volume 5062 Folio 315 |
| 13.02.1992 (1992 to 2015) | Robert James Parramore Pamela Glenda Parramore | Volume 5062 Folio 315 |
| 24.08.2015 (2015 to 2015) | Pamela Glenda Parramore | Volume 5062 Folio 315 |
| 24.08.2015 (2015 to 2022) | Theodoros Theodorou Kalogeropoulos Christina Jennifer Kalogeropoulos | Volume 5062 Folio 315 |
| 05.05.2022 (2022 to date) | # Goolwa Tourist Resort Pty Ltd | Volume 5062 Folio 315 |

<u># Denotes current registered proprietor</u>

Leases: -

• Various leases were found from 1st January 1889 that have since expired or have been surrendered – not investigated.

Easements: -

• 20.10.1983 Subject to easement(s) over the land marked B (T 51235534).

Continued as regards Allotment 106 D.P. 13542 - 12 Banfield Street

| Date of Acquisition and term held | Registered Proprietor(s) & Occupations where available | Reference to Title at Acquisition and sale |
|--------------------------------------|--|--|
| 04.07.1950 (1950 to 1958) | Percy Edward Clarence Daniel (Farmer & Grazier) | Volume 1571 Folio 75 Then Volume 2181 Folio 25 Now Volume 2627 Folio 157 |
| 14.03.1958 (1958 to 1967) | Horace Clement McCauley (Grazier) (& his deceased estate) Ivy Melva McCauley (Married Woman) | Volume 2627 Folio 157 Now Volume 2671 Folio 8 |
| 30.06.1967 (1967 to 1973) | John William Wheeler (Farmer) Gwenda Wheeler (Married Woman) | Volume 2671 Folio 8 Then Volume 3535 Folio 78 Now Volume 3608 Folio 134 |



Level 14, 135 King Street, Sydney Sydney 2000 GPO Box 4103 Sydney NSW 2001 DX 967 Sydney

Continued as regards Allotment 106 D.P. 13542 - 6 to 8 Banfield Street

| Date of Acquisition and term held | Registered Proprietor(s) & Occupations where available | Reference to Title at Acquisition and sale |
|--------------------------------------|--|---|
| 03.07.1973 (1973 to 1980) | Richard Sydney Henley (Accountant) (& his deceased estate) Patricia John Henley (Married Woman, now Widow) | Volume 3608 Folio 134 Now Volume 4021 Folio 451 |
| 01.05.1980 (1980 to 1984) | P.J, Henely Nominees Pty Ltd (Pursuant to the Trustee Act 1936 to 1974) Patricia John Henley (Widow) | Volume 4021 Folio 451 Then Volume 4212 Folio 397 Now Volume 4220 Folio 86 |
| 08.12.1984 (1984 to 1985) | Donald George Byrnes (Pastoral Inspector) Beverley Grace Byrnes (Teacher) | Volume 4220 Folio 86 Now Volume 4238 Folio 808 |
| 02.12.1985 (1985 to 2007) | John Young Dowie (Market Manager) Denisse Marta Dowie (Teacher) | Volume 4238 Folio 808 Now Volume 5692 Folio 583 |
| 19.10.2007 (2007 to 2022) | Denisse Marta Dowie | Volume 5692 Folio 583 |
| 21.03.2022 (2022 to date) | # Goolwa Tourist Resort Pty Ltd | Volume 5692 Folio 583 |

<u># Denotes current registered proprietor</u>

Easements: - NIL

Leases: -

• Various leases were found from 1st January 1889 that have since expired or have been surrendered – not investigated.

Continued as regards Allotment 103 D.P. 13542 - 16 Banfield Street

| Date of Acquisition and term held | Registered Proprietor(s) & Occupations where available | Reference to Title at Acquisition and sale |
|--------------------------------------|--|--|
| 04.07.1950 (1950 to 1958) | Percy Edward Clarence Daniel (Farmer & Grazier) | Volume 1571 Folio 75 Then Volume 2181 Folio 25 Now Volume 2627 Folio 157 |
| 14.03.1958 (1958 to 1967) | Horace Clement McCauley (Grazier) (& his deceased estate) Ivy Melva McCauley (Married Woman) | Volume 2627 Folio 157 Now Volume 2671 Folio 8 |
| 30.06.1967 (1967 to 1973) | John William Wheeler (Farmer) Gwenda Wheeler (Married Woman) | Volume 2671 Folio 8 Then Volume 3535 Folio 78 Now Volume 3608 Folio 134 |
| 03.07.1973 (1973 to 1980) | Richard Sydney Henley (Accountant) (& his deceased estate) Patricia John Henley (Married Woman, now Widow) | Volume 3608 Folio 134 Now Volume 4021 Folio 451 |



Level 14, 135 King Street, Sydney Sydney 2000 GPO Box 4103 Sydney NSW 2001 DX 967 Sydney

Continued as regards Allotment 103 D.P. 13542 - 16 Banfield Street

| Date of Acquisition and term held | Registered Proprietor(s) & Occupations where available | Reference to Title at Acquisition and sale |
|--------------------------------------|---|--|
| 04.07.1950 (1950 to 1958) | Percy Edward Clarence Daniel (Farmer & Grazier) | Volume 1571 Folio 75 Then Volume 2181 Folio 25 Now Volume 2627 Folio 157 |
| | Continued as regards the southern half | |
| 01.05.1980 (1980 to 1983) | P.J, Henely Nominees Pty Ltd (Pursuant to the Trustee Act 1936 to 1974) Patricia John Henley (Widow) | Volume 4021 Folio 451 Then Volume 4212 Folios 396 & 397 Now Volume 4220 Folio 86 |
| 08.12.1983 (1983 to 1984) | Donald George Byrnes (Pastoral Inspector) Beverley Grace Byrnes (Teacher) | Volume 4220 Folio 86 |
| | | |
| 01.05.1980 (1980 to 1983) | Continued as regards the northern half P.J, Henely Nominees Pty Ltd (Pursuant to the Trustee Act 1936 to 1974) Patricia John Henley (Widow) | Volume 4021 Folio 451 Then Volume 4212 Folios 396 & 397 Now Volume 4220 Folio 85 |
| 08.12.1983 (1983 to 1984) | Esmond Gerald Kruse (Contractor) William John Edwards (Public Servant) | Volume 4220 Folio 85 |
| | Continued as records the whole of Lat 102 D.D. 12542 | |
| 20.11.1984 (1984 to 1985) | Continued as regards the whole of Lot 103 D.P. 13542Donald George Byrnes (Pastoral Inspector)Beverley Grace Byrnes (Teacher)Esmond Gerald Kruse (Contractor)William John Edwards (Public Servant) | Volume 4220 Folios 85 & 86 Now Volume 4238 Folio 805 |
| 31.01.1985 (1985 to 1986) | Frank Boudewyn Edward Vanderharst (Business Proprietor) Maatje Maria Catharina Vanderharst (Business Proprietor) | Volume 4238 Folio 805 |
| 06.03.1986 (1986 to 2012) | Benito Iasiello (Milk Pasturizer) Angelina Iasiello (Nurse's Aid) Pellegrino Iasiello (Laborer) Elisa Iasiello (Married Woman) | Volume 4238 Folio 805 Now Volume 5693 Folio 461 |
| 10.12.2012 92012 to 2018) | Pellegrino Iasiello (Laborer) (& his deceased estate) Elisa Iasiello (Married Woman) | Volume 5693 Folio 461 |
| 17.12.2018 (2018 to 2022) | Elisa Iasiello (Married Woman) Teresa Maria Camerelli Alberico Iasiello Liliana Anna Pancione | Volume 5693 Folio 461 |
| 07.03.2022 (2022 to date) | # Goolwa Tourist Resort Pty Ltd | Volume 5693 Folio 461 |

Denotes current registered proprietor

Easements: - NIL

Continued over.



Continued as regards Allotment 103 D.P. 13542 - 16 Banfield Street

Level 14, 135 King Street, Sydney Sydney 2000 GPO Box 4103 Sydney NSW 2001 DX 967 Sydney

Leases: -

• Various leases were found from 1st January 1889 that have since expired or have been surrendered – not investigated.

Yours Sincerely Mark Groll 7 January 2024



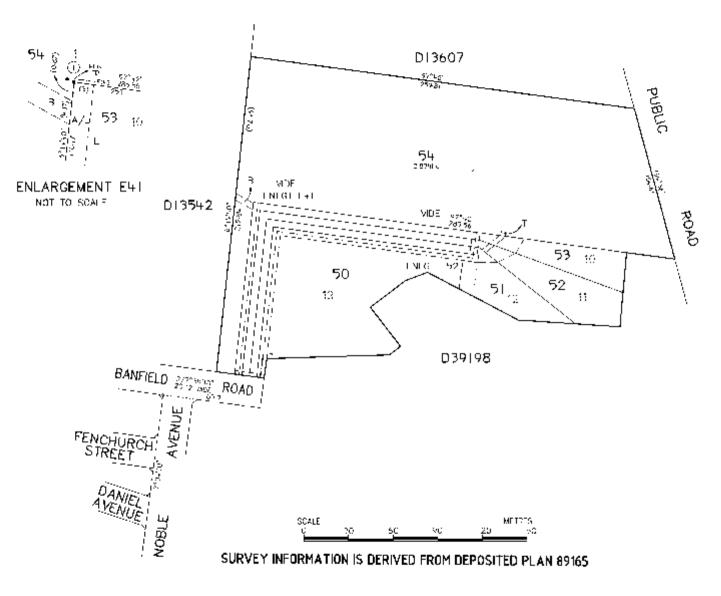
The Government of South Australia accepts no liability for the use of this data, or any reliance placed on it.



Disclaimer: The information provided above, is not represented to be accurate, current or complete at the time of printing this report. The Government of South Australia accepts no liability for the use of this data, or any reliance placed on it.



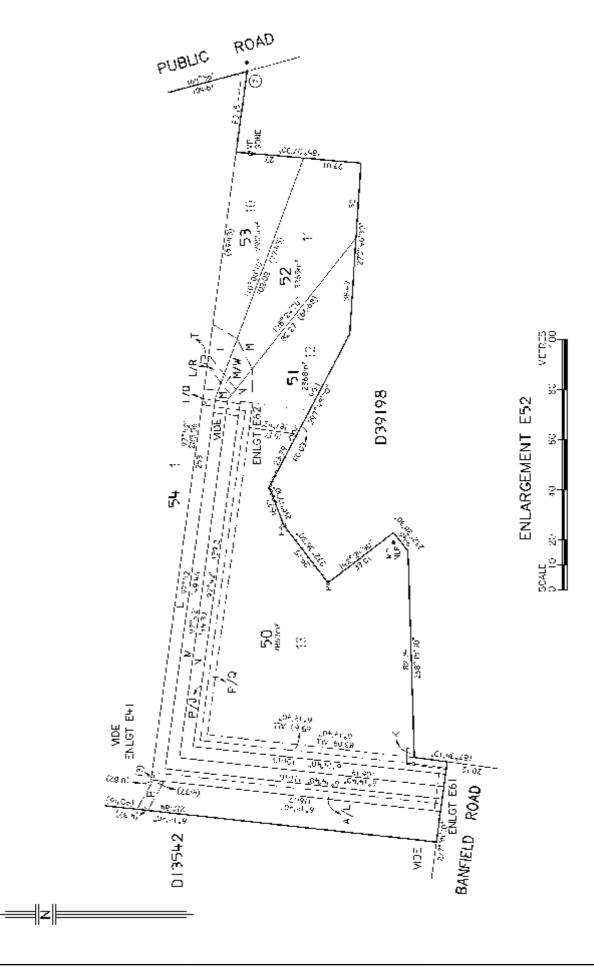
Ν



Product Date/Time Customer Reference Order ID

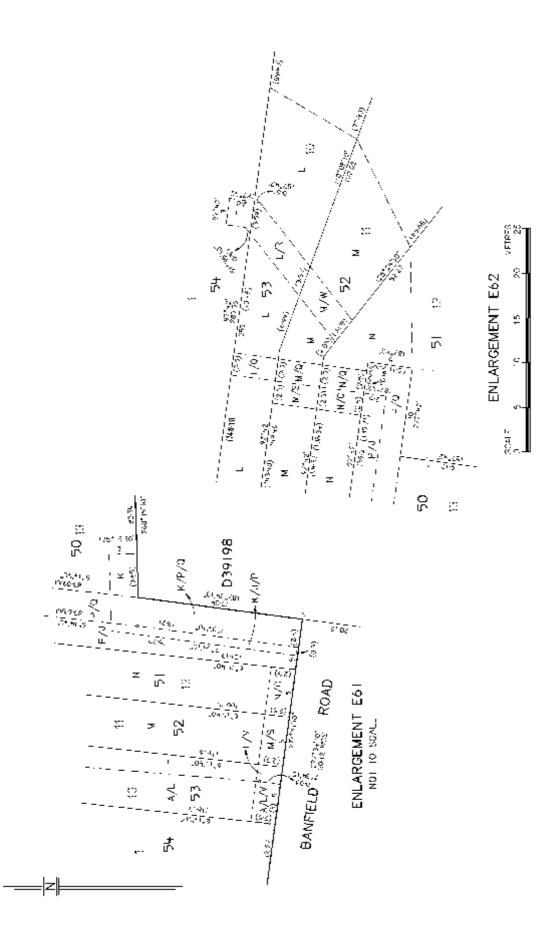


Product Date/Time Customer Reference Order ID Register Search (CT 6095/954) 05/01/2024 03:13PM LS051336_EP 20240105004733



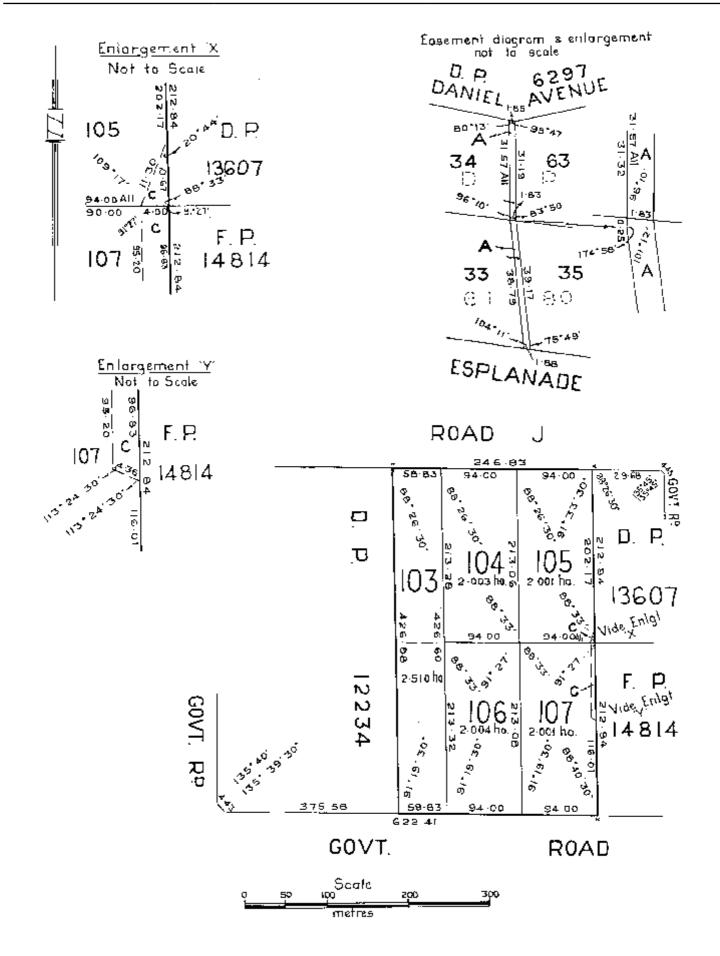


Register Search (CT 6095/954) 05/01/2024 03:13PM LS051336_EP 20240105004733





Register Search (CT 5062/315) 05/01/2024 03:14PM LS051336_EP 20240105004753

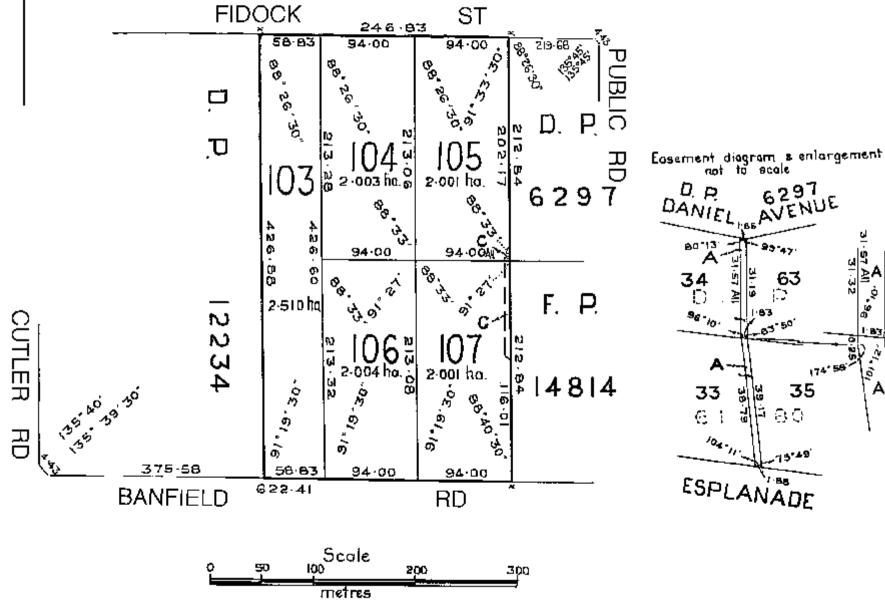


Land Services SA



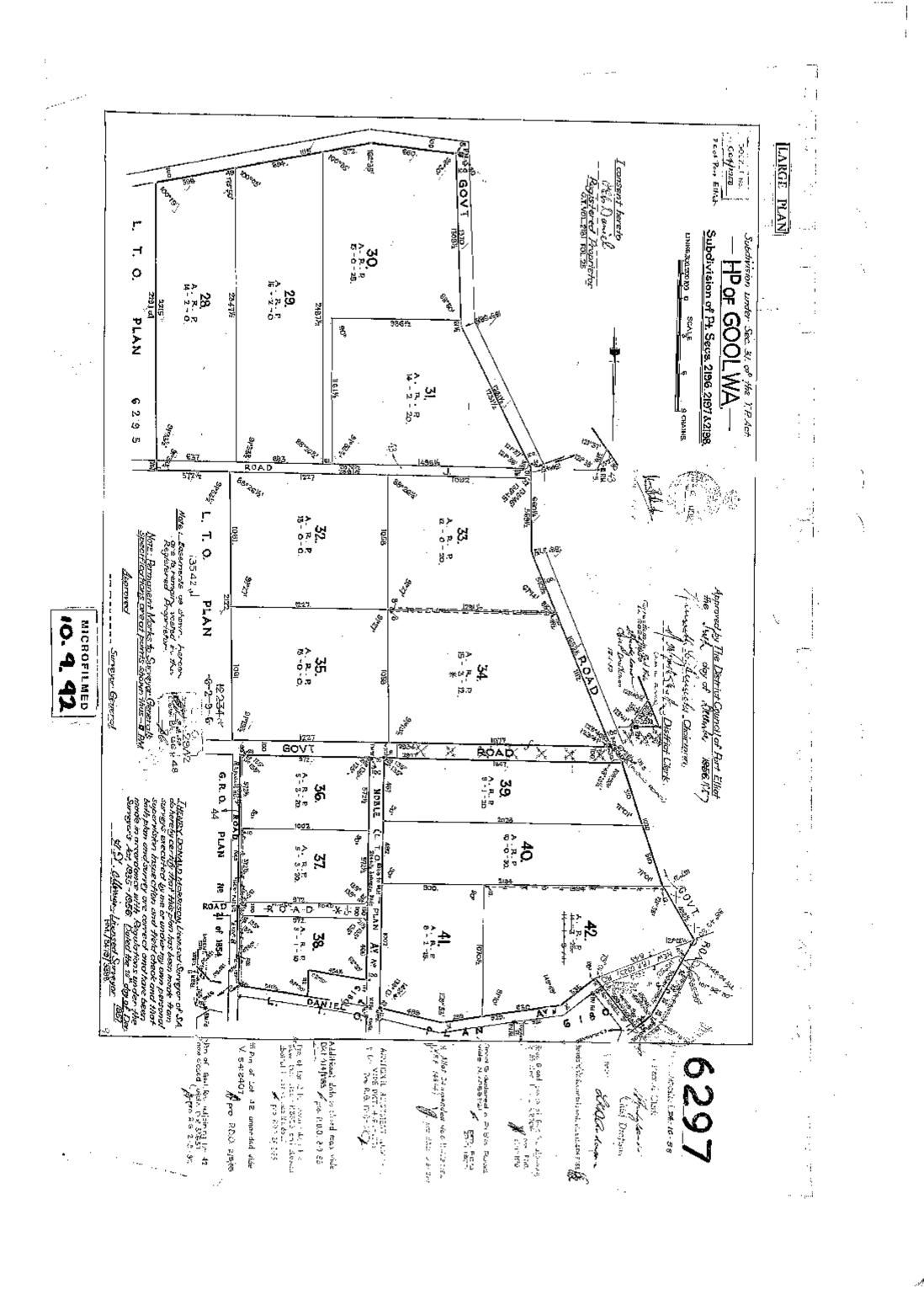


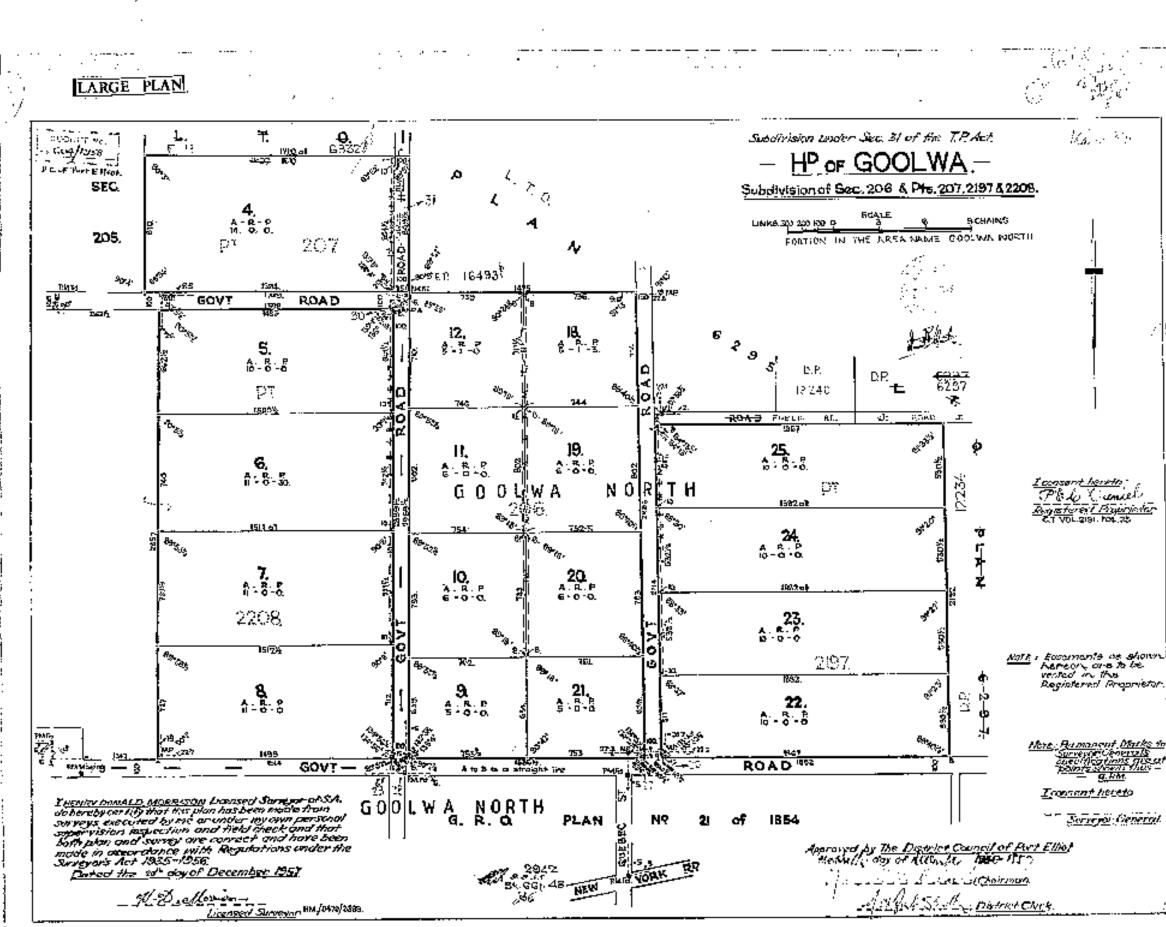
Page 2 of 2



Product Date/Time Customer Reference Order ID

Register Search (CT 5692/583) 05/01/2024 04:03PM Is05 20240105005258





-.

<u>6296</u> Date Deposited<u>24-10</u>: F**2** To Record Clark la fridy and Color Diejeans Le De La deron - arrai ಸಮಾಜ್ ೧೯೯೫ Read Houst with making the Noted Stars ለ2017/2020 / 2006/MENT NUMPERS VIOL 987, 4/611, 205 ያሎ አ.ዓ.በትፍትሪያ ያ Anopularizati te Arsa Navis and Ama Narrie Scendariz vide 134 (84 (3.4. Spyl Gaz. 5 Set 63 pg (101) (3.4. Spyl Gaz. 5 Set 63 pg (101) (3.4. Spyl Gaz. 6 Set 63 pg (101)



South Instralia. Mindered (CERTIFICATE OF TITLE.) Register Book, Vol. CCLXXIXFolio 25 Transfer Nº 2566 3 from solin beathans amuel - Illen and Story - Illen alle len a. in tolun now seised of an estate in fee simple, subject nevertheless to such incumbrances, jiens, and interests, as are notified by memorial underwritten land gluakden Us or endorsed hereon in.2 undrat of sochwa be containing right Wantamen g fillef an above or Marce a rever Brualereks and counded as approved the plan in the wargen herey which said Section 2012 delineated in the public map of the said Music and deposited in the office of the Surveyor-General, and deve originally granted to cheens 2196 and 2198 and the 197th day of her inter 1830 section 21964 terme the and action 2.148 to verhere 19 section unig. Nic day of arine 163 waters 22 & you the 22" day of fin schenn 205 and 20 bon the 1" day of shily 15 63 to Christian stu Tong under the hand and see alin Womence Haly becomer in chiefof the back prints In witness whereof, I have hercunto signed my name and affixed achecult day of 101 my seal this one thousand eight hundred and seventy Coghi presence of tedten Registrar-General. 2192 2193 Morteage Nº 83500 4 Tan Berlina in Cillia mill roduced and inforce 7194 Regener Brook Kor 1 Hang Boach C. Calline 2099 2226 205 207 Jen Remas allen 2 2195 2196 Samuel allen and 1472 Lyny allen to Stephen Cole of Woodlands 2939 1216 hear los Willie Stock owner of the above lands Robard the 20th day Alemaker 18 N 2208 \$206 2421 2197 mulator Act Reglins 1536 29.89 2977 Uld charge Atted alone matgage . 1? Pasting the and the and the on dated the 12 day younder 1878 & unless the 20 your December 1878 at 3 from the ford 2200 2199 2198 portil mt of 9 3616 home Stephen to Thomas allen Samuel allen and lile fing alter of the above land, un yyour finder the 26 the lay hear ch 1675 17 rate Land 1 30 5190. (moluding also other 20m Stichon lole Mathaniel alexander Whoy and Edward ware the 12 - day Castres Coursen 14-210 89 minuta

Septer 11

Thansfer No 2 2 26201 Sursuant to application to 33 5405 The Charles Jourschend Margrave The . bole to arme Mances Lillain bole Jonger of a decaide Solicitor is proprietor of an estate in fee Simple in the I a wafe of this wathin hand for we within land as the Excelor named reparate use Produce la plastime in the will dated the 12 day May 1897 ferithe Codicil there to dated the 18 day Imanuf culle sapetick. May 1877) of the will an avenued lance. Induced withen Cole who died on Olscharge of the above montgage Me gor a he the 23 day lane 1897 as appears by Protate Lated the 18 day by temper 1897 recent Birdowed thereing Produced for segretation the 10 " day huppy 1829 alg 2. 35 for he Produced for registration the I day December MMulallet Dery tak Dy There Lease Nº 229691 - Encluding also once Concerts from advice Formate Sellem Na ally. Descharge of the within mortgage the 296 945 Lole to the Trie a the store tand The 18 day april 187 gas spadvice the existention the Het day & ing theather sytheter Mary facter burte Mansfer M 33780 nom thanks Mortgale MO 278573 (Including also Hargener the younger to Charles albert Fit alto property from fline Frances Lillion Tole to hathaniel Alexander Anon Edward article of fingrency aut Varian Japan Indate for sough in the couther land potenced Service and herles Sporthand Tarrienes Propared how receptation the 21 day Contracte for regrot ation the 18 day aport 1847 at the 10 at 2 order fle leath. Thattgage Ro 339809 pour Charles altered litt the younger to Charles Townshend Discharge of the within Mortgage Harport The duced for registration that 8. No 276 573 la Very pl advised No com stadie for registation the 15 day fighter 18915 at 12-254 day your 1879 at Specific (Specific and porting) 1x Cilleath Depkage nansfer of the within Secrety age the 337009 from Charles Townshend Hargroom Mollgago V 296944 (inclusing to Mathamet alexander strang and Also alle property) from annie Frances Lilberton loves to Edward Carbon troysome both of Rathaniel Alexander Kurd bedward Aderande Scherton as appen 4 Sugar the 20 day June togy as 12, 15 - 20 Prefrex Swyme and Charles Sownshend Hargrave Meducil Tor regulation the 15 day October 1 Seath 25-3424 DIROMANDE OF THE WITHIN MORTOACE Nº 339 809 BY PRODUCT ENCORES D THEBEON PRODUCE APRIL 1002 . 189.15 at 1292 10 ... At Mall DepRog. ent Durrender of the within lease no 229691 by endorsement, thereon dated the 28 day March 1495 | Raduced for registrations the 2 day november 135 al alaska 380704 from Charles alter It Heath splate the the love and her you 2: Sthen from the 25 march Apr produces dease ho 298987 (Including also be in allalian the 2 day time yor other property from anne Grances as Man (Including other land) allow to Herbert William Maybeld Wir Themas Deg the alburn to Merbert William Maysie'd of the within land Lorin " view from the I day april 100: " "reduced by recessive the 21 day Romandal CANCELLED AND A RATINE CERTIFICATE OF TITLE ISSUER & Lette 755 of 1907 Vol. 774 Fol 4 Guilden anthony wer al 2 salues Acath Dep. Bollent

South Australia. (CERTIFICATE OF TITLE.) (0)Register Book Follo Propriate to Application nº 6680 Damuel Hen and Suy Hen all & Bilipic near Buchine Darmersare nomassien seised of an estate in fee simple, subject nevertheless to such incumbrances, liens, and interests, as are notified by memorial underwritten or endorsed berean in prate section of lande situative in the Royand read the coming the million net 210 - containing minety seven acres or the raberts and compared us appears is the secon in the mangin heres, which said Section______ delineated in the public map of the said Constructed, deposited in the effice of the Surveyor General, and one originally granted The 31 to loog to forme 35 mouser the heard, and seals of the Berny Edward Jose Leutenanit In witness whereof, I have hereunto signed any name and affixed my seal this Murry full day of Arober one thousand eight hundred and seventy ? aphi in presence of 1 ducid Registrar-General nortgage from John Rudham here to when nelling of Spestered in the general ly my offerd Report Teneral pannalte. 93618 pm. Il 2196 Allen San allen and fay allen to Stephica Cole 219; Wordland dear firt Stut Stockownee g letra land Froduced the 20 21.9.9 21.20 Bur the ceber M - wcharge of the above land, as appears y reconveyance liquitored Nº 30 Book 306 Duduge and entered the 12th day of Rebusing 1879 at 11 am DepRer Gent. rifague Mortgage Nº 95170. (Including also other Dieperty / from Stephen Cole to

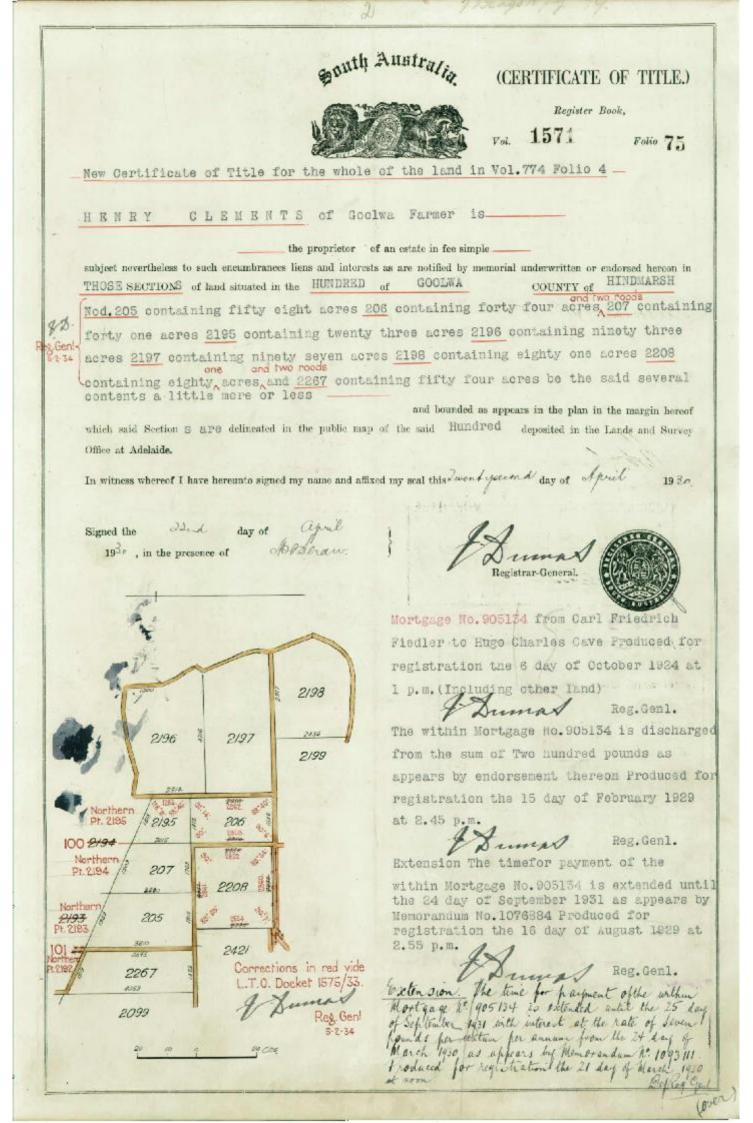
Other Dieferty / from Stephen Cole to Hathaniel ale lander Whox and Edward Castres Gurynne Produced The M2th day Hebruary 1874 at Ham Manuf culton Depthy

2620 Unne Frances Sellurn Cole the withen have for the to application the 25 day her APPal open

Wilcharge of the Shis monthe Magorio MUCEnant to applecation the 3354057 by receipt Endorse Heren, Produced Charles Jaumshends Hargaares the going as of allerise Solicitor so propriator of and for represention the 14 th day of heary 1887 al 2. 35 7 . In Manufatter sapergrad the Execution marrieds in the well dated the 12 day May 1894 with Codered therets donted Lease Me 229691. (Including also other texpecty from Arme Frances blettern bole The 18 day May 1877 of the within manual anne Trances Lettuins Cole who did me the "3 day good 1897 in appears by hist it to John Price of the addin loand . I mus 7 years from the 1 to day annay 1839 - Victor dated the 18 day September 1897 Sandered In with atom the My " day a hear 125 at for regist ation the I day Sveen to 1198 2. is the the the mile and 11 30 au montgage no 276573 Sucheduse Discharge of the within Inortogie to 2769" also althe thereast formal there France Lilborn by recorded endersed thereas the densed for Ode to Wathaniel Counder Know, Church hege the lim the follow apone 1899 as 3 for Castra Swame and Charles Townsheed Varia Discharge of the within mosty so 2769 -Produced for recentation the 21 dry Rovershow Ranger JA339808 pom Charles My: HE & Dalow F. Meath Lellon Hargeaux - the youngen to Charles albert Till of Currency Creek taxment of and estate in for Simple in the worth I have The Anced for supertration the 18 day your 276573 by to gest en do ned there produces for requitration the 15 day Operator 1995 at 12 5 pm 1899 ~ Bleath Dyo the fine Heath DepReg. Cul Mortgage the 339809 from Charles albert lit to Charles Tomatend Mortgage 10 296 get of Cuchending also the property from arme Anegran Traduced for registrations The M day averal 1894 at 34 Nathaniel alexander Know Contracting other property Jadward Castren Ewyne Acati and Charle Townshend Harging Broduced for regentration the 15 day 100 19 19 5 at 12 59 Ranger of the within Mostly ye Hageave to Mathamad alle dentros and Edward Cantres Troyance both of All render of the within deane hos by Endrose and there there there 239691 by endpresement thereon dated t 20 day march 1875. Raduced boy two register ten the 20 day for revisitation the 21 day Rovember 1985 a 1897 at Z. As fore 2: Staking A beath system Marthe Restry the DISCHARGE OF THE WITHIN MORTGAGE. NO.3.3.9.50 BY RICEIPT ENDORS D THEREON PRODUCED AND REDISTRATION THE ADDRESS PRODUCED AND REDISTRATION THE ADDRESS PRODUCED AND REDISTRATION THE ADDRESS PRODUCED AND REDISTRATION Lease ho 298987 (Including also the propertit blow arme Finces album. to Werbert William May field of the earthing land, Lering wears now the day april 1000 Priddered for 21 day nonember spice Leave to 380 704 from Charles allers 29 Harthe May Rifted arthur land Serme five years for constalition the 21 day Rosember 1490 al * I the con He is day march iger products Descharge ofthe within Mortgage & regretisher the Joday May be as Man (Localiday of la the 2 CANCELLED Golly AND A NEW CERTIFICATE OF TITLE ISSUED, FIDE LETTER NO. 78 POF10 0.7 ghitful I far FOL 4 Dopt

1008786 THEREON PRODUCED FOR REGISTRIA LON THE 21 DAY OF Australia AT HOT Marcin REP NEG GENL (CERTIFICATE OF TITLE.) MORTGAGE wether DISCHARGE OF THE No. 1004726 BY MEMORANDUM No 1093110 Register Book, DAT TETRATION TEB False Takeh 19 30 AT 200 DEP REG. GENL of Title from Sol 279 Folie 25 and Sol 292 Fole 97 Sertineat albert charles of Currency Creek Farmer is the proprietor of an estate in fee simple. subject nevertheless to such incumbrances liens and interests as are notified by memorial underwritten or endorsed hereon in These SECTION for land situated in the Hundred of Goolwa COUNTY of Condmarsh 76° 205 containing fifty eight acres 206 containing forty four deux 207 containing forty one acres 2195 containing liventy three acres 2196 con ninety three acres 2197 containing nonetry seven acres 2198 containing righty acus 2208 containing eighty acres and 2267 containing fifty four acres the said several contents a little more or less and bounded as appears in the plan in the margin hereof which said Section I. and delineated in the public map of the said Bundard deposited in the office of the Surveyor-General In witness whereas I have hereunto signed my name and affixed my seal this Naturhy sixthe day of . Cicture les ______ 26 % day of Nounder Signed the in the presence of 1907 to blant orde Registrar-General ase 16 380704 por Charles alore to James Marino Gordon of the Lett Term line years nom the within land Fieducad for 25 day March 1902 2193 registration the 20 day May 1902 al 11. a.m. (Including other land) Eles Mig: 9 2194 22267 1 S 2099 205 810 207 8 2195 2196 O alle allace 35070 H & extra de list an 接法 4.72 4216 art and the Ser VERIER 2208 \$206 e disting the set 2197 2421 9907 2198 2199 anop lar loda Mew Or requested GEN 20 maric mt Edwards E.A

Mortgage no. 556192 12 Mansfer W 995133 min Augo clading other land from bart hedrich todler of she de Cainsworth Dona to Charles albert litt Produced to wa promer of walste me a reinche in the witten for regulation the 13 Vernett Edwards Cep Reg Place 1924 at 1 mg My 4 10 here The a Bore Mortgage, Ro. 556192 is discharged from the sur N. 9.05/34 / mu rounds as appears by andere Jugo Charles Care Monda est ment there are the y days the obse 172 at fing the flag of Sevenhundred and two bart. Thanks base throduced March 1414 al Mary other land Allk Verint Epirand liphed 1.VAL The alcoe Mostying the 556 10 Mansfer Nº 100 7725 pombare is an tended until the first Ariedrich Sudder to William Sexton Foxton of lugof March 141 y with collain additional covenus burrency breek trazici of an estate on fee supperent by Marionanders - simple in the wohn land Produced The liger I wohered for regar for read tration the r day of July 1907 ignined mining whenter by hig Matkewood Jukgen. MSCHARGE OF THE WORTGAGE Mortgage 11° 1007 726 from William Texton Hor on to bard dreedrich Fieler REON PRODUCED Produced sog ugestration the 12 day ghely THE AT I B CAY OF 192 at 230pm Including other land and. Dortgage Nº 1008786 from bare Ransfin A 710602 from Eliger Hugo til a clor Cave of Vielor Harbor Thagwin of a estate of Vielor Harbor The section floods for far dompte a Treatich Fielder to albert Davae and affect leves Sawe of the above thortgage. the 21 day of July 1927 as 21 40 pm - - Rocking Seul lique trations the 15 days frage / 1919 at 3 pm The within Mortgage No 905134 is Horanez anta aupty face discharged from the surn of Goo hundred Can the Stiger Spusworth bodd Goduced for registerption the 15 day of of aging a fre Packiding other Lebruary 1929 de Hapm Alorei Depterfac Waran hugt The. No 916 April Martine TRANSFER No. 1060321 PROM William Pexton Repton to Henry Clements of Goolwa OF AN ESTATETS MELE IN THE WITHIN LAND. 30 FRODUCED april 13/ m mapin The Man near beau PEODUCED POR REGISTRATION THE 15-DAY OF 790 913 3 returned Altaly DEP. REG. CENL. to stension. The time for payment of the within Mortgage Nº 905134 to extended until the 24 day of the tenter 1931 as appears by Memorandum Nº 10710884. Produced for registration the 10 hay of August 1929 at 255 for Memorandus 1929 at 255 for Memorandus Defleg Cont autiuly



BANSFER Do. 44 1629408 Asteres Limited to Sinclair MORTGAGE No. 10 93 112 FROM FROM Kenry Clements Laira Fartch of Goolwa Dairy Farmer of Portion Section 2208 to Bugo Charles Cave 21 DAY OF PRODUCED FOR REGISTRATION THE 21 DAY OF March 1930 AT KOON (Including other PRODUCED FOR REGISTRATION THE 7 DAY OF land 19 50 AT 11-50 am July Malleriooo at Rose P DEP. REG GENL. MORTGAGE No. 1093113 SANCELLED AS RECARDS LAND & TRANSPOR FROM to barl Friedrich Fiedler PRODUCED FOR RECIPTRATION THE 21 DAY March 1930 AT MOON (Including other find) Henry Clements AND NEW CERTIFICATE OF TITLE ISSUED VOL 2/8/ FILLO 22 DAY OF My cecurior. HMA. GRML. TRANSFER No. 1629 Log 1 Malercon DEP. REG GENL. 103532 forcelosure Stanton and Ella Jane Stanton Foreclosure Order Nº 1120638 OF THE WITHIN Section 2267 PROPUSED FOR REGISTRATION THE 4 dated the 12 day of June 1931 in favor DAY OF 19 50 AT 11 5000 July of Hugo Charles bave , Victor DEP. REG. GENI. Harton Grazier unged to Mongage Nº 905134 Entered they 12 day of June 19 31 at 11 am WELLED AS REGARDS LAND & TRANSPER W. 1629 409. AND NEW STRIFTCATE OF TITLE ISSUED VOL 2/87 POLID 23 D905134 appeleaus DED. RED. GHET. DISCHARGE OF THE within MORTGAGE TRANSFER No. 16 29 410 Astigues dimetera to bui fames MRGH No. 905134 to Kinlay and the brie all Kinkay a me BY ENDORSEMENT THEREON OF THE ATTHIN Sector For 205 BET Jenants in Loman 405 PRODUCED FOR REGISTRATION THE 4 DAY OF PRODUCED FOR REGISTRATION THE 17 DAY OF Rotallecond 19 50 ST 11. 53 2 DEP. REG. OENL. fuly trass002 DHP. MEG. GENL LEASE No. 1485003 shugo bharles bare to John beat waters and James holland flack of THE WITHIN LAND. TERM Two year from GANGELLED AS REGARDS LAND & TEANATHE NA 1629 4/0. AND NOW CERTIFICATE OF TITLE ISSUED VOL J/81 POLICO 4 the I day of July 1936 afeccars and and 9 PRODUCED FOR REGISTRATION THE 9 December 18:46 AT 11. 30 an DAY OF TRANSFER No. 1629411 - Percy Edward nchuding other land) Caffe cours DEP. REG. GENL *Co13918 Clarence Daniel of the balance OF THE WITHIN Land TRANSFER No. 1613018 PROM Bugo Ungalos Cauga. 10 asturos Linu ba of 32 & nume Atreet Adelande an estateon file simple in the within LAND PRODUCED FOR REGISTRATION THE " DAY OF 19 50 AT 11-50 2.0-July enrogen DEP. REG. GENL. THANSFER AND A TRANSFER PRODUCED FUE REGISTRATION THE 22 DAY OF AT W45PM ALL DER. REG. GENL OF TITLE HADID VOL 2/8/ POLIDES appellary an in april 152,0409 7/62 71629408-T109411 1 1629412

South Australia.

(CERTIFICATE OF TITLE.)



. Register Book,

Vol. 2181 Folio 25

Pursuant to Memorandum of Transfer No. 1629411 Registered on Vol. 1571 Polio 75

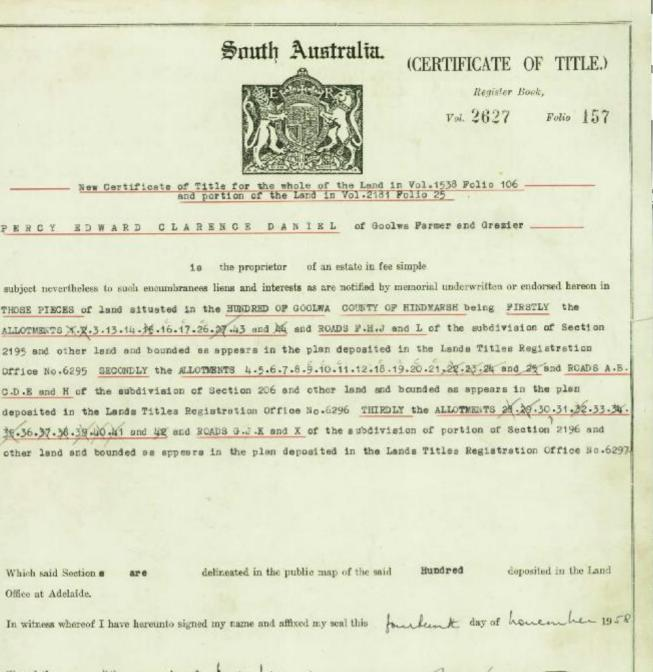
PERCY EDWARD CLARENCE DANIEL of Cleve Farmer and Grazier

is the proprietor of an estate in fee simple

subject novertheless to such encumbrances liens and interests as are notified by memorial underwritten or endorsed hereon in THOSE FIRCES of land situated in the HUNDRED OF GOOLWA COUNTY OF HINDMARSH being the SECTIONS 206 containing forty four acres and two roods 207 containing forty one acres, 2195 containing twenty three acres 2196 containing minety three acres, 2197 containing ninety seven acres 2198 containing eighty one bereak and PORTION OF SECTION 2208 containing forty three acres and thirty perches be the said several contents a little more or less WHICH said piece of land is more particularly delineated and bounded as appears in the plan in the margin hereof and therein colored green


Which said Section a delineated in the public map of the said are Hundred deposited in the Land Office at Adelaide. day of December 1957 In witness whereof I have hereunto signed my name and affixed my scal this Unit 10ch day of December Signed the M. dove 1951 , in the presence of 56 070 6180 Registrar-General. Northern P: 2194 100 Pt 219F MORTGAGE No. 1629412. FROM 205 Fercy Edward Clarence & 207 21.95 2196 TO THE STATE BANK OF SOUTH AUSTRALIA. PRODUCED FOR REGISTRATION THE 4 DAY OF 4.214 1950 AT 11. 50 Qu lan 2197 WALNAIL OF THE WITHIN MORTGAGE No. 1629412 m Red Vol BY ENDORSEMENT THERRON 2199 PRODUCED FOR ERGISTRATION TER DAY OF marg AT // Some DEP. LEO. GENL Roads In Deposited Plan 6180 MORTGAGE new REDESIGNATED as Allotment(s) 64 to 12 incl Percy Edward blarence Saniel TO THE STATE BANK OF SOUTH AUETRALIA 20 10 20 Chs PROBUCED FOR REPISTRATION THE DAY OF narch 行例書

A1769959 1/8/57 THE WITHIN LAND IS DISCHARGED FROM THE WITHIN MORTBACE NO. 1769959 AS APPEARS BY ENDORSEMENT THEREON. PRODUCED FOR REGISTRATION THE 4 DAY OF Office 1957 at 2:20 pm puthica DEP. REG. GENL CANCELLED AS REGARDS PORTION OF THE WITHIN LAND (1 M NOW 1/ PLAN No 6/80) A223 A NEW CERTIFICATE OF TH NOW IT ILAN No 6180 AND A NEW CERTIFICATE OF TH ISSUED VIDE LT.O. 2229 OF 1953X VOL 3565 FOL 196 P1957 Weller DEP. REG. GE Ortion of THE WITHIN LAND Road + Coblanadu IN DEPOSITED FLAN No. 6180 60 VERTICIA Portion of IN DEPOSITED FLAN No. 6180 to VESTED I THE District bound of for Ellipt BY VIRTUE OF SEC. 14 313 DEC. 1 OF XCT 12 OF 1825 VIDE L.T.O. DOCKET No. 2029 OF 1957 THIN LAND (LAND IN PLAN NO 2335 ISSUED VIDE LTO DOCKET 2021 157 1958 Copeccaus on V R. et 165 2633/62. Hal AND new portion of ketion 2198 CERTIFICATION VIDE Little 2639 VOL. 3039 FO CERTIFICATE OF THLE VOL.3039 FOL.200 BEP. REG. GENL.



Signed the U.S. day of porentier 1958, in the presence of Ahailland ^{a cling} Registrar-General. Rosal the 15 (16t 24) -TH AUSTRA TRANSFER No. 2019 FROM Party Edward Elgenne Paniel to Aborace Clement on Cauley and Jury retro of Cauley OF THE WITHIN LOG 22,2227, 28,27,28,32,35,39 OF THE WITHIN LOG 22,2227, 28,27,28,32,35,39 Restudivision Approved under Sec.15. T.P. Act 1829-1857 Vide Docket 3524 01958 THIN Lol 22, 21, 24, 25, 27, 28, 32, 14-3-1958 AU/ and Portion a m glob 390 no etco Hen (lat 29) CANCELLED AS REGARDS ABOVE LAND AND NEW C.T. ISSUED Reaubdivision Approved under Sec. 15 T.P. Act 1929-1967 Vide VOL. 267/ Docket 2594 0 1958. Con a constant, DEP. REG. GEN. Resubdivision Approved under Resubdivision Approved under Sec. 11 . P. 4. 1323 1-2131939 Ben. H. T.P. Act 1929-1957 Vide 1 T.O. Docket 3546 of 1959 LR 25/1459 (bt 1) TRANSFER No. FROM Lency Edward Elanence Daniel tstan Approved unde Weil Ayliffe of pestio 500 15 . P. A. 130 OF THE WITHIN Lot PRODUCED 12/6 1959 AT 12:15 A Miloli Allor37. LA 367/1959 (6030) 20 270.186 61 DEP. REG. GEN. CANCELLED AS REGARDS ABOVE LAND AND NEW C.T. ISSUED Resubdivision Approved under Sec. II T.P. Act 1929-1987 Vide DEP. REG. GEN. Cont el aus Eber

T+132928 Percy Edward Clarence Saniel to Peter Edward & larence Daniel to George Morrow be haven of or the WITHIN lot 34 Balance Progeo 18.6. 1959 AV 12.10 fm. DEP. REG. CEN TRANSFER No. 2132 728 Andrea Pisentin at Salance lot 29. PRODUCTO 26/1/ 1960 AT 2/m mering THE AS REGARDS ABOVE LAND AND NEW CT. ISSUED 289. 1889. ORM. CANCELLED AS REGARDS ABOVE LAND AND NEW CT. HELED VOL 2786 FOL. 168 VOL 2681 FOL 81 magh loffeleaides REG. CEN DEP. REG. GEN. Tausoph & 72145978 F333013. TRANSPER No. 22 33013 FROM Every Edward blaromet Sanie 6 15 TRANSFER No. JNS 976 FROM Arcy Edutard EANSFER No. INS 476 to Healey united Alexander Sudley Wright OF THE WITHEN Lot 37 Proprint 241/1960 AT 12 40pm. OF THE WITHIN Lot 42 PRODUCED 18/19 1959 AT DEP. RES. CODA. CANCELLED AS REGARDS ASONS LAND AND NEW CT. ESCHO VOL 2803 FOL 178 DEP. REG. CHN. encog CANCELLED AS REGARDS ABOVE LAND STATE ISSUED VOL 2691 FOL 23 appelland. HG. GEN. 73-66276 TRANSFER No. 2266276 to Healey (Holdings Limited Healey TRANSFER No. JH 597 8 FROM Recy Edward Clarkie Daniel to Kange dward OF THE WITHIN Got Hay Jaman and PRODUCED 199 1959 At Passe Helle Ja OF THE WITHIN Lot 15 Jay PRODUCE 23/2/1961 AT 12.20 pm CANCELED AS REGARDS ABOVE LAND AND AND AND GEN. DALLAS REGARDS ABOVE LAND AND NEW CT. LOSU DEP. REP. GEN. Volazzag Fol NY2 Uncellet Gen. DEP. REG. GENIL 7=155 (156 +5 TRANSFER No. 9/55656 FROM Pency Educan Blancing Daniel to Francis Sale Hamilto Jessie Millen Janman and Cell Janman and 12497114 (ADASE) Danders AT 2.10 pm TRANSFER No. 22971141. CANCELLED AS REGARDS ABOVE LAND ANT NEW CT. ISSUED to Fibolya baortan 1.53 OF THE WITHIN Lot 31 PRODUCED 28 2. 1961 AT sector Uspeccaus DEP. REG. GEN. DAP REG. GEN. 12164 057 CANCELLED AS REGARDS ADOVE LAND AND NEW C.T. ISSUED VOL 2982 19-14 TRANSFER No. 2/6403/ FROM Perry Edward Clarence Daniel to William Raymond Rompson and Reased Joan Thompson of Portion OF THE WIRTIN Edit 12.30/2 PRODUCT 12-1/1952 AT 12.30/2 DEF RET GEN. A.A. Ogeno DEP. REG. GEN. OHER DRACTSWAR VIEL ONT2008, / DO. DAP AND GEN. Uppeleano 150. GBN CANCELED Cavear 215/700 2015 AND 26 new and a Balance CERTIFICATE OF THIS AROGEN DEP. REG. GES CAVERT No. 218/189 LODGED BY willham Raymond BUER MUTHEN HAND, PRODUCED 9/1/18/0 ATLANN BUER REG. CEN. mel DEP. REG. GEN. bareat lato 9 10 11 16 17 18 19 20 21 5 26 2183776 CAVEAT No. 1/83796 LODGED BY anning the obled CAVEAT No. 1/83796 LODGED BY anning the obled LOTS 910 11-16 17 18 19 20 31 - 26 COVER ANTHEN LAND PRODUCED 19/24 60 1 3.50 AN INF. REG. GEN







(CERTIFICATE OF TITLE.)

Register Book,

101. 2681 Folio 81

Pursuant to Memorandum of Transfer No.2132728 Registered on Vol.2627 Folio 157-


GEORGE MORCOMBE RAVEN of Naracoorte Salesman -

is the proprietor of an estate in fee simple

subject nevertheless to such encumbrances liens and interests as are notified by memorial underwritten or endorsed hereon in <u>THAT</u> piece of land situate in the <u>HUNDRED of COOLMA</u> <u>COUNTY of HINDMARSH</u> being PORTION OF ALLOTMENT 34 containing seven acres or thereabouts of the subdivision of portion of Section 2196 and other land and more particularly delineated and bounded as appears in the plan in the margin hereof and therein colored green <u>WHICH</u> said Allotment is bounded as appears in the plan deposited in the Lands Titles Registration Office No.6297

Which said Section is delineated in the public map of the said Hundred deposited in the Land Office at Adelaide.

| In witness whereou | f I have hereunto signed my name | and affixed my seal this 74 | | 19 57 |
|------------------------------|---|-----------------------------|-------------------|----------|
| Signed the 19 57 in the j | 21s day of July presence of P. L. Lyona Plan 7616 6 The land in | his Certificate is | Registrar-General | GENER |
| ABUTTAL VICE V 48 | 80152 33 BO ALLOTMEN IN FILED PLAY | AFFEC ENQUI (S.G.O. | PLAN | ISTRAL 7 |
| - 3 ₉₁₇₃ , | PT 34 | 12246 Sa G | -T\$+23553- | |
| 35 g 🗞 | 1418./z | 5) k. Z. | | |
| in us | EP 14814 ⁽²⁾ | Soft of | | |
| A A | CHARTER 14814 | anton at | . 0 | VER |
| | 3 0 31 | CHS Q.J. | | to |
| | 3 <u>0</u> 31 | CHS 0.5+ | - | - Ju |



ORIGINAL CERTIFICATE OF TITLE

South Australia

Register Book. Volume 4220 Folio 84



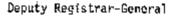
New Certificate for the balance of the Land in Vol.2681 Folio 81

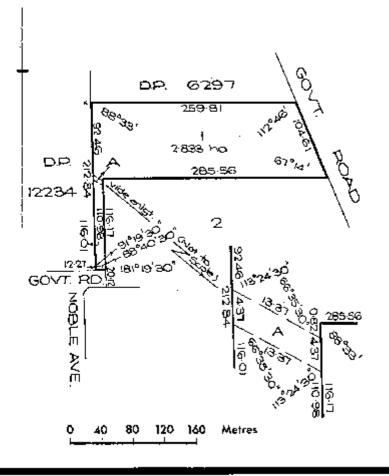
<u>GEORGE MORCOMBE RAVEN</u> of Naracoorte 5271 Salesman is the proprietor of an estate in fee simple subject nevertheless to such encumbrances liens and interests as are notified by memorial underwritten or endorsed hereon in <u>ALLOTMENT 1</u> of portion of Section 2197 <u>HUNDRED OF GOOLWA</u> in the area named <u>NORTH GOOLWA</u> (L.T.R.O. FILED PLAN No.14814) and delineated on the plan hereon by bold black lines <u>SUBJECT</u> to the easement more particularly set forth in Transfer 5123553 in and over that portion marked A hereon

In witness whereof I have signed my name and affixed my seal this rightarrow day of march 1984. Signed the rightarrow day of march 1984, in the presence of rightarrow hold rightarrow day rightarrow d

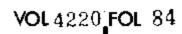
A.J. Sharman











.

.

.



Certificate of Title

| Title Reference: | CT 5468/408 |
|-------------------------------|--|
| Status: | CANCELLED |
| Parent Title(s): | CT 4220/84 |
| Dealing(s) Creating Title: | CONVERTED TITLE |
| Title Issued: | 07/11/1997 |
| Title Cancelled: | 26/06/2012 |
| Child Title(s): | CT 6095/951, CT 6095/952, CT 6095/953, CT 6095/954 |
| Edition: | 5 |

Dealings

| Lodgement Date | Completion Date | Dealing Number | Dealing Type | Dealing Status | Details |
|-------------------|--------------------|-------------------|---|-------------------|--|
| 23/05/2012 | 27/06/2012 | 11764021 | CERTIFIED APPLICATION FOR DEPOSIT OF A PLAN OF DIVISION | REGISTERE D | GEOFFREY LEONARD HODGE |
| 29/06/2007 | 26/07/2007 | 10739550 | MORTGAGE | REGISTERE D | BANK OF WESTERN AUSTRALIA LTD. |
| 29/06/2007 | 26/07/2007 | 10739548A | DISCHARGE OF MORTGAGE | REGISTERE D | 9786879 |
| 17/02/2004 | 02/03/2004 | 9786879 | MORTGAGE | REGISTERE D | COMMONWEALTH BANK OF AUSTRALIA |
| 17/02/2004 | 02/03/2004 | 9786877 | DISCHARGE OF MORTGAGE | REGISTERE D | 9235097 |
| 11/12/2001 | 09/01/2002 | 9235097 | MORTGAGE | REGISTERE D | WESTPAC BANKING CORPORATION |
| 11/12/2001 | 09/01/2002 | 9235096 | DISCHARGE OF MORTGAGE | REGISTERE D | 8937880 |
| 02/08/2000 | 28/08/2000 | 8937880 | MORTGAGE | REGISTERE D | ST.GEORGE BANK LTD. (ACN: 055 513 070) |
| 02/08/2000 | 28/08/2000 | 8937879 | TRANSFER | REGISTERE D | SILVESTRO CAPURSO, MEREDITH ANN CAPURSO |



Certificate of Title

| Title Reference: | CT 6095/954 |
|-------------------------------|--------------|
| Status: | CURRENT |
| Parent Title(s): | CT 5468/408 |
| Dealing(s) Creating Title: | RTC 11764021 |
| Title Issued: | 26/06/2012 |
| Edition: | 5 |

Dealings

| Lodgement Date | Completion Date | Dealing Number | Dealing Type | Dealing Status | Details |
|-------------------|--------------------|-------------------|-----------------------------|-------------------|---|
| 21/03/2022 | 30/03/2022 | 13746942 | MORTGAGE | REGISTERE D | AUSTRALIA & NEW ZEALAND BANKING GROUP LTD. (ACN: 005 357 522) |
| 21/03/2022 | 30/03/2022 | 13746941 | TRANSFER | REGISTERE D | GOOLWA TOURIST RESORT PTY. LTD. (ACN: 141 262 740) |
| 21/03/2022 | 30/03/2022 | 13746940 | DISCHARGE OF MORTGAGE | REGISTERE D | 11806801 |
| 10/02/2022* | 15/02/2022 | 13689516 | TRANSFER | REGISTERE D | MEREDITH ANN CAPURSO |
| 10/02/2022 | 15/02/2022 | 13722591 | WITHDRAWAL OF CAVEAT | REGISTERE D | 13688057 |
| 20/12/2021 | 23/12/2021 | 13688057 | CAVEAT | REGISTERE D | CHRISTIAN CAPURSO |
| 16/08/2012 | 31/08/2012 | 11806801 | MORTGAGE | REGISTERE D | BENDIGO & ADELAIDE BANK LTD. (ACN: 068 049 178) |
| 16/08/2012 | 31/08/2012 | 11806800 | DISCHARGE OF MORTGAGE | REGISTERE D | 10739550 |
| 29/06/2007 | 26/07/2007 | 10739550 | MORTGAGE | REGISTERE D | BANK OF WESTERN AUSTRALIA LTD. |



Product Date/Time **Customer Reference** Order ID

Register Search (CT 6095/954) 05/01/2024 03:13PM LS051336_EP 20240105004733



The Registrar-General certifies that this Title Register Search displays the records maintained in the Register Book and other notations at the time of searching.



Certificate of Title - Volume 6095 Folio 954

CT 5468/408 Parent Title(s)

Creating Dealing(s) RTC 11764021

Title Issued

26/06/2012 Edition 5

Edition Issued

30/03/2022

Estate Type

FEE SIMPLE

Registered Proprietor

GOOLWA TOURIST RESORT PTY. LTD. (ACN: 141 262 740) OF PO BOX 329 GOOLWA SA 5214

Description of Land

ALLOTMENT 54 DEPOSITED PLAN 89165 IN THE AREA NAMED GOOLWA NORTH HUNDRED OF GOOLWA

Easements

SUBJECT TO EASEMENT(S) OVER THE LAND MARKED B (T 5123553)

SUBJECT TO EASEMENT(S) OVER THE LAND MARKED T FOR THE TRANSMISSION OF ELECTRICITY BY UNDERGROUND CABLE (RTC 11764021)

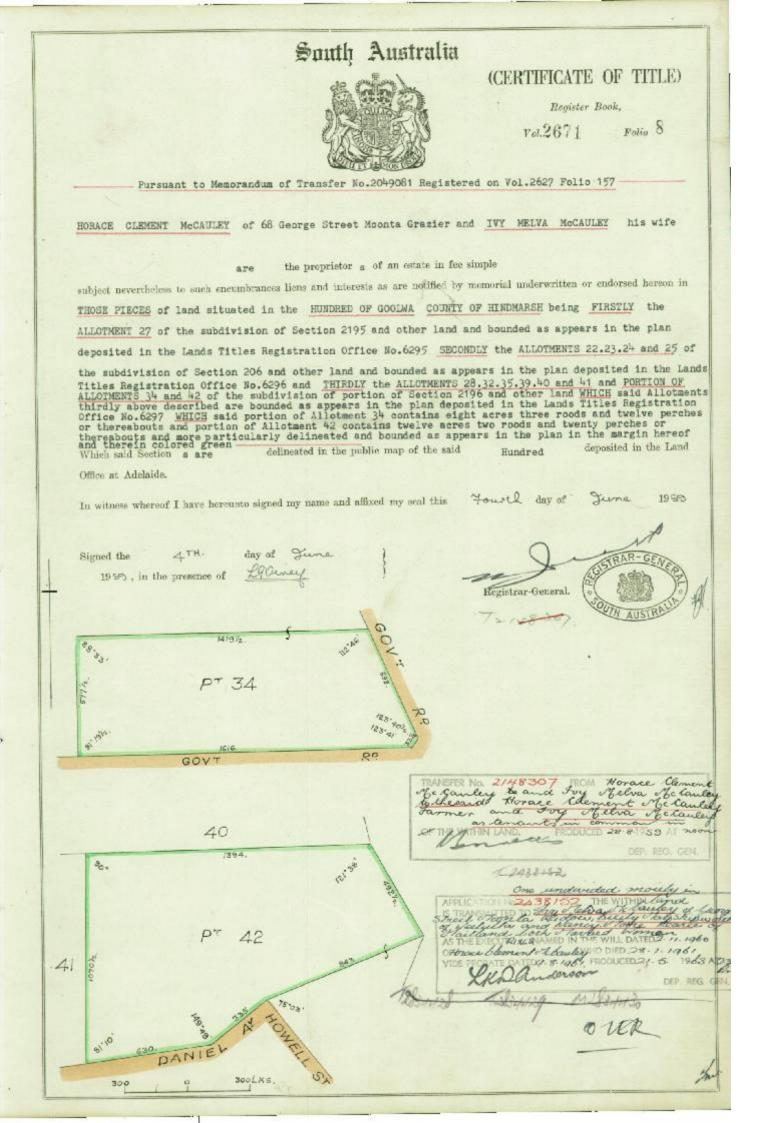
Schedule of Dealings

| Dealing | Number | Description |
|---------|--------|-------------|
|---------|--------|-------------|

MORTGAGE TO AUSTRALIA & NEW ZEALAND BANKING GROUP LTD. (ACN: 005 357 522) 13746942

Notations

| Dealings Affecting Title | NIL |
|---------------------------|-----|
| Priority Notices | NIL |
| Notations on Plan | NIL |
| Registrar-General's Notes | NIL |
| Administrative Interests | NIL |



and the second second TRANSFER No. 2334428 & John William Wheeler of Goolwa Wheeler of Goolwa OF THE WITHIN LAND. PRODUCED 36 6 MIDAT3 20 M. GOSLER DEP. REG. GEN. Mar I have TRANSFER No. 2834429 & Charles Gordon Mary and OF THE DATHIN Lots John Uner PRODUCED 36.6 135 3257 allots 22, 23, 240 m to back CANCELED AS REGARDS ABOVE LAND OND NEW C.T. ISSUED CANCELED AS REGARDS ABOVE LAND OND NEW C.T. ISSUED Mallahaon Program DEP. REG. GEN. CANCELLED AND Ralance CERTIFICATE OF TITLE VOL 3585 FOL 78 Malana Braghen DEPURES CENL

South Australia



(CERTIFICATE OF TITLE)

Register Book,

Vol. 3535 Folio 78

Balance Certificate of Title from Vol.2671 Folio 8

JOHN WILLIAM WHEELER of Goolwa 5214 Fermer and GWENDA WHEELER his wife

are the proprietors of an estate in fee simple

subject nevertheless to such encumbrances liens and interests as are notified by memorial underwritten or endorsed hereon in THOSE PIECES of land situated in the HUNDRED OF GOOLWA COUNTY OF HINDMARSH being FIRSTLY PORTION OF ALLOTMENTS 22.23.24 and 25 of the subdivision of Section 206 and other land WHICH said Allotments are bounded as appears in the plan deposited in the Lands Titles Registration Office No.6296 and SECONDLY the Allotments 32.35.39.40 and 41 and PORTION OF ALLOTMENTS 34 and 42 of the subdivision of portion of Section 2196 and other land WHICH seid Allotments secondly above described are bounded as appears in the plan deposited in the Lands Titles Registration Office No.6297 WHICH said portion of Allotments firstly and secondly above described are more particularly delineated and bounded as appears in the plan in the margin hereof and therein colored green

Which said Sections Bre delineated in the public map of the said Hundred deposited in the Land Office at Adelaide.

In witness whereof I have hereunto signed my name and affixed my seal this 13 the day of December 1967

13 th Signed the

day of December 1967 , in the presence of L. de Unices

H.Collen M_2224430 Registrar-General ortgage no - 2834 430. 4 rehra mc Cauley as to the 16.000.00


by may Shipworth a as to the sum of \$ 16.000. Peerce Producol 30.6. 1467 at 3.25/

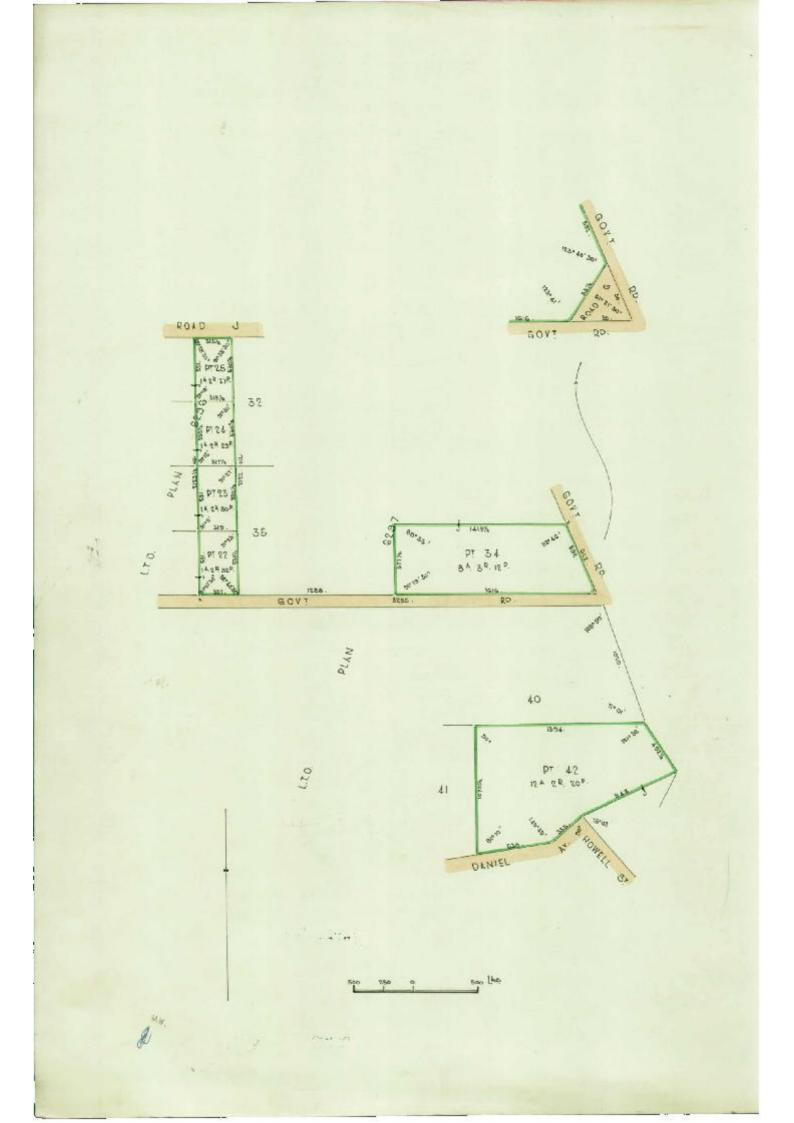
star Dep Reg Some

OVER

THE WITHIN NAME 2 and ltored PRODUCED 24.12.196 .100 Dep. Reg. Gen. Winghes.

CANCELLED AND New CERTIFICATE OF TITLE ISSUED VIDE 2969799 VOL 3608 FOL 134. K. Condon DEP. REG. GENL. SHEET No. 2 ATTACHED





South Australia



(CERTIFICATE OF TITLE)

Register Book, 3608 Folio 134 Vol.

Pursuant to Memorandum of Transfer No.2969799 Registered on Vol.2978 Polios 130 and 131 and New Certificate of Title for the whole of the Land in Vol.3535 Polio 78

JOHN WILLIAM WHEELER of Goolwa 5214 Farmer and Grazier and GWENDA WHEELER his wife

are the proprietor s of an estate in fee simple

subject nevertheless to such encumbrances liens and interests as are notified by memorial underwritten or endorsed hereon in THOSE PIECES of land situated in the HUNDRED OF GOOLWA COUNTY OF HINDMARSH being FIRSTLY PORTION OF ALLOTMENTS 22.23.24 and 25 of the subdivision of Section 206 and other land WHICH said Allotments are bounded as appears in the plan deposited in the Lands Titles Registration Office No. 6296 and SECONDLY the ALLOTMENTS 32.35.39.40 and 41 and PORTION OF ALLOTMENTS 34 and 42 of the subdivision of portion of Section 2196 and other land WHICH said Allotments secondly above described are bounded as appears in the plan deposited in the Lands Titles Registration Office No.6297 WHICH said portion of Allotments firstly and secondly above described are more particularly delineated and bounded as appears in the plan in the margin hereof and therein colored green TOGETHER with the right of way and easement more particularly described and set forth in the abovementioned Memorandum of Transfer for the purpose of laying down and maintaining pipes in and over that piece of land as delineated in the said plan and therein colored blue and marked Easement

Which said Sections are delineated in the public map of the said Hundred deposited in the Land Office at Adelaide.

In witness whereof I have hereunto signed my name and affixed my seal this

day of Tebruary. 1969

Signed the 1969 , in the presence of

LTO

day of February.

Registrar-General.

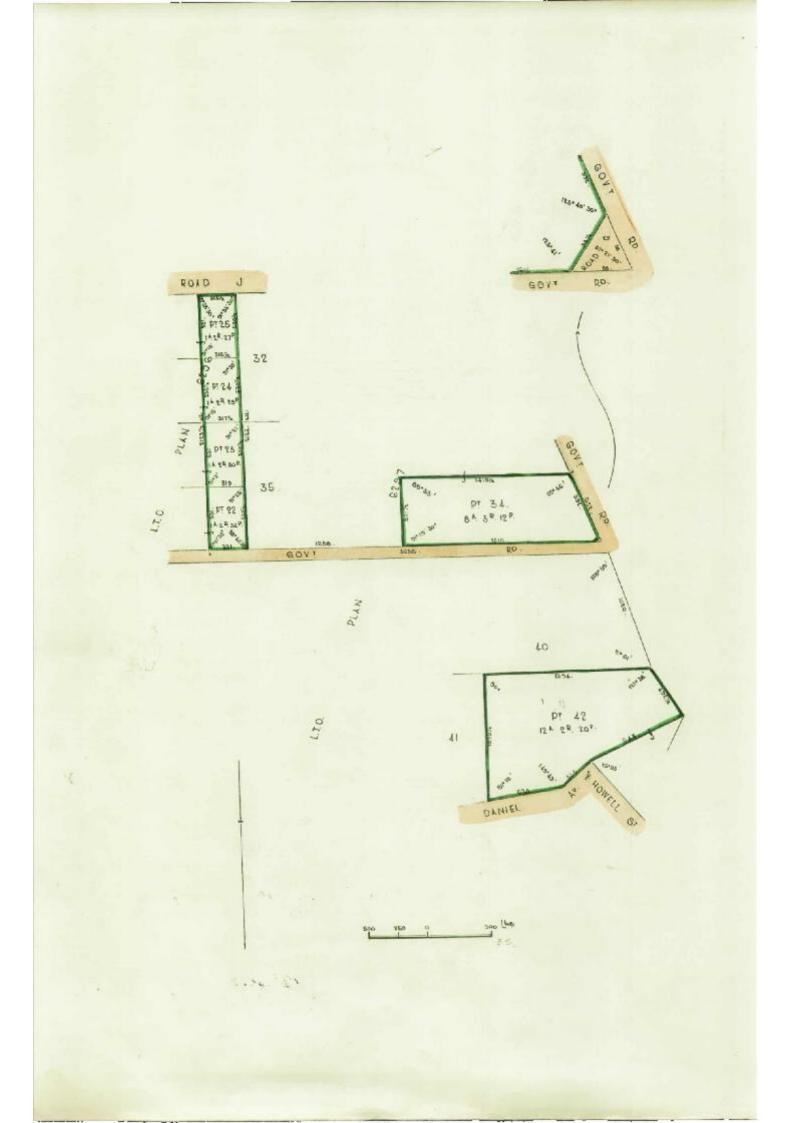


21

PLAN 629 DANIEL of portion of the within land Mortgage No.2834430, to Ivy Melva McCauley AS TO THE SUM OF \$16000.00 and to Ivy Melva McCauley Cicily May Skipworth and Nancy Moore Pearce AS TO THE SUM OF \$16000.00 Froduced 30.6.1967 at 3.25 p.m. AN! BUTS 39:00 34 LT.O PLAN Reg.Genl. 63 11 2269800 MORTGAGE No. 2969800 TO Juy Melver Mc banley thipworth and Nancy 4. bauley. the find of \$16,000.00 Rightof Home Pearce alto the 33 35 foliced 24.12.1968 at 11.10 mm. 9 bolman pito Dep Reg Sen GIBD 52969200 D2224450 -75*48 ESPLANADE DISCHARGE OF MORTGAGE Nos 3534430 BY ENDORSEMENT THERE OF BRODUCED 2 16/1972 AT 3 M DEP. REG. GEN. 30 0 60 JFT.

1 340000 May 6 TRANSFER No. 3480595 Richard Sydney Hanky of Jackson Avenue Statallyn 5255 Accounter t and Patricia Jean Harly is its OF THE WITHEN CANDY PRODUCED 5.3-1933 AJ 11-55an DEP. REG. GEN MORTGAGE No. 3480596 TO THE COMMERCIAL BANK OF AUSTRALIA LIMITED PHODUCED 3 . >. 1973 AT 11-250 A.J. Sharman for DEP. REG. GEN. P/23562826 73562827 M3562828 M 3 56 2 8 28 to withdrawn like stutht. 3625/1974. Juithughes. Dep Ry gan. p. Sat 42 Egether with a Right of Way THE WITHIN HAND IS DISCHARGED FROM MORTGAGE No. 3480 596 VIDE 3662826 PRODUCED 8-1 1974 AT 11000 DEP. REG. GEN. TRANSFER No. 3562827 to Dorothy Eileen Selving OF THE WITHIN PE Set 42 way and Easement PRODUCED 8. 1. 1974 AT Han CANCELLED AS REGARDS ABOVE LAND AND NEW CT. ISSUED Jattughes. DEP. REG. GEN AND A NEW & BALANCE CERTIFICATEOF TITLE ISSUED VIDE VOLAO21 FOL 451 to 455 museup frithighes. DEP. REG. GEN. SHEET No. 2 ATTACHED





ORIGINAL

South Australia

Register Book, Volume 4021 Folio 451

CERTIFICATE OF TITLE



New Certificate for portion of the Land in Vol.3608 Folio 134

RICHARD SYDNEY HENLEY of Jackson Avenue Strathalbyn 5255 Accountant and PATRICIA JOAN HENTEY his wife are the proprietors of an estate in fee simple AS TENANTS IN COMMON subject nevertheless to such encumbrances liens and interests as are notified by memorial underwritten or endorsed hereon in PORTION OF ALLOTMENTS 22,23,24 and 25 of Section 206 and other land HUNDRED OF GOOLWA (L.T.R.O. Plan deposited No.6296) and delineated by bold black lines on the plan hereon and ALLOTMENTS 32 and 35 of portion of Section 2196 and other land in the solid Hundred (L.T.R.O. Plan deposited No.6297) TOGETHER with the easement more particularly set forth in Transfer 2969799 in and over the land marked Easement as delineated hereon

In witness where of I have signed my name and affixed my seal this $3^{1\mathrm{S}^4}$ day of July

)

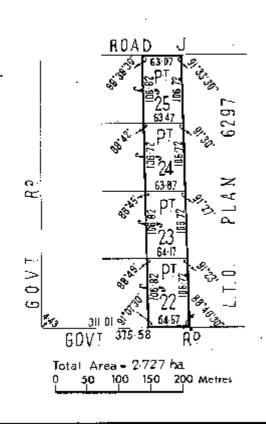
July

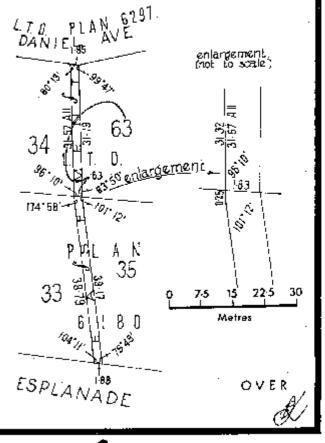
1974

31st day of Signed the 1974, in the presence of Ma

Br. Nai

F.P. 11345 APPROVED Deputy Registrar-General





VOL4021 FOL 451

MORTGAGE 3480596 to THE COMMERCIAL BANK OF AUSTRALIA LIMITED Produced 3.7.1973 at 11.25 a.m. (including other land)

h $\lambda \alpha$ Dep.Reg.Ganl. An 3480 546 (24 - 2-77)

DISCHARGE of Mortgage 3480596 by endorsement thereon 'Produced 24.2.1977 at 2.35 p.m...

<u>GA 4262 516</u>

TA 4-362517-

A substituted Certificate was issued on the 37 day of Could 1979 on proof to the satisfaction of the Registrar-General that the duplicate had been lost or destroyed (Application 4362516)



APPLICATION 4362517 ONE UNDIVIDED MDIETY in the within land is transmitted to PATRICIA JOAN HENLEY of C/- Independent Fuel Distributors Ashbourne Road Strathalbyn 5255 Widow as the Executrix named in the Will dated 10.2.1975 of Richard Sydnoy Henley who Died 30.7.1977 vide Probate dated 15.9.1977 Produced 10.4.1979 at 3.20 p.m.

MEMORANDLM DF APPOINTMENT 4547417 ONE UNDIVIDED FOURTY PART in the wilhin land is now vested in P.J. HENLEY NOMINEES PTY. LTD. of 63 Fullarton Road Kent Town 5067 pursuant to the Trustee Act 1936-1974 Produced 1.5.1980 at 11 a.m.



54 - C

- <u>5</u>2

MEMORAXOUM OF APPOINTMENT 4547418 ONE UNDIVIDED FOURTH PART in the within land is now vested in P.J. HENLEY NOMINEES PTY. LTD. of 63 Fullarton Road Kent Town 5067 pursuant to the Trustee Act 1936-1974 Produced 1.5.1980 at 11 a.m.

RT5065968 (3PA234)

CANCELLED £, CERTIFICATE OF TITLE ANDINEW 5065968 FILED PLAN NO. 12987 ISSUED VIDE ইউইউপিবর্ত VOL.4212 FOL 280 395 - 397 -

F.P. 11345

ORIGINAL CERTIFICATE OF TITLE

South Australia

Register Book, Volume 4212 Folio 396



New Certificate for portion of the Land in Vol.4021 Folio 451

P.J. HENLEY NOMINEES PROPRIETARY LIMITED of 63 Fullarton Road Kent Town 5067 AS REGARDS ONE UNDIVIDED MOIETY PURSUANT TO THE TRUSTEE ACT 1936 as amended and PATRICLA JOAN HENLEY of care of Independent Fuel Distributors Ashbourne Road Strathalbyn 5255 Widow AS REGARDS THE OTHER UNDIVIDED MOIETY are the proprietors of an estate in fee simple subject nevertheless to such encumbrances liens and interests as are notified by memorial underwritten or endorsed hereon in <u>ALLOTMENT 101</u> of portion of Section 2197 <u>HUNDRED OF GOOLWA</u> in the area named <u>NORTH GOOLWA</u> (L.T.R.O. DEPOSITED PLAN No.12234) and delineated on the plan hereon by bold black lines <u>TOGETHER</u> with the easement more particularly set forth in Transfer 2969799 in and over the land marked A hereon In witness whereof I have signed my name and affixed my seal this **2**Ad day of Suptember 1983

Signed the and day of September 1983, in the presence of Maauru

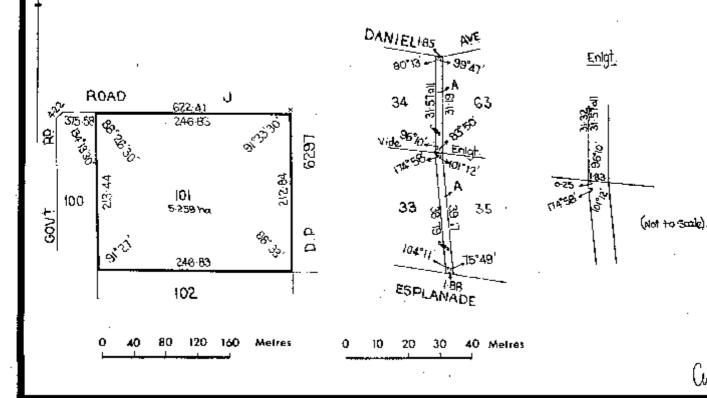
F.P. 11345.

APPROVED

A.J. Sharman

Deputy Registrar-General





T.5123554 TS149061

TRANSFER 5123554 to DOMENICO COVINO of an Easement over PORTION of the within land Produced 20.10.1983 at 11.50 a.m.

CANCELLED as regards above land and new Grant issued Vol. 4220 Fol. 79

CANCELLED

AND BOLGARE CERTIFICATE OF TITLE ISSUED VIDES123554 VOL. 4220 FOL. 55

.

·

· .

. .

South Australia

Register Book, Volume 4212 Folio 397



New Certificate for the balance of the Land in Vol.4021 Folio 451

P.J. HENLEY NOMINEES PROPRIETARY LIMITED of 63 Fullarton Road Kent Town 5067 AS REGARDS ONE UNDIVIDED MOIETY PURSUANT TO THE TRUSTEE ACT 1936 as amended and PATRICIA JOAN HENLEY of care of Independent Fuel Distributors Ashbourne Road Strathalbyn 5255 Widow AS REGARDS THE OTHER UNDIVIDED MOIETY are the proprietors of an estate in fee simple subject nevertheless to such encumbrances liens and interests as are notified by memorial underwritten or endorsed hereon in ALLOTMENT 102 of portion of Section 2197 HUNDRED OF GOOLWA in the area named NORTH GOOLWA (L.T.R.O.-DEPOSITED PLAN No.12234) and delineated on the plan hereon by bold black lines <u>TOGETHER</u> with the easement more particularly set forth in Transfer 2969799 in and over the land marked A hereon In witness whercof I have signed my name and affixed my seal this *Cond* day of *Ballandw* 1983

Signed the 2nd day of Bustenley 1983. In the presence of Maurice

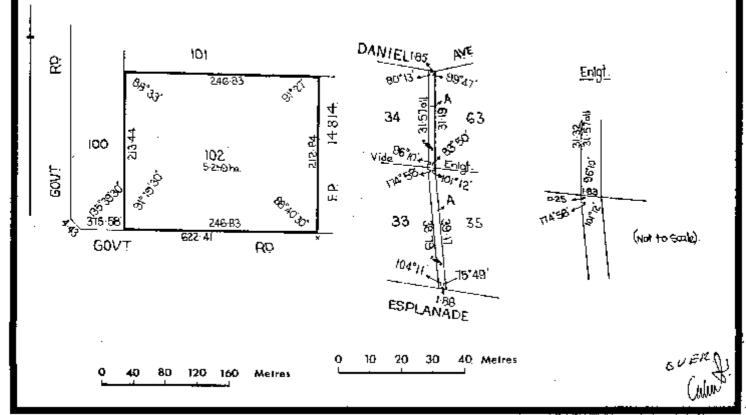
ORIGINAL

CERTIFICATE OF TITLE

F.P. U345 APPROVED

A.J. Sharman Deputy Registrar-General





7 3123554 T5149060

 $_{\scriptscriptstyle F}$ VOL 4212 FOL 397

TRANSFER 5123554 to DOMENICO COVINO of an Easement over PORTION of the within land Produced 20.10.1983 at 11.50 a.m. C^{ien} Co



CANCELLED as regards above land and new C.T. Fol. 79 issued Vol. 4220



a 🖸

CANCELLED

AND Bulance ISSUED VIDES12358 4 VOL. 4220

ł

CERTIFICATE OF TITLE. FOL. 56



ORIGINAL CERTIFICATE OF TITLE

South Australia

Register Book, Volume 4220 Folio 85



New Certificate for the balance of the Land in Vol.4212 Folio 396

<u>P.J. HEMLEY NOMINEES PROPRIETARY LIMITED</u> of 63 Fullarton Road Kent Town 5067 <u>AS REGARDS ONE</u> <u>UNDIVIDED MOLETY</u> <u>PURSUANT TO THE TRUSTEE ACT 1936</u> as amended and <u>PATRICIA JOAN HENLEY</u> of care of Independent Fuel Distributors Ashbourne Road Strathalbyn 5255 Widow <u>AS REGARDS THE OTHER</u> <u>UKDIVIDED MOLETY</u> are the proprietors of an estate in fee simple subject nevertheless to such encumbrances liens and interests as are notified by memorial underwritten or endorsed hereon in <u>ALLOTMENT 101</u> of portion of Section 2197 <u>HUNDRED OF GOOLWA</u> in the area named <u>NORTH GOOLWA</u> (L.T.R.O. DEPOSITED PLAN No.12234) and delineated on the plan hereon by bold black lines <u>SUBJECT</u> to the easement more particularly set forth in Transfer 5123554 in and over that portion marked A hereon <u>TOGETHER</u> with the easement more particularly set forth in Transfer 2969799 in and over the land marked B hereon

In witness whereof I have signed my name and affixed my seal this 5^{-1} day of m and 1984

Signed the - ST day of merein 1984, in the presence of concern A.J. Sharma F.P. 11345 ENLGT APPROVED (Not to Scole) Deputy Registrar-General 159° ia 242.83DANIEL ANENI 246 83 ROAD 185 622-41 p²³ $\langle \rangle$ ی. رو 3³³ 375.58 246 83 Ę¥ م 34 ^{ଜୁ} ଶେ Б đ છે. ŵ B 8 D.P. ŵ കിൽ 101 5-259 ha 100 в F 200 6291 or the 33 R lő 35 Vide 242.83 <u>en et</u> ୍ 246.83 Q., 102 1-86 ESPLANADE 80 40 120 160 Metres 10 20 30 40 Metres OVER pP.

and and the

VOL4220_FOL 85

7-5|4906|

TRANSFER 5149061 to ESMOND GERALD KRUSE of 81 Narinna Avenue Cumberland Park 5041 Contractor and WILLIAM JOHN EDWARDS of 20 Stuart Road South 21ympton 5038 Public Servant of the within land AS.TEWANTS IN COMMON & Produced. 8.12.1983 at Noon

R75224073-(2013542)--

7-5338312-

THE WHOLE OF THE WITHIN LAND IS NOW COMPRISED IN DEPOSITED PLAN 1359 VIDE APPLICATION R.T. 5224073

TRANSFER 5338212 to DONALD GEORGE BYRNES and BEVERLEY GRACE BYRNES OF ONE UNDIVIDED MOIETY in PORTION of the within land Together with the within Easement. Produced 20.11.1984 at 45 cm

CANCELLED as regards above land and new C.T. issued Vol.4238 Fol.808



CANER AND

CANCELLED

AND Q NEW AND BALANCE CERTIFICATE OF TITLE ISSUED VIDE 8338212 DEPOSITED PLAN No.13842 VOL4238 FOL808 to 807 incl



ORIGINAL CERTIFICATE OF TITLE

South Australia

Register Book, Volume 4220 Folio 86



New Certificate for the balance of the Land in Vol.4212 Folio 397

P.J. <u>HENLEY NOMINEES PROPRIETARY LIMITED</u> of 63 Fullarton Road Kent Town 5067 <u>AS REGARDS ONE</u> <u>UNDIVIDED MOJETY</u> <u>PURSUANT TO THE TRUSTEE ACT 1936</u> as amended and <u>PATRICIA JOAN HENLEY</u> of care of Independent Fuel Distributors Ashbourne Road Strathalbyn 5255 Widow <u>AS REGARDS THE OTHER</u> <u>UNDIVIDED MOJETY</u> are the proprietors of an estate in fee simple subject nevertheless to such encumbrances liens and interests as are notified by memorial underwritten or endorsed hereon in <u>ALLOTMENT 102</u> of portion of Section 2197 <u>HUNDRED OF GOOLWA</u> in the area named <u>NORTH GOOLWA</u> (L.T.R.O. DEPOSITED PLAN No.12234) and delineated on the plan hereon by bold black lines <u>SUBJECT</u> to the easement more particularly set forth in Transfer 5123554 in and over that portion marked A hereon <u>TOGETHER</u> with the easement more particularly set forth in Transfer 2969799 in and over the land marked B hereon

In witness whereof I have signed my name and affixed my seal this \mathfrak{S}^{n} day of \mathfrak{max} 1984 Signed the \mathfrak{S}^{n} day of \mathfrak{max})

1984, in the presence of Sec.

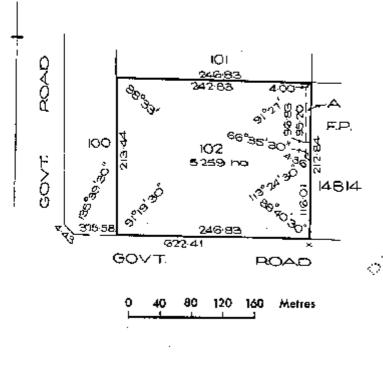
F.P. 11345

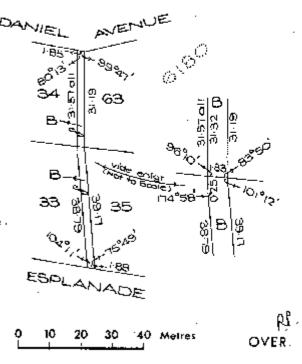
APPROVED

A.J. Sharma

Deputy Registrar-General







T-5|49060

VOL4220_FOL 86

TRANSFER 5149060 to DONALD GEORGE BYRNES Pastoral Inspector and SEVERLEY GRACE BYRNES Teacher both of Balhannah Road Littlehampton 5250 of the within Land Produced 8.12.1984 at Noon

SP-EROL STRAILS

R75124073 (3P13542)

75338212-

THE WHOLE OF THE WITHIN LAND IS NOW COMPRISED IN DEPOSITED PLAN_13542 VIDE APPLICATION R.T. 5224073



TRANSFER 5338213 to ESMOND GERALD KRUSE and WILLIAM JOHN EDWARDS OF ONE UNDIVIDED MOIETY in PORTION of the within land TogetherUwith the within Easement AS TENANTS IN COMMON Produced 20.11.1984 at 2.45 p.m.



CANCELLED as regards above land and new C.T. issued Vol. 42.38 Fol. 805.

CANCELLED

AND 2 NEW AND BALANCE CERTIFICATE OF TITLE ISSUED VIDE \$338213 DEPOSITED PLAN No. 13842 VOL4238 FOL808,808 and 20

ares of

South Australia

Register Book, Volume 4238 Folio 809



New Certificate for the balance of the Land in Vol.4220 Folio 86

<u>DONALD_GEORGE_BYRNES</u> Pastoral Inspector and <u>BEVERLEY_GRACE' BYRNES</u> Teacher both of Balhannah Road Littlehampton 525D are the proprietors of an estate in fee simple subject nevertheless to such encumbrances liens and interests as are notified by memorial underwritten or endorsed hereon in <u>ALLOTMENT 107</u> of portion of Section 2197 <u>HUNDRED OF GOOLWA</u> in the area named <u>NORTH GOOLWA</u> (L.T.R.O. DEPOSITED PLAN No.13542) <u>SUBJECT</u> to the easement more particularly set forth in Transfer 5123554 in and over that portion marked C on the said Deposited Plan <u>TOGETHER</u> with the easement more particularly set forth in Transfer 2969799 in and over the land marked A on the said Deposited Plan

In witness whereof I have signed my name and affixed my seal this 30^{th} day of January 1985 Signed the 30^{th} day of January }

1985, in the presence of Nylporan

ORIGINAL

CERTIFICATE OF TITLE

F.P. (1345) APPROVED

Deputy Registrar-General



CANCELLED

CONVERTED TO A COMPUTERISED TITLE

-M-60646453 MORTGAGE 6064642 to ESANDA LIMITED Produced 9.8.1985 at 11:45 (Including Other Land)




P.A.6284389 The within land is discharged from Mortgage 6064542 vide 7009641 Produced 8.11.1990 at 11:05



MORTGAGE 7145361 to AUSTRALIA & NEW ZEALAND BANKING GROUP LTD. Produced 29.7.1991 at 10:00







Historical Search 05/01/2024 03:14PM LS051336_EP 20240105004753

Certificate of Title

| Title Reference: | CT 5062/315 |
|-------------------------------|-----------------|
| Status: | CURRENT |
| Parent Title(s): | CT 4238/809 |
| Dealing(s) Creating Title: | CONVERTED TITLE |
| Title Issued: | 10/02/1992 |
| Edition: | 5 |

Dealings

| Lodgement Date | Completion Date | Dealing Number | Dealing Type | Dealing Status | Details |
|-------------------|--------------------|-------------------|---------------------------------|-------------------|--|
| 28/04/2022 | 05/05/2022 | 13774022 | MORTGAGE | REGISTERE D | AUSTRALIA & NEW ZEALAND BANKING GROUP LTD. (ACN: 005 357 522) |
| 28/04/2022 | 05/05/2022 | 13774021 | TRANSFER | REGISTERE D | GOOLWA TOURIST RESORT PTY. LTD. (ACN: 141 262 740) |
| 28/04/2022 | 05/05/2022 | 13774020 | WITHDRAWAL OF CAVEAT | REGISTERE D | 13656991 |
| 28/04/2022 | 05/05/2022 | 13774019 | DISCHARGE OF MORTGAGE | REGISTERE D | 12371418 |
| 15/11/2021 | 18/11/2021 | 13656991 | CAVEAT | REGISTERE D | DAVID JOHN HUTCHINS |
| 29/07/2015 | 24/08/2015 | 12371418 | MORTGAGE | REGISTERE D | AUSTRALIA & NEW ZEALAND BANKING GROUP LTD. (ACN: 005 357 522) |
| 29/07/2015 | 24/08/2015 | 12371417 | TRANSFER | REGISTERE D | THEODOROS THEODOROU KALOGEROPOULOS, CHRISTINA JENNIFER KALOGEROPOULOS |
| 29/07/2015 | 24/08/2015 | 12371416 | APPLICATION TO NOTE DEATH | REGISTERE D | ROBERT JAMES PARRAMORE (DECD), PAMELA GLENDA PARRAMORE |
| 29/07/2015 | 24/08/2015 | 12371415 | DISCHARGE OF MORTGAGE | REGISTERE D | 7211632 |
| 03/12/1991 | 13/02/1992 | 7211632 | MORTGAGE | REGISTERE D | NATIONAL AUSTRALIA BANK LTD. |
| 03/12/1991 | 13/02/1992 | 7211631 | TRANSFER | REGISTERE D | ROBERT JAMES PARRAMORE, PAMELA GLENDA PARRAMORE |
| 03/12/1991 | 13/02/1992 | 7211630 | DISCHARGE OF MORTGAGE | REGISTERE D | 7145361 |
| 29/07/1991 | 04/09/1991 | 7145361 | MORTGAGE | REGISTERE D | |

Land Services SA Copyright: www.landservices.com.au/copyright | Privacy: www.landservices.com.au/privacy | Terms of Use: www.landservices.com.au/sailis-terms-of-use



Register Search (CT 5062/315) 05/01/2024 03:14PM LS051336_EP 20240105004753



The Registrar-General certifies that this Title Register Search displays the records maintained in the Register Book and other notations at the time of searching.



Certificate of Title - Volume 5062 Folio 315

Parent Title(s) CT 4238/809

Creating Dealing(s) CONVERTED TITLE

Title Issued

Edition 5 Edition Issued

05/05/2022

Estate Type

FEE SIMPLE

Registered Proprietor

GOOLWA TOURIST RESORT PTY. LTD. (ACN: 141 262 740) OF 1 BANFIELD ROAD GOOLWA NORTH SA 5214

10/02/1992

Description of Land

ALLOTMENT 107 DEPOSITED PLAN 13542 IN THE AREA NAMED GOOLWA NORTH HUNDRED OF GOOLWA

Easements

SUBJECT TO EASEMENT(S) OVER THE LAND MARKED C (T 5123554)

TOGETHER WITH EASEMENT(S) OVER THE LAND MARKED A (T 2969799)

Schedule of Dealings

Dealing Number Description

13774022 MORTGAGE TO AUSTRALIA & NEW ZEALAND BANKING GROUP LTD. (ACN: 005 357 522)

Notations

| Dealings Affecting Title | NIL |
|---------------------------|-----|
| Priority Notices | NIL |
| Notations on Plan | NIL |
| Registrar-General's Notes | |
| APPROVED F11345 | |
| Administrative Interests | NIL |

South Australia

Register Book, Volume 4238 Folio 808

CERTIFICATE OF TITLE

ORIGINAL



New Certificate for portion of the Land in Vol.422D Folio 86

<u>DONALD GEORGE BYRNES</u> Pastoral Inspector and <u>BEVERLEY GRACE BYRNES</u> Teacher both of Balhannah Road Littlehampton 5250 are the proprietors of an estate in fee simple subject nevertheless to such encumbrances liens and interests as are notified by memorial underwritten or endorsed hereon in <u>ALLOTMENT 106</u> of portion of Section 2197 <u>HUNDRED OF GOOLNA</u> in the area named <u>NORTH GOOLWA</u> (L.T.R.O. DEPOSITED PLAN No.13542) <u>TOGETHER</u> with the easement more particularly set forth in Transfer 2969799 in and over the land marked A on the said Deposited Plan

In witness whereof I have signed my name and affixed my seal this 30^{45} day of January 1985 Signed the 30^{45} day of January)

1985, in the presence of Nyporan

Deputy Registrar-General





TC+2:945 4G+2:946 96+2:949 TRANSFER 6121945 to JOHN YOUNG DOWIE Market Manager and DEWISSE MARTA DOWIE Teacher both of 26 MacKinnon Parade North Adelaide 5006 of the within land Produced 2.12.1985 at 12:25



MORTGAGE 6121946 to AUSTRALIA AND NEW ZEALAND BANKING GROUP LIMITED Produced 2.12.1985 at 12:25



MORTGAGE 6121947 to WARWICK CO-OPERATIVE CREDIT UNION LIMITED Produced 2.12.1985 at 12:25



DISCHARGE of Mortgage 6121947 vide 6938407 Produced 27.6.1990 at 12:35 (Dup. C.T. not Prod.)

í,





VOL 4238_FOL 808

۰.,



Certificate of Title

| Title Reference: | CT 5692/583 |
|-------------------------------|-----------------|
| Status: | CURRENT |
| Parent Title(s): | CT 4238/808 |
| Dealing(s) Creating Title: | CONVERTED TITLE |
| Title Issued: | 16/09/1999 |
| Edition: | 3 |

Dealings

| Lodgement Date | Completion Date | Dealing Number | Dealing Type | Dealing Status | Details |
|-------------------|--------------------|-------------------|---------------------------------|-------------------|---|
| 15/03/2022 | 21/03/2022 | 13742292 | MORTGAGE | REGISTERE D | AUSTRALIA & NEW ZEALAND BANKING GROUP LTD. (ACN: 005 357 522) |
| 15/03/2022 | 21/03/2022 | 13742291 | TRANSFER | REGISTERE D | GOOLWA TOURIST RESORT PTY. LTD. (ACN: 141 262 740) |
| 16/10/2007 | 19/10/2007 | 10816087 | APPLICATION TO NOTE DEATH | REGISTERE D | JOHN YOUNG DOWIE (DECD), DENISSE MARTA DOWIE |
| 16/10/2007 | 19/10/2007 | 10816086 | DISCHARGE OF MORTGAGE | REGISTERE D | 6121946 |
| 02/12/1985 | 09/01/1986 | 6121946 | MORTGAGE | REGISTERE D | |



Register Search (CT 5692/583) 05/01/2024 04:03PM Is05 20240105005258

REAL PROPERTY ACT, 1989 Starly Arctivalia

The Registrar-General certifies that this Title Register Search displays the records maintained in the Register Book and other notations at the time of searching.



Certificate of Title - Volume 5692 Folio 583

Parent Title(s) CT 4238/808

Creating Dealing(s) CONVERTED TITLE

Title Issued

Edition 3

Edition Issued

21/03/2022

Estate Type

FEE SIMPLE

Registered Proprietor

GOOLWA TOURIST RESORT PTY. LTD. (ACN: 141 262 740) OF PO BOX 329 GOOLWA SA 5214

16/09/1999

Description of Land

ALLOTMENT 106 DEPOSITED PLAN 13542 IN THE AREA NAMED GOOLWA NORTH HUNDRED OF GOOLWA

Easements

TOGETHER WITH EASEMENT(S) OVER THE LAND MARKED A (T 2969799)

Schedule of Dealings

Dealing Number Description

13742292 MORTGAGE TO AUSTRALIA & NEW ZEALAND BANKING GROUP LTD. (ACN: 005 357 522)

Notations

| Dealings Affecting Title | NIL |
|---------------------------|----------|
| Priority Notices | NIL |
| Notations on Plan | NIL |
| Registrar-General's Notes | |
| AMENDMENT TO DIAGRAM VIDE | 12257758 |
| Administrative Interests | NIL |

South Australia

Register Book, Volume 4238 Folio

805



Pursuant to Transfers 5338212 Registered on Vol.4220 Folio 85 and 5338213 Registered on Vol.4220 Folio 86 and New Certificate for portion of the Land in Vol.4220 Folios 85 and 86

<u>ESMOND GERALD KRUSE</u> of 81 Narinna Avenue Cumberland Park 5041 Contractor and <u>WILLIAM JOHN</u> <u>EDWARDS</u> of 20 Stuart Road South Plympton 5038 Public Servant <u>EACH AS REGARDS ONE UNDIVIDED 4th</u> <u>PART</u> and <u>DONALD GEORGE_BYRNES</u> Pastoral Inspector and <u>BEVERLEY GRACE BYRNES</u> Teacher both of Balhannah Road Littlehampton 5250 <u>AS REGARDS THE REMAINING TWO UNDIVIDED 4th PARTS</u> are the proprietors of an estate in fee simple subject nevertheless to such encumbrances liens and interests as are notified by memorial underwritten or endorsed hereon in <u>ALLOTMENT 103</u> of portion of Section 2197 <u>HUNDRED OF GOOLWA</u> in the area named <u>NORTH GOOLWA</u> (L.T.R.O. DEPOSITED PLAN No.13542) <u>TOGETHER</u> with the easement more particularly set forth in Transfer 2969799 in and over the land marked A on the said Deposited Plan

In witness whereof I have signed my name and affixed my seal this $3 \odot^{4 h}$ day of January 1985

Signed the **30⁴⁴** day of January

1985, in the presence of Nygoram.

°F-\$375624--

TRANSFER 5375624 to FRANK BOUDEWYN EDWARD VANDERHARST and MAATJE MARIA CATHARINA VANDERHARST both of High Street Echunga 5153 Business Proprietors of the within land Produced 31.1.1985 at 2.40 p.m.



THERE

TRANSFER 6161836 to BENITO IASIELLO Milk Pasturizer and ANGELINA IASIELLO Nursė/s'Aid'both of 209 Beulah Road Beulah Park 5067 OF ONE UNDIVIDED MOIETY PELLEGRINO IASIELLO Labourer of 15 Osborne Avenue Beulah Park 5067 Labourgr and ELISA IASIELLO his wife OF ONE UNDIVIDED MOIETY in the within land Produced 6.3.1986 at 15:40





Deputy Registrar-General



VOL4238 FOL 805

utha -

the second second

ł

_ _ _

.

.

.



Historical Search 05/01/2024 03:17PM LS051336_EP 20240105004779


Certificate of Title

| Title Reference: | CT 5693/461 |
|-------------------------------|-----------------|
| Status: | CURRENT |
| Parent Title(s): | CT 4238/805 |
| Dealing(s) Creating Title: | CONVERTED TITLE |
| Title Issued: | 20/09/1999 |
| Edition: | 5 |

Dealings

| Lodgement Date | Completion Date | Dealing Number | Dealing Type | Dealing Status | Details |
|-------------------|--------------------|-------------------|---------------------------------|-------------------|---|
| 28/02/2022 | 07/03/2022 | 13732538 | MORTGAGE | REGISTERE D | AUSTRALIA & NEW ZEALAND BANKING GROUP LTD. (ACN: 005 357 522) |
| 28/02/2022 | 07/03/2022 | 13732537 | TRANSFER | REGISTERE D | GOOLWA TOURIST RESORT PTY. LTD. (ACN: 141 262 740) |
| 30/11/2018 | 17/12/2018 | 13029046 | TRANSFER | REGISTERE D | TERESA MARIA CAMERELLI, ALBERICO IASIELLO, LILIANA ANNA PANCIONE |
| 30/11/2018 | 17/12/2018 | 13029045 | TRANSMISSIO N APPLICATION | REGISTERE D | PELLEGRINO IASIELLO (DECD), TERESA MARIA CAMERELLI (EXEC), ALBERICO IASIELLO (EXEC), LILIANA ANNA PANCIONE (EXEC) |
| 23/11/2012 | 10/12/2012 | 11852928 | TRANSFER | REGISTERE D | PELLEGRINO IASIELLO, ELISA IASIELLO |

Land Services SA



| | orig. T 13029046 |
|------------|---|
| | |
| ، . |) TANAN KARANTINI DOTTU KANA MINI DOTTU DILAK KAN |
| | 09:00 30-Nov-2018 |
| | 2 of 2 |
| | |

| SERIES NO | PREFIX | |
|-----------|--------|---|
| 2 | Т | i |

| | | | AGENT CODE |
|------------|-------------------|------|------------|
| | | | |
| LODGED BY: | Treloar & Treloar | TREL | |
| - | | | • |

| CORRECTION TO: | Gaetano Anthony Alello | TREL |
|----------------|------------------------|------|
| | | |

SUPPORTING DOCUMENTATION LODGED WITH INSTRUMENT (COPIES ONLY)

| t | |
|---|--|
| 2 | |
| 3 | |
| 4 | |
| 5 | |

ISSUE NEW CERTIFICATE(S) OF TITLE AS FOLLOWS:

| 1. | | |
|----|-----------|---|
| | | |
| 2. | · | • |
| | | |
| З. | | |
| | | |
| 4. | | |
| | | |
| 5. | - <u></u> | |

| C |
|---|
| RevenueSA - Starrip Duly - ABN 19 040 349 865 C |
| Revolution RA Bundle No. 200300 |
| Ong/Copy ef/with copies |
| Consideration/Value/Security: \$ 0 . 00 |
| SA Proportion (if applicable): \$ |
| |
| |
| |
| Signature: 6 date Date: 217 17 19 |

LANDS TITLES REGISTRATION OFFICE

SOUTH AUSTRALIA

÷

TRANSFER

FORM APPROVED BY THE REGISTRAR-GENERAL

| PRIORITY NOTICE ID | × |
|--------------------|---|

BELOW THIS LINE FOR OFFICE & STAMP DUTY PURPOSES ONLY

-

| CORRECTION | P/ | ASSED |
|------------|----------------|--------|
| | | m |
| | | |
| REGISTERED | di the case of | |
| | 1.7 DE(| : 2018 |
| 1892 At- | | |
| 1 dillog | | |
| | AFGINERAR | |
| PR | | / |

PRIVACY COLLECTION STATEMENT: The information in this form is collected under statutory authority and is used for maintaining publicly searchable registers and indexes. It may also be used for authorised purposes in accordance with Government legislation and policy requirements.

LAND DESCRIPTION

Whole of the land comprised in Certificate of Title Register Book Volume 5693 Folio 461

ESTATE & INTEREST

In fee simple as to one undivided fourth part

TRANSFEROR (Full name and address)

TERESA MARIA CAMERELLI OF 27B RICHARDSON AVENUE TRANMERE SA 5073, ALBERICO IASIELLO OF 15 OSBORN AVENUE BEULAH PARK SA 5067 AND LILIANA ANNA PANCIONE OF 214 GORGE ROAD NEWTON SA 5074 as executors of the estate of PELLEGRINO IASIELLO deceased

CONSIDERATION (Words and figures)

Pursuant to the terms of the Will of Pellegrino lasiello deceased

TRANSFEREE (Full name, address and mode of holding)

The within named TERESA MARIA CAMERELLI OF 27B RICHARDSON AVENUE TRANMERE SA 5073, ALBERICO IASIELLO OF 15 OSBORN AVENUE BEULAH PARK SA 5067 AND LILIANA ANNA PANCIONE OF 214 GORGE ROAD NEWTON SA 5074 as tenants in common

THE TRANSFEROR ACKNOWLEDGING RECEIPT OF THE CONSIDERATION TRANSFERS TO THE TRANSFEREE THE ESTATE AND INTEREST SPECIFIED IN THE LAND DESCRIBED.

DATED 20/11/18

Transferee(s)

*The Prescribed Person has taken reasonable steps to verify the identity of the transferee.

*The Prescribed Person holds a properly completed Client Authorisation for the Conveyancing Transaction including this Registry Instrument or Document.

"The Prescribed Person has retained the evidence to support this Registry Instrument or Document.

*The Prescribed Person has taken reasonable steps to ensure that the Registry Instrument or Document is correct and compliant with relevant legislation and any Prescribed Requirement.

Signed By:

Gaetano Anthony Aiello Solicitor

for: Treloar & Treloar

on behalf of the Transferee ${\rm UV}_{\rm V}$

CERTIFICATION *Delete the inapplicable

Transferor(s)

*The Prescribed Person has taken reasonable steps to verify the identity of the transferor.

*The Prescribed Person holds a properly completed Client Authorisation for the Conveyancing Transaction including this Registry Instrument or Document.

*The Prescribed Person has retained the evidence to support this Registry Instrument or Document.

*The Prescribed Person has taken reasonable steps to ensure that this Registry Instrument or Document is correct and compliant with relevant legislation and any Prescribed Requirement.

Signed By:

Gaetano Anthony Aiello Solicitor

for: Treloar & Treloar

on behalf of the Transferor

in relation to:

LAND:Whole of the land comprised in Certificate of Title Register Book Volume 5693 Folio 461CONSIDERATION:Pursuant to the terms of the Will of Pellegrino Iasiello deceasedTRANSFEROR:TERESA MARIA CAMERELLI OF 27B RICHARDSON AVENUE TRANMERE SA 5073, ALBERICO
IASIELLO OF 15 OSBORN AVENUE BEULAH PARK SA 5067 AND LILIANA ANNA PANCIONE OF 214
GORGE ROAD NEWTON SA 5074 as executors of the estate of PELLEGRINO IASIELLO deceasedTRANSFEREE:The within named TERESA MARIA CAMERELLI OF 27B RICHARDSON AVENUE TRANMERE SA 5073,
ALBERICO IASIELLO OF 15 OSBORN AVENUE BEULAH PARK SA 5067 AND LILIANA ANNA PANCIONE
OF 214 GORGE ROAD NEWTON SA 5074 as tenants in common

T 13732537

Lodged: 28 February 2022 11:56:01 AM 1 OF 2

LANDS TITLES REGISTRATION OFFICE SOUTH AUSTRALIA

Registered: 07 March 2022 02:14:03 PM

Form **T**1 Version 40/3



TRANSFER

| | Stamp Duty Document ID: Duty Determination Date: | 202825929 22 FEBRUARY 2022 | ELN Lodgement Case ID 403866755 ELN Workspace ID: 7199506 |
|---------------------------------|---|----------------------------------|--|
| Responsible Subscriber: DENTONS | Consideration/Value: | \$775.000.00 | |
| AUSTRALIA (EL - PEXA) (E100326) | Stomp Duty: | \$36.455.00 | |
| Customer Reference: A14533 | Interest: | \$0.CU | |
| | Penalty Tax: | \$0.00 | |
| | Foreign Ownership Surcharge. | \$0.00 | |
| | LTO Gøde: | | |

PRIVACY COLLECTION STATEMENT: The information in this form is collected under statu ory authority and is used for the purpose of maintaining publicly searchable registers and indexes. It may also be used for other authorised purposes in accordance with Government legislation and policy requirements.

LAND DESCRIPTION

THE WHOLE OF THE LAND IN CT VOLUME 5693 FOLIO 461

ESTATE & INTEREST

FEE SIMPLE

TRANSFEROR (Full name and address)

BENITO IASIELLO OF 209 BEULAH RD BEULAH PARK SA 5087

ANGELINA IASIELLO OF 209 BEULAH RD BEULAH PARK SA 5067

TERESA MARIA CAMERELLI OF 27B RICHARDSON AV TRANMERE SA 5073

ALBERICO IASIELLO OF 15 OSBORN AV BEULAH PARK SA 5067

LILIANA ANNA PANCIONE OF 214 GORGE RD NEWTON SA 5074

ELISA JASIELLO OF 15 OSBORNE AV BEULAH PARK SA 5067

CONSIDERATION

SEVEN HUNDRED AND SEVENTY-FIVE THOUSAND DOLLARS (\$775,000.00) PAID BY THE TRANSFEREE AS TRUSTEE FOR GOOLWA TOURIST RESORT TRUST

TRANSFEREE (Full name, acdress and mode of holding)

GOOLWA TOURIST RESORT PTY LTD ACN 141262740 OF PO BOX 328 GOOLWA 5214 SA

THE TRANSFEROR ACKNOWLEDGING RECEIPT OF THE CONSIDERATION TRANSFERS TO THE TRANSFEREE THE ESTATE AND INTEREST SPECIFIED IN THE LAND DESCRIBED

DATED 28 FEBRUARY 2022

CERTIFICATION

Transferor

The Certifier has taken reasonable steps to verify the identity of the transferor or his, her or its administrator or attorney.

The Certifier holds a properly completed Client Authorisation for the Conveyancing Transaction including this Registry Instrument or Document.

The Certifier has retained the evidence supporting this Registry Instrument or Document.

The Certifier has taken reasonable steps to ensure that this Registry Instrument or Document is correct and compliant with relevant legislation and any Prescribed Requirement.

Costantino Melino

Practitioner Certifier

For: COSTANTINO MELINO

On behalf of: BENITO IASIELLO, ANGELINA IASIELLO, TERESA MARIA CAMERELLI, ALBERICO IASIELLO, LILIANA ANNA PANCIONE, ELISA IASIELLO

Transferee

The Certifier has taken reasonable steps to verify the identity of the transferee or his, her or its administrator or attorney.

The Certifier holds a properly completed Client Authorisation for the Conveyancing Transaction including this Registry Instrument or Document.

The Certifier has retained the evidence supporting this Registry Instrument or Document.

The Certifier has taken reasonable steps to ensure that this Registry Instrument or Document is correct and compliant with relevant legislation and any Prescribed Requirement.

Stephen Punke Practitioner Certifier For: ADELAIDE CONVEYANCING On behalf of: GOOLWA TOURIST RESORT PTY LTD

This is a representation of an instrument that was electronically lodged



Register Search (CT 5693/461) 05/01/2024 03:17PM LS051336_EP 20240105004779



The Registrar-General certifies that this Title Register Search displays the records maintained in the Register Book and other notations at the time of searching.



Certificate of Title - Volume 5693 Folio 461

Parent Title(s) CT 4238/805

Creating Dealing(s) CONVERTED TITLE

Title Issued

ERIED IIILE

Edition 5 Edition

Edition Issued

07/03/2022

Estate Type

FEE SIMPLE

Registered Proprietor

GOOLWA TOURIST RESORT PTY. LTD. (ACN: 141 262 740) OF PO BOX 329 GOOLWA SA 5214

20/09/1999

Description of Land

ALLOTMENT 103 DEPOSITED PLAN 13542 IN THE AREA NAMED GOOLWA NORTH HUNDRED OF GOOLWA

Easements

TOGETHER WITH EASEMENT(S) OVER THE LAND MARKED A (T 2969799)

Schedule of Dealings

Dealing Number Description

13732538 MORTGAGE TO AUSTRALIA & NEW ZEALAND BANKING GROUP LTD. (ACN: 005 357 522)

Notations

| Dealings Affecting Title | NIL |
|---------------------------|----------|
| Priority Notices | NIL |
| Notations on Plan | NIL |
| Registrar-General's Notes | |
| AMENDMENT TO DIAGRAM VIDE | 12257758 |
| Administrative Interests | NIL |

Toby Carter Consulting +61 414 297980 toby@tc-consulting.com.au ABN: 39894510195

